
ARCTIC RISK MANAGEMENT NETWORK



Barrow AK 8.4.2015

ARMNET TEAM:

HINA KILIONI, DISASTER COORDINATOR, AND FREDERICK BROWER, RISK MANAGER

(NORTH SLOPE BOROUGH RISK MANAGEMENT)

ANNE GARLAND, PHD

ANTHROPOLOGY/HISTORICAL ECOLOGY

KATHLEEN FISCHER PHD

OCEANOGRAPHY

(APPLIED RESEARCH IN ENVIRONMENTAL SCIENCES NONPROFIT, INC. <u>WWW.ARIESNONPROFIT.COM</u>)

LIANE BENOIT, M.P.A., F.R.C.G.S

SAR/EM POLICY RESEARCHER

(BENOIT & ASSOCIATES)

ARCTIC RISK MANAGEMENT NETWORK (ARMNET)



Barrow Sea Ice Cam 2015-08-27 00:05:00-0800

Barrow, AK 8.27.2015 (Sea Ice Webcam, http://seaice.alaska.edu/gi/observatories/barrow_webcam)

ARMNET GOALS

WHO: RISK MANAGEMENT PRACTITIONERS AND RESEARCHERS LINKED ACROSS THE ARCTIC REGIONS OF CANADA AND ALASKA

WHY: TO IMPROVE RISK, EMERGENCY AND DISASTER PREPAREDNESS AND MITIGATION THROUGH COMPARATIVE ANALYSIS AND APPLIED RESEARCH

COASTAL OBSERVERS OF BARROW

COMMUNITY BASED MONITORING





CURRENT PARTNERS: NORTH SLOPE BOROUGH (NSB) RISK MANAGEMENT, APPLIED RESEARCH IN ENVIRONMENTAL SCIENCES NONPROFIT, INC. (ARIES), CANADIAN RISK AND HAZARDS NETWORK (CRHNET), BENOIT & ASSOCIATES

CURRENT FUNDING SPONSORS: US EMBASSY (OTTAWA), ARIES, NSB RISK MANAGEMENT, CRHNET, BENOIT & ASSOCIATES









The Risk Management Office coordinates

- the NSB insurance retention levels and policy coverage.
- all claims management including general liability and workers compensation.
- implements assessment recommendations, employee safety training and quarterly property inspections.

Risk Management is also responsible for emergency management and disaster coordination within the NSB as required by municipal code 2.32.

http://www.north-slope.org/departments/administration-finance/risk-management



APPLIED RESEARCH IN ENVIRONMENTAL SCIENCES NONPROFIT, INC.


ANNE GARLAND AND KATHLEEN FISCHER RESEARCH ASSOCIATE S

MISSION

ARIES IS A NON-PROFIT RESEARCH ASSOCIATION PROMOTING COLLABORATIVE RESEARCH, PUBLIC EDUCATION, AND PUBLIC OUTREACH DESIGNED TO ENHANCE CORPORATE AND COMMUNITY BASED DECISION MAKING.

WWW.ARIESNONPROFIT.COM













Canadian Risk and Hazards Réseau canadien d'étude (Knowledge and Practice) Network

des risques et dangers (connaissances et pratiques)

CANADIAN RISK AND HAZARDS NETWORK

REDUCING RISK THROUGH PARTNERSHIPS

THE CRHNET IS A NOT-FOR-PROFIT ORGANIZATION ESTABLISHED IN 2003 TO PROMOTE AND STRENGTHEN DISASTER RISK REDUCTION AND EMERGENCY MANAGEMENT IN CANADA. THE NETWORK CREATES AN ENVIRONMENT FOR HAZARDS RESEARCH, EDUCATION AND EMERGENCY MANAGEMENT PRACTITIONER COMMUNITIES TO EFFECTIVELY SHARE KNOWLEDGE AND INNOVATIVE APPROACHES THAT REDUCE DISASTER VULNERABILITY.

WORKING TOGETHER FOR A SAFER TOMORROW

PROGRAM:

APPLIED RESEARCH IN ENVIRONMENTAL SCIENCES NONPROFIT, INC. (ARIES)

SPONSOR:

DHS NATIONAL CENTER OF RISK AND ECONOMIC ANALYSIS OF TERRORISM EVENTS (CREATE) CENTER OF EXCELLENCE FOR SCIENCE AND TECHNOLOGY

DHS RESEARCH ASSOCIATES: ANNE GARLAND AND LLOYD MITCHELL, CO-PIS















CREATE is an interdisciplinary national research center based at the University of Southern California http://create.usc.edu/

CREATE MISSION

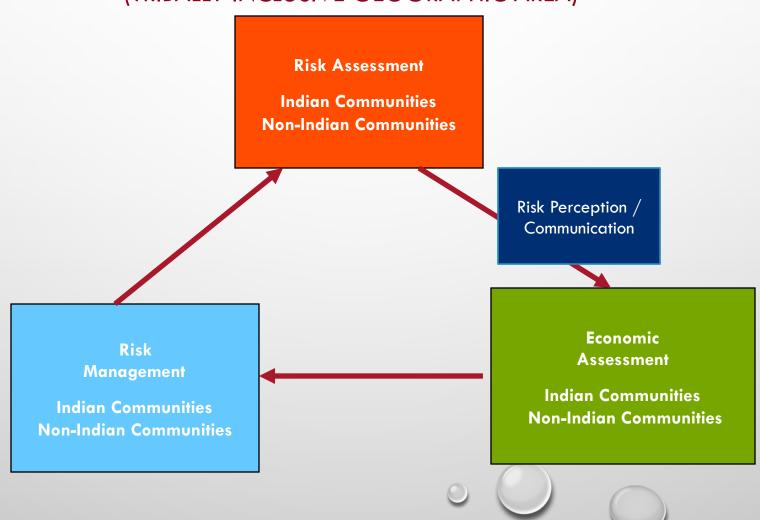
To improve our Nation's security through research and development of advanced models and tools to evaluate the risks, costs and consequences of terrorism and natural and manmade hazards to guide economically viable investments in homeland security. (Strategic Plan 2012-2016)



"WORKING TOGETHER FOR A SAFER TOMORROW"

RESEARCH FRAMEWORK

(TRIBALLY INCLUSIVE GEOGRAPHIC AREA)





DHS NATIONAL CENTER OF RISK AND ECONOMIC ANALYSIS OF TERRORISM EVENTS (CREATE)

ACTIVITIES

- OUTREACH EDUCATION
- INTEGRATED DISCIPLINES
- UNITIZED RESEARCH (TEAM)
- RESEARCH AND FIELD PROJECTS
- PRACTITIONER MODELS, TOOLS AND PRODUCTS
- RESEARCH TRANSITIONS
- NATIONAL CONFERENCE PRESENTATIONS AND PUBLICATIONS

HTTP://CREATE.USC.EDU/



- TIGA RELATED (TRIBALLY INCLUSIVE GEOGRAPHIC AREAS)
- MINORITY RELATED

 (AFRICAN AMERICAN,
 AMERICAN INDIANS,
 HISPANICS, LATINOS,

 CHICANOS)





CUMULATIVE REGIONAL INTEGRATED OPERABILITY SCORE (CRIOS) FOR TRIBAL INCLUSIVE GEOGRAPHIC AREAS (TIGA)

ACHIEVING REGIONAL, LOCAL, AND TRIBAL INTEGRATION TO REDUCE RISKS AND THE ECONOMIC IMPACTS OF DISASTER AND TERROR EVENTS



CRIOS Workshop, Cattaraugus Seneca Reservation, Gowanda, NY, 2009

THE PROJECT ALIGNS WITH DHS SECRETARY NAPOLITANO FIRST ACTION DIRECTIVES OF JANUARY, 2009, RELATIVE TO STATE, LOCAL, AND TRIBAL INTEGRATION.

HTTP://WWW.DHS.GOV/NEWS/2009/01/28/SECRETARY-NAPOLITANO-ISSUES-FIRST-DIRECTIVES-PROTECTION

CUMULATIVE REGIONAL INTEGRATED OPERABILITY SCORE (CRIOS) FOR TRIBAL INCLUSIVE GEOGRAPHIC AREAS (TIGA)

- COLLABORATIVELY DESIGNED (2008) AND IMPLEMENTED BY A STUDENT PARTICIPANT
 TEAM OF APPLIED RESEARCH IN ENVIRONMENTAL SCIENCES NONPROFIT, INC. (ARIES),
 IN THE DEPARTMENT OF HOMELAND SECURITY (DHS CREATE) PROGRAM TITLED
 WORKING TOGETHER FOR A SAFER TOMORROW (WTST),
- APPLIES A THREE-STEP MODEL FOR MULTI-JURISDICTIONALLY DIVERSE REGIONS
 (TRIBALLY INCLUSIVE GEOGRAPHIC AREA OR TIGA) TO INTEGRATE EMERGENCY
 RESOURCES, SERVICES, AND CAPABILITIES
- WITH THE MANAGEMENT GOAL OF OPERATING COOPERATIVELY AS RESILIENT COMMUNITIES IN THE EVENT OF NATURAL DISASTERS OR FROM TERRORISM.



- •Collaboration with the North Slope Risk Management and Local Emergency Planning Committee for risk assessment workshops IPY2007-2008
- •Historical Ecology for Risk
 Management: Youth Sustainability
 (HERMYS) 2012
 Facebook Journal @arieshermys
- Coastal Erosion Mitigation Study of Critical Infrastructure
 - •Sea level rise
 - •Storm Surge
 - Permafrost Calving
 - •RM Priority Risk for mitigation













PROPOSED ARMNET ABSTRACT AND MODEL

THE ARCTIC RISK MANAGEMENT NETWORK (ARMNET)
WAS CONCEIVED AS A TRANS-DISCIPLINARY HUB

- TO ENCOURAGE AND FACILITATE GREATER
 COOPERATION, COMMUNICATION AND EXCHANGE
 AMONG AMERICAN AND CANADIAN ACADEMICS
 AND PRACTITIONERS ACTIVELY ENGAGED IN THE
 RESEARCH, MANAGEMENT AND MITIGATION OF
 RISKS, EMERGENCIES AND DISASTERS IN THE ARCTIC
 REGIONS.
- TO ASSIST REGIONAL DECISION-MAKERS THROUGH THE SHARING OF APPLIED RESEARCH AND BEST PRACTICES
- TO SUPPORT GREATER INTER-OPERABILITY AND BILATERAL COLLABORATION
- TO FACILITATE NETWORKING, JOINT EXERCISES, WORKSHOPS, TELECONFERENCES, RADIO PROGRAMS, AND VIRTUAL COMMUNICATIONS (EG. WEBINARS).



CLEARINGHOUSE FOR RISK REDUCTION PARTNERSHIPS

MOST IMPORTANTLY, ARMNET IS A CLEARINGHOUSE FOR ALL INFORMATION RELATED TO THE MANAGEMENT OF THE FREQUENT HAZARDS OF ARCTIC CLIMATE AND GEOGRAPHY IN NORTH AMERICA,

- EMERGING CHALLENGES ARISING FROM CLIMATE CHANGE,
- INCREASED MARITIME POLAR TRAFFIC,
- EXPANDING ECONOMIC DEVELOPMENT IN THE REGION.


PHOTO CREDITS: NORTH SLOPE BOROUGH PHOTOS OF KAKTOVIK
BLIZZARD 2005, A. GARLAND 8.4.2015 BARROW AK SURGE,
ANDARCTICSPILLHTTPWWW.DISTANCE-EDUCATION.ORGARTICLESTHEBP-OIL-SPILL--NOT-THE-COMPANY-S-FIRST-ENVIRONMENTALDISASTER-264.HTML



Image Credit: Thomas Hallermann, Marine Photobank







Most of the Arctic, like most of the world, is commonly owned. With ownership comes the obligation to manage our resources for the benefit of the total.

To do that, we must understand the reality, the richness, and the responsibility of the North.

Governor Walter J. Hickel, Founder Institute of the North http://www.institutenorth.org/about/





PROPOSED ARMNET PLANS WE NEED YOUR HELP AND INPUT!

OVERVIEW AND FEEDBACK

WHO:

ARCTIC EM, RM, AND SAR PRACTITIONERS

ARCTIC RESEARCHERS (DISASTER RISK REDUCTION)

HOW:

ARMNET PARTNERSHIPS AMONG PRACTITIONERS AND DISASTER RESEARCHERS

(PHOTO: UAA COASTAL ENGINEER AND NSB DISASTER COORDINATORS IMPACT ASSESSMENT AND CONSULT OF ERODED RESERVOIR AT PRUDHOE BAY)

WHAT:

ARMNET INFRASTRUCTURE

WHERE AND WHEN:

ARMNET LOGISTICS



ARMNET INFRASTRUCTURE

WHAT:

- EXISTING RESEARCH CONTENT
- GAPS IN RESEARCH THAT NEED TO BE FILLED

HOW:

- ACCOMPLISH RESEARCH
- APPLY RESEARCH WITH COMMUNITIES
- EMO AND SAR INVOLVED TO PROVIDE GUIDANCE AND PERMISSIONS
- RESEARCHERS SEEK TRAINING IN RISK AND DISASTER
 MANAGEMENT ABOUT EMO/SAR OPERATIONS
 - EMERGENCY MANAGEMENT INSTITUTE INDEPENDENT STUDY ON LINE CERTIFICATES HTTP://WWW.TRAINING.FEMA.GOV/ IS/CRSLIST.ASPX
 - HIGHER EDUCATION EMHS CONFERENCE OR CURRICULA (EMI)
 HTTP://TRAINING.FEMA.GOV/HIEDU/

WHO:

- EMO AND SAR LIMITED TIME DOING THE RESEARCH
- PARTNER WITH DISASTER RESEARCHERS TO PLAN, DEVELOP RESEARCH FOCI




CURRENT CONTEXT

ARE THE RESEARCH NEEDS OF YOUR ORGANIZATION
REGARDING ARCTIC SAR/EM CURRENTLY BEING MET
BY THE CANADIAN ACADEMIC/RESEARCH
COMMUNITY IN YOUR RELEVANT REGIONS OF
STUDY?

NO __ SOMEWHAT __ ADEQUATELY __ COMPLETELY ___

COMMENTS:



CONTEXT

AS AN ARCTIC RESEARCHER, WHERE DO
YOU CURRENTLY ACCESS RELEVANT
RESEARCH/NEW INFORMATION ON ARCTIC
SAR/EM/RM



ACADEMIC JOURNALS/PERIODICALS
NORTHERN ROUNDTABLE MEETINGS
BOOKS

TABLETOP EXERCISES

TRAINING EXERCISES

SAR/EM WEBSITES

ARCTIC CONFERENCES

EG. ARCTICNET

CONSULTANTS

NATIONAL SAR/EM CONFERENCES

OTHER _____

COMMENTS:



CONTEXT

WHAT ARE THE BIGGEST OBSTACLES TO RESEARCH ON ARCTIC SAR/EM/RM



	LACK OF EMO TIME TO PARTNER	
_	LACK OF FUNDING/RESOURCES	
_	LACK OF RESEARCHERS/EXPERTS EDUCATED IN ARCTIC SAR/EM	
_	NO COORDINATING RESEARCH BODY	
_	LACK OF COMMUNITY RESOURCES/INTEREST	
OTHER:		
COMMENTS:		



CONTEXT

RATE THE RESEARCH TOPICS RELATED TO
ARCTIC RISKS AND HAZARDS THAT ARE OF
GREATEST INTEREST/CONCERN TO YOUR
RELEVANT REGION(S) OF STUDY?



(SCALE OF 0-3)

0 = NO INTEREST 1 = SOME INTEREST 2 = STRONG INTEREST 3 = CRITICAL INTEREST

FLOODING

CATASTROPHIC

POWER FAILURE

FOREST/TUNDRA FIRE

STORM SURGE

COASTAL EROSION

PLANE CRASH

OIL SPILL

CHEMICAL SPILL

SHIP SINKING

TERRORISM

INFRASTRUCTURE FAILURE

EXTREME WEATHER

VANDALISM


RESUPPLY FAILURE/CUT OFF

EPIDEMIC

SAR INCIDENT

OTHER _

COMMENTS:



ARMNET INFRASTRUCTURE: WHAT AND HOW

COULD AN ARCTIC RISK MANAGEMENT
NETWORK (ARMNET) SUPPORT ARCTIC EMO
BY:



PLEASE SO SCALE:	CORE EACH LINE ACCORDING TO THE FOLLOWING
0 = NOT LIK	KELY 1 = SOMEWHAT LIKELY 2 = LIKELY 3 = MOST LIKELY
— HAZARD F	COMPILING AND SYNTHESIZING EXISTING ARCTIC RISK/ RESEARCH
	MATCHING EMO RESEARCH NEEDS AND EXPERTS
_	FACILITATING PAN-ARCTIC COLLABORATION IN NEW RESEARCH
_	FOSTERING THE EXCHANGE OF RESEARCH BETWEEN ARCTIC REGIONS
_	SUPPORTING PARTICIPATORY RESEARCH WITH THE INVOLVEMENT OF COMMUNITIES
_	NETWORKING EMOS/COMMUNITIES WITH COMMON RESEARCH INTERESTS
_	FACILITATING JOINT RESEARCH PROJECTS/FUNDING APPLICATIONS/TRAINING
	OTHER:
COMMEN	TS:

ARMNET LOGISTICS: WHERE AND WHEN

SCORE WITH THE FOLLOWING SCALE:

0=NOT LIKELY 1=SOMEWHAT LIKELY 2=LIKELY 3=MOST LIKELY

VIRTUAL HUB
RADIO PROGRAMS
CDS
DVDS
TELECONFERENCES
NEWSLETTER BRIEFS
RISKY BUSINESS ARTWORK/MUSIC
ROLE PLAYS
TABLE TOP EXERCISES
TRAINING SCENARIOS
APPLIED THEATER
WORKSHOPS AT CONFERENCES
ANNUAL TRAVEL AWARDS TO CONFERENCES

AMONG EMO, SAR, AND RESEARCHER PARTNERS, REDUNDANT AND INTER OPERABLE COMMUNICATIONS CAN INCLUDE THE FOLLOWING:

 VIRTUAL HUB (ANY TIME AVAILABILITY) RADIO PROGRAMS (REGULAR DISTRIBUTION SUCH AS PER MONTH) CDS (TELECONFERENCE RECORDINGS TO SHARE) DVDS (SHARING CASE STUDIES AND STRATEGIES) TELECONFERENCES (AS NEEDED OR ROUTINE) NEWSLETTER BRIEFS (VIRTUAL HUB, E-NEWSLETTERS AND MAIL) RISKY BUSINESS ARTWORK/MUSIC FOR SHARING ACROSS **COMMUNITIES** ROLE PLAYS (E.G, TELECONFERENCE, VIDEOS OR RADIO PROGRAMS) TABLE TOP EXERCISES (AMONG EMO, SAR AND RESEARCHERS) TRAINING SCENARIOS (AMONG EMO, SAR AND RESEARCHERS) APPLIED THEATER (LOCAL CREATIVE DRAMAS FOR RISK EDUCATION

REGULAR ARMNET WORKSHOPS AND RECEPTIONS AT FAVORITE CONFERENCES


AND COMMUNICATION)

ANNUAL TRAVEL AWARDS FOR ARMNET PARTNERS (EMO, SAR AND RESEARCHERS) TO CONFERENCES
OTHERS?



LIST YOUR REASONS ARMNET MIGHT BE VALUABLE FOR RISK REDUCTION

EXAMPLE: INCLUDE OR DISCUSS A SITUATION, SCENARIO, OR EMERGENCY EVENT WHICH WOULD BENEFIT FROM AN ASSOCIATION WITH ARMNET





ARMNET VALUE?

IS THIS INITIATIVE OF INTEREST TO YOU? _____

SCORE USING THE FOLLOWING:

0 = NO INTEREST 1 = SOME INTEREST 2 = INTEREST 3 = STRONG INTEREST

THANK YOU FOR SHARING YOUR SUGGESTIONS!!