Proceedings of the



Open Science Meeting Study of Environmental Arctic Change

> 27—30 October 2003 Seattle, Washington

This publication may be cited as:

Study of Environmental Arctic Change (SEARCH). 2005. *Proceedings of the SEARCH Open Science Meeting, 27–30 October 2003, Seattle, Washington.* Fairbanks, Alaska: Arctic Research Consortium of the U.S. (ARCUS).

Cover photo © Luciana Whitaker

Editors: Sarah Behr, Helen Wiggins, and Alison York, ARCUS Graphic design: David Marusek, Attention Graphics



This report was published by ARCUS with funding provided by the National Science Foundation under Cooperative Agreement OPP-0101279. Any opinions, findings, and conclusions or recommendations expressed in this material are those of the authors and do not necessarily reflect the views of NSF.

Contents

Foreword	v
Executive Summary	v ii
Introduction	xi
Parallel Session Summaries	
Changes on Land	xiii
Changes in the Sea	xvii
Changes in the Atmosphere	xix
Coastal Processes	xxi
Social Feedbacks	xxiv
Biological Feedbacks	xxvi
Physical Feedbacks	xxix
Drivers and Causes	
Plenary Presentation Abstracts	1
Parallel Session Abstracts	
Changes on Land: Presentations Changes on Land: Posters	
Changes in the Sea: Presentations Changes in the Sea: Posters	
Changes in the Atmosphere: Presentations Changes in the Atmosphere: Posters	
Coastal Processes: Presentations Coastal Processes: Posters	
Social Feedbacks: Presentations Social Feedbacks: Posters Human/Environment Interactions: Posters	179
Biological Feedbacks: Presentations Biological Feedbacks: Posters	
Physical Feedbacks: Presentations Physical Feedbacks: Posters	
Drivers and Causes: Presentations Drivers and Causes: Posters	
Science Management, Coordination, and Resources: Posters	257
Appendix A-Organizers and Sponsors	273
Appendix B—Participant List	275
Appendix C—Meeting Agenda	299
Appendix D—Relevant SEARCH Committees	331
Author Index	332

iv

A complex suite of significant and interrelated atmospheric, oceanic, and terrestrial changes has occurred in the Arctic in recent decades. The Study of Environmental Arctic Change (SEARCH) is an interagency effort to understand the causes, connections, and consequences of these environmental changes, emphasizing interactions with global climate change and potential impacts on the arctic system including the physical, chemical, biological/ecological, and social domains.

To explore the SEARCH premise, researchers from around the world presented and discussed evidence of rapid environmental change in the Arctic at the first SEARCH Open Science Meeting (OSM). Over 440 social and natural scientists, policy makers, and stakeholders from 18 countries met in Seattle, Washington, on 27–30 October 2003. This abstract volume represents the diversity and interdisciplinary nature of arctic research and clearly indicates that the science behind SEARCH is firmly established.

SEARCH is now moving from a pilot phase to a fully implemented program. Building on the enthusiasm and commitment of the arctic research community following the OSM, SEARCH initiated discussion on establishing an international counterpart, which presently is being developed as the International Study of Arctic Change (ISAC) with sponsorship from the Arctic Ocean Sciences Board (AOSB) and the International Arctic Science Committee (IASC). SEARCH and ISAC will provide long-term science programs that will deliver the knowledge base required for scientific analysis as well as future impact assessments and mitigation strategies, and will provide platforms for accelerated implementation of integrated studies on the international level. Continual community involvement will be critical in prioritizing and implementing SEARCH science.

On behalf of the SEARCH Science Steering Committee and the OSM organizing committee, we would like to thank the meeting's sponsors, participants, session chairs, and organizers. The ARCUS staff, led by Wendy Warnick and Helen Wiggins, provided excellent organizational support at the meeting and in the preparation of this volume. Thanks are also due to David Marusek of Attention Graphics and Sarah Behr and Alison York of ARCUS for their work in the design and completion of these proceedings. The meeting and these proceedings are possible through sponsorship from the National Science Foundation Office of Polar Programs, with additional support from the SEARCH Interagency Program Management Committee and the International Arctic Science Committee.

v

Peter Schlosser, Chair SEARCH Science Steering Committee James Overland, Chair OSM Organizing Committee

vi

Across the Arctic, scientists and local communities have recorded alarming environmental changes in the land, sea and air, including warmer temperatures, thinning sea ice, and thawing permafrost. In recent years, scientists investigating the arctic environment have collected significant data because of improved access to the central Arctic Ocean, new technologies, better agency and international cooperation, and partnerships with local communities. These data point to a widespread and interrelated suite of changes across the physical, biological, and social realms of the Arctic. These changes are likely to have global significance—climatic processes unique to the Arctic have major effects on global and regional climate. The Arctic also provides natural resources to the global economy that will be affected by change.

The Study of Environmental Arctic Change (SEARCH) is an interdisciplinary and interagency effort to understand the causes, connections, and consequences of the observed recent arctic environmental changes, emphasizing their interactions with global climate change and potential impacts on the biosphere, including human social and economic well-being.

The SEARCH Science Plan, published in 2001, articulates the scientific rationale, hypotheses, objectives, and strategy of SEARCH. Currently, more than 40 projects are funded as SEARCH activities by U.S. agencies, and many more projects relevant to SEARCH objectives are supported through other programs.

With the increasing evidence of widespread changes, and the increasing number of projects in a myriad of disciplines related to arctic environmental change, the SEARCH Open Science Meeting was convened to:

- share evidence of environmental change in the Arctic,
- identify results from individual research projects that could inform the overall SEARCH objectives, and
- contribute to the SEARCH program either through linking their ongoing work to this program or through the design of new projects.

Community Response

The community interest in SEARCH science was evident by the response and enthusiasm at the meeting; over 440 social, physical and natural scientists, students, policy makers, and stakeholders attended the meeting. Of note was the large international interest; approximately one-fifth of the participants at the OSM came from countries outside the U.S. In all, 18 countries, including all of the eight arctic nations, were represented.

All of the OSM sessions were enriched by the valuable participation of undergraduate and graduate students. A student scholarship program, sponsored by the National Science Foundation Office of Polar Programs (NSF-OPP), the National Oceanic and Atmospheric Administration (NOAA), the Department of Energy Atmospheric Radiation Measurement Program (DOE-ARM), the Alaska Native Science Commission (ANSC), and the Arctic Research Consortium of the U.S. (ARCUS), provided full or partial funding of conference expenses for 45 students, and a student poster competition awarded winners sponsorship to attend a future scientific conference. The contributions of these young investigators were critical to the success of the SEARCH OSM. Several members of the news media, including reporters from the *New York Times*, the *Seattle Times*, the *Seattle Post-Intelligencer*, and Alaska Public Radio, attended the OSM. A press conference was held simultaneously in Seattle and Washington, D.C. and streamed online. Media coverage of the conference resulted in a significant number of print, radio, television, and Internet stories, which are available through the ARCUS website: www.arcus.org/SEARCH/meetings/2003/mediacoverage.php.

Science Themes

The SEARCH OSM was organized around the broad themes of changes and impacts, feedbacks, and drivers and causes. The OSM included over 280 oral and poster presentations reporting on a variety of investigations, including direct observations, proxy records, modeling studies, and community projects.

Changes and Impacts

Presentations provided evidence of widespread and potentially interrelated changes in the land, sea, atmosphere, and coastal systems, including lower sea-level atmospheric pressure, increased surface air temperatures, increased soil temperatures, thawing permafrost, negative glacier mass balance, growth responses in vegetation, shifts in species composition of arctic and subarctic ecosystems, decrease in sea ice, and changing biogeochemical cycles. Several presentations pointed to an increased rate of change in recent years. Presentations from arctic residents and human dimensions researchers underscored the immediate impacts environmental changes are having on human communities in the context of other political, economic, social, and environmental forces of change. Several approaches to working with communities and incorporating residents' contributions were presented as models to integrate social science and local knowledge into arctic change research.

Feedbacks

Social, biological, and physical feedbacks, both within the Arctic and to the global system, are critical components in the development of a fundamental understanding of current changes and predictions of future change. Presentations and discussions helped to elucidate the definition and nature of feedbacks, evidence for feedbacks between components and systems within the Arctic that could accelerate or mitigate warming, and feedbacks between the Arctic and lower latitudes. Emerging evidence suggests that the suite of identified feedbacks have the potential to lead to abrupt climate change.

Drivers and Causes

Two of the working hypotheses of SEARCH (see SEARCH Science Plan) address drivers and causes of arctic change, namely, the relation of recent changes to both natural atmospheric circulation patterns (e.g., the Arctic Oscillation) and anthropogenic climate change. Presentations at the OSM reported on a variety of topics to provide insight into relative contributions of both natural and anthropogenic drivers. Presentations emphasized patterns of spatial and temporal variability of climatic variables and processes, and placing present change in context of historical and paleo records.

Conclusions and Next Steps

The SEARCH Open Science Meeting provided a venue for sharing recent scientific findings on a broad scope of issues related to environmental arctic change. The enthusiasm of the community and legacy of research have created a foundation on which to build, in order to detect, understand, and respond to arctic environmental change. The SEARCH Science Steering Committee (SSC), the SEARCH Interagency Program Management Committee (IPMC), and the broader community is working to improve coordination among disciplines, research initiatives, and international borders.

Through further investigation of the broad themes outlined in the SEARCH Science Plan and reflected in the presentations at the OSM, the SEARCH science community can advance observations, modeling, process studies, and application of knowledge towards understanding changes and impacts with the ultimate goal of predicting and adapting to arctic climate change.

X

Development of the SEARCH program began in the mid-1990s, as a number of scientists became concerned about the magnitude of the changes they were observing in arctic ocean and atmospheric conditions. Led by James Morison at the University of Washington, the group circulated an open letter to the scientific community proposing a program to track and understand major changes in the arctic environment. By 1997, 40 scientists from 25 institutions had signed the letter, calling for an international effort to investigate those changes through measurement, data analysis, and modeling. The letter was endorsed by the NSF Arctic System Science (ARCSS) Ocean-Atmosphere-Ice Interactions Science Steering Committee.

With support from the ARCSS Program, the University of Washington hosted an open workshop in 1997 on the Study of Arctic Change. More than 70 scientists reported on recent ocean and atmospheric changes in the Arctic, corroborating earlier observations and suggesting a related suite of changes that were arctic-wide. As the effort developed, its name changed to the Study of Environmental Arctic Change (SEARCH), and SEARCH advanced beyond sponsorship by the ARCSS Program to a broader initiative involving several federal agencies.

In 1999, the Interagency Arctic Research Policy Committee (IARPC) included SEARCH as "ready for immediate attention" in the U.S. Arctic Research Plan, and a SEARCH Interagency Working Group (IWG; now Interagency Program Management Committee, IPMC) chaired by NOAA was established and tasked. The IPMC consists of the eight federal agencies responsible for scientific research in the Arctic that have agreed to work together on SEARCH. A SEARCH Science Management Office and chair were established at the University of Washington's Applied Physics Laboratory, and the SEARCH Science Plan was published in 2001. The SEARCH Implementation Strategy, outlining science questions, program organization, and implementation activities and priorities, was published by the SEARCH SSC and IPMC in 2003 and widely circulated at the Open Science Meeting. For more information, see the SEARCH Science Management Office website: www.arcus.org/SEARCH.

xii

Co-chairs: **Matthew Sturm** Cold Regions Research and Engineering Laboratory, **Bruce Forbes** University of Lapland

The abstracts from the talks and posters presented during the Changes on Land session can be found on pages 19–72. This session detailed a variety of changes to land surface systems as determined through direct observation or model simulations. It also provided some insight into land surface change that might occur under a variety of climate change scenarios in the future.

In general, past changes on land are broadly consistent with the patterns of change predicted by climate and ecosystem models. Changes to permafrost, vegetation, glaciers, and other hydrological systems provide evidence for a warming climate during the past 50 to 100 years. The rate at which change has occurred during the past 10 to 20 years seems to be increasing. At the same time, the amount of anthropogenic surface disturbance in the past 30–50 years has been significant in certain regions, such as northwest Russia. Both direct and cumulative anthropogenic changes interact in important ways with climate-driven changes and need to be accounted for in modeling efforts. There is uncertainty regarding future change, but studies suggest a continued reduction in permafrost extent, a decrease in vegetation species diversity, a northward movement of trees and shrubs, an increase in the contribution of glaciers and ice sheets to sea level rise, and an alteration of thermohaline circulation due to changes in fresh water run-off.

This session covered changes in four land surface systems:

- permafrost,
- vegetation,
- hydrology, and
- glaciers.

Permafrost

From the talks and posters concentrated on permafrost structure and extent, the following observed changes/feedbacks were identified:

- Between 1989 and 2002, near-surface mean annual permafrost temperatures have increased an average of 3° C.
- Active layer depths have increased approximately 11 cm during the period 1956–90 in Russia. The freezing layer depth has increased by 33 cm during the same time period.
- Extensive degradation of the surfaces of ice wedges in northern Alaska has occurred over a 57-year period, with the rates of degradation increasing during the past several decades.
- Modeling suggests arctic soil temperatures have increased during the past 20 years, with greatest increases occurring during the period 1994–2001.
- Siberian rivers are receiving less continental runoff during the summer and increased continental runoff during the winter due to decreases in permafrost extent.

The following changes/feedbacks are anticipated in the future:

- The permafrost active layer will become thicker, the lower boundary of permafrost will become shallower, and permafrost extent will decrease in area.
- Permafrost changes will alter surface water and energy balances. A thicker active layer will increase soil moisture storage capacity and runoff lag time will increase. Over longer periods, soils are likely to dry.
- Thinner permafrost will increase connections between surface and subsurface water.
- Reduced permafrost extent will result in greater infiltration of surface water to ground water, potentially changing the seasonal distribution of continental runoff and seawater chemistry.
- A thicker active layer will increase sediment loads delivered to the ocean and cause surface soils to become drier. Drier soils feedback to local and regional climate by altering the surface energy balance (sensible and latent heat fluxes).
- Ice wedge degradation will continue even in areas of cold continuous permafrost.
- Human-induced permafrost degradation in parts of northern Russia (e.g. Nenets and Yamal-Nenets Autonomous Regions) is likely to be increasingly significant due to intensive oil and gas development and extensive pressure from large and growing herds of reindeer.

Vegetation

From the talks and posters concentrated on vegetation, the following observed changes/feedbacks were identified:

- Interior Alaska low elevation upland white spruce show negative radial growth with increasing summer temperatures.
- Interior Alaska black spruce and birch show complex radial growth responses to increasing temperatures that are specific to populations, aspects, and/or topographic positions.
- In northwest Russia, changes in vegetation structure and cover associated with post-WWII patterns of industrial development and massive semi-domestic reindeer herds are significant and likely to continue as oil and gas activities expand and animal populations remain at current levels or increase.

The following changes/feedbacks are anticipated in the future:

- Global Climate Model (GCM) scenarios suggest that some populations of interior Alaska tree species may not survive over the next 70–100 years. This will result in an overall reduction in species diversity.
- Changes in vegetation cover will alter the surface energy balance and affect snow cover distribution.

Hydrology

From the talks and posters concentrated on hydrology, the following observed changes/feedbacks were identified:

- A trend towards earlier breakup of the Mackenzie River at Inuvik and earlier spring snowmelt in northwest Canada.
- An increase in annual discharge of fresh water from the six largest Eurasian rivers to the Arctic Ocean.

The following change/feedback is anticipated in the future:

• Increases in fresh water discharge may alter ocean thermohaline circulation.

Glaciers

From the talks and posters concentrated on glaciers, the following observed changes/feedbacks were identified:

- A sample of 72 glaciers in Alaska, Yukon, and northwest British Columbia showed an average thickness change rate of -0.5 m a⁻¹ during the 1950s to mid-1990s. Repeat measurements on 48 of these glaciers show the rate of thinning has almost doubled during the mid-1990s to 2000–01.
- Detailed studies on three benchmark glaciers show correlations between annual mass balances and interdecadal climate-regime shifts during 1967–77 and 1989. All three glaciers showed strong negative trends during the 1990s.
- Reduction in glacier extent exposes low albedo rock surfaces, increasing surface radiation absorption and enhancing climate warming.
- Not all glacier changes are signals of climate change: some types of glaciers, such as tidewater and surging glaciers, have dynamic cycles not directly controlled by climate.

The following change/feedback is anticipated in the future:

 Glacier response to future changes in climate depends on glacier geometry and the nature and seasonal distribution of climate changes. Glaciers will lose mass if summer temperatures increase and snowfall amounts decrease. The effects of an increase in total precipitation on glacier mass balance will depend on the warming accompanying the precipitation changes. If precipitation increases together with air temperature, then more precipitation may fall as rain instead of snow, causing a decrease in glacier mass.

Implications of Observed and Future Changes

Changes on land affect arctic systems and arctic societies. For example, increases in permafrost active layer depth and reduction in permafrost extent may cause a higher frequency of engineering and construction problems in arctic regions, especially in northern Russia where oil and gas development over large areas is proceeding quickly and with minimal oversight with regard to environmental mitigation. Changes in arctic vegetation distribution due to both climate and more direct anthropogenic drivers may alter wildlife distribution and affect subsistence hunting patterns.

The complex suite of arctic changes also affects other global systems. Sea level rise associated with glacier volume loss may affect global communities living at coastal regions near sea level. Sea level changes affect the rate of saltwater incursion into coastal estuaries; a change in sea level may disrupt the balance of these ecosystems. Changes on land may feedback to atmospheric changes and alter global weather patterns. An example would be a change in arctic land surface albedo, which would change the surface energy balance.

Conclusions

Many observed changes on land provide evidence for an overall increase in temperature in arctic regions, with the rate of change increasing during recent years. These changes are interrelated and there are numerous feedbacks between individual components of the system. Interdisciplinary studies are required to understand the complexities of these changes, including interactions between climate and more direct anthropogenic influences. Human populations with close ties to the land and sea are likely to have relevant observations from the past 30–50 years.

Co-chairs: George L. Hunt University of California Irvine, Motoyoshi Ikeda Hokkaido University

The abstracts from the talks and posters presented during the Changes in the Sea session can be found on pages 73–132. This session focused on evidence for changes in key components of the ocean system at multiple temporal and spatial scales including:

- atmosphere-ice-ocean systems, and
- ecosystem linkages.

Most scientists now concur that unusual changes are occurring in both arctic and sub-arctic marine systems; it is hard to make this case convincingly, however, without longer time series. In contrast to our ability to model the sub-arctic and arctic atmosphere-ice-ocean boundary layer, in the Arctic Ocean interior there is insufficient information concerning geochemistry and ecosystem properties to evaluate the extent and causes of change. Our knowledge of the decadal-scale variability of geochemical and ecosystem components of the arctic marine system should be reconstructed via modeling or improved by obtaining new data. The acquisition of data will then lead to both better understanding and more accurate parameterization of processes being modeled. Thus, research on the arctic geochemical iceocean system and ecosystem is required. Success in these challenges is a key to reliable prediction of environmental arctic change.

Atmosphere-Ice-Ocean Systems

Participants found that there has been considerable change in both arctic and sub-arctic marine systems over recent decades. In the Arctic Ocean, temperatures are rising, the water is saltier, there is less ice, and sea levels are rising. In the sub-arctic seas, there is also a rise in seawater temperatures, as well as earlier retreat of ice, an earlier transition to spring and, in some areas, a trend toward freshening of the waters.

In the Arctic Ocean and sub-arctic seas, in addition to long-term trends, there are significant decadal and multi-decadal variations in the atmosphereice-ocean boundary layer. The mechanisms of these trends and variations are amenable to modeling studies, and we are relatively confident about the effects of the atmosphere on the physical ice-ocean system. It is noted that the analysis of feedbacks from the ice-ocean system to the atmosphere has not been completed.

Ecosystem Linkages

In the sub-arctic seas there is also strong evidence for biological variability in response to variable physical forcing, and it seems feasible to begin modeling these interactions. The primary production models of the mid- and low-latitude oceans may provide a useful starting point for examination of higher latitude ecosystems. Ice algae is a special feature of high latitude oceans, and its role must be clarified and included in the arctic models. We are only beginning to understand the potential for organisms to provide feedback into physical processes in the Arctic Ocean. The session did not discuss in-depth the implications of these changes and feedbacks for the long term sustainability of arctic ecosystems and the lifeways of people dependant on them. From this session it was clear that, with warming of some regions and the deterioration of ice thickness and duration, there would be major changes in the availability of prey organisms such as ice seals to hunters. In other cases, fish species previously excluded from the higher latitudes by cold water temperatures might now invade the arctic waters, providing new sources of food for people and new competitors for benthic resources vital to marine mammals presently abundant in the region.

Conclusions

Although there are clearly changes in these marine systems that were not observed in the past, it is hard to separate natural decadal-scale (Arctic Oscillation, North Atlantic Oscillation, Pacific Decadal Oscillation) variability from anthropogenically-induced variability. There is an overwhelming need for more data collection and analysis of arctic and sub-arctic marine systems. From a global perspective, changes occurring in the Arctic are bellwethers for future global change. It remains critical to document and understand these changes and their implications.

Co-chairs: Hans von Storch GKSS Research Centre, Richard E. Moritz University of Washington

The abstracts from the talks and posters presented during the Changes in the Atmosphere session can be found on pages 133–151.

Two major topics, observations of atmospheric change and atmospheric modeling, were discussed in this parallel session.

Observations of Change

Major findings from the talks and posters focused on this topic included:

- An Empirical Orthogonal Functions (EOF) analysis of multivariate environmental time series showed significant low frequency coherence among more than half of the 86 variables over the 20th century. The results also highlighted the sparseness of available observations prior to about 1960.
- Several papers presented estimates of arctic temperature, wind, cloud, and radiation derived from the 22-year time series of radiance measurements by the satellite-borne TIROS Operational Vertical Sounder (TOVS). The analyses revealed intriguing trends and interdecadal differences in clouds, temperature, and radiation.
- An overview of research on the budgets of particulate and gaseous contaminants in the Arctic emphasized the role of the atmosphere (e.g., the annual cycle of arctic haze) and stressed the needs and opportunities for collaborative research among chemists, atmospheric scientists, and the global change community.
- Huybers et al. used multivariate paleoclimate indicators to estimate EOFs of arctic surface temperature for the past 500 years. EOF #3 resembles the Arctic Oscillation (AO) and exhibits several intervals of large (comparable to 1960–2000) interdecadal variations in amplitude prior to the 20th century.

Atmospheric Modeling

Observations from the talks and posters on atmospheric modeling included:

- Von Storch, Bromwich, and Hines addressed the problem of estimating consistent, mesoscale fields of atmospheric variables using different approaches. Von Storch assimilates only large-scale (e.g., NOAA National Centers for Environmental Prediction [NCEP]) input, and over Europe his method produces useful mesoscale fields of Sea Level Pressure (SLP). Bromwich proposes an arctic reanalysis that would assimilate all local data and that would ultimately extend to nonatmospheric variables.
- Sorteberg et al. presented results from simulations with the Bergen Climate Model forced by gradually increasing Greenhouse Gases (GHG). An ensemble of simulations was initialized by selecting initial conditions from the control run corresponding to different phases of the interdecadal variation in the Atlantic Meridional Overturning Circulation (AMOC) exhibited by this model. Most of the simulations showed an increasing trend in the North Atlantic Oscillation (NAO)

Session Summary: Changes in the Atmosphere

index and increased precipitation in the Arctic.

Open discussions followed each half of the oral presentation session. The following topics were discussed:

1. What are measures of the robustness of observed low frequency changes? One measure is physical consistency of changes in related variables, such as temperature, radiation, cloudiness, and sea level pressure. Another measure is statistical significance in light of contributions of random (e.g., weather) variability to the low frequency sample statistics. A difficulty is to estimate the low frequency variance of natural variability alone.

2. What distinctions should be made concerning the character of temporal change, i.e., "trend" vs. "regime shift" vs. "oscillation"? At least in part, this depends on the hypothesized causes and mechanisms that might explain the changes.

3. The optimal reanalysis scheme will vary depending on the application intended; for example, quite different restrictions would apply to input data for optimally estimating the weather pattern at an instant of time vs. optimally estimating climate change.

4. In studies of detection and attribution of climate change in the Arctic, it is important to recognize the differences between the observed surface warmings of 1925–1945 and of 1970–2000 respectively.

Co-chairs: Volker Rachold Alfred Wegener Institute, Steven M. Solomon Natural Resources Canada

The abstracts from the talks and posters presented during the Coastal Processes session can be found on pages 153–171.

The coastal zone is the interface through which land-ocean exchanges in the Arctic are mediated, and it is the site of most of the human activity that occurs at high latitudes. The arctic coastlines are highly variable, and their dynamics are a function of environmental forcing (wind, waves, sea-level changes, sea ice, etc.), geology, permafrost and its ground-ice content, and morphodynamic behavior of the coast. Environmental forcing initiates processes such as degradation of coastal permafrost and sediment transport by waves, currents, and sea ice (Figure 1). The coastal response (erosion or accretion) to these processes results in land and habitat loss or gain and thus affects biological and human systems.

Coastal processes in the Arctic are strongly controlled by regional phenomena, such as the sea-ice cover and the existence of onshore and offshore permafrost. During the prolonged winter season, the thick and extensive sea-ice cover protects the coastline from hydrodynamic forcing. During the open water season, sea ice is an important transport agent for coastal sediments. The coastal zone also marks the transition between onshore and offshore permafrost. During the short ice-free period, the unlithified ice-rich, permafrost-dominated coastlines can be rapidly eroded (at rates of up to several meters per year); the resulting coastal sediment, organic carbon, and nutrient fluxes play an important role in the material budget of the Arctic Ocean. Degradation of permafrost also releases trapped greenhouse gases (GHG).

Global and regional climate changes will significantly affect physical processes, biodiversity, and socio-economic development in arctic coastal areas. Additionally, arctic coastal changes are likely to play a role in global systems via feedbacks through the material flux generated by eroding coasts and the GHG emission from degrading coastal permafrost (Figure 2). Thus, the overall scientific goals of arctic coastal research are to:

- identify and understand the key processes controlling arctic coastal dynamics and their impacts on human systems, biology, and ecosystems;
- decipher and quantitatively assess the role of arctic coasts in the global system, including estimates of coastal retreat, material flux, and GHG emission from permafrost degradation; and
- establish models to predict the future behavior of the arctic coastal region in response to climate and sea-level changes.

The presentations of the coastal session at the SEARCH meeting have been grouped into three broad topics:

- overviews of international programs and initiatives,
- physical processes controlling arctic coastal dynamics, and
- impact and feedback of coastal material fluxes on arctic biogeochemical cycles.

Programs and Overviews

Significant efforts are underway to expand our understanding of arctic coastal processes. Arctic Coastal Dynamics (ACD) is a multi-disciplinary, multi-national project of the International Arctic Science Committee (IASC) and the International Permafrost Association (IPA); observations of coastal morphology, geology, and stability are the focus of ACD activities. Land-Shelf Interactions (LSI) is a new program under the Russian-American Initiative on Shelf-Land Environments in the Arctic (RAISE). Plans are underway to examine both biological and physical aspects of the arctic nearshore zone as part of the International Polar Year 2007–2008.

Physical Processes

These talks highlighted the coastal aspects of the arctic climate-cryospheric systems. Sea ice plays both destructive and constructive roles in the nearshore zone. Coastal processes occurring at high latitudes differ fundamentally from those at temperate latitudes because of the presence of ice (both ground ice and sea ice) and permafrost. Arctic coastal environments are poorly represented in observing systems. Improved observing networks and advances in understanding of coastal processes are critical steps towards developing predictive models of coastal response to changing climate.

Biogeochemical Processes

These papers engendered lively discussions about carbon input to the arctic seas and its ultimate fate. This highlights the uncertainty about the role of coasts in contributing to global carbon budgets, especially in the Arctic.

Conclusion

In summary, the session was a good starting point for focusing interest on coastal activities and issues. There remains a difficulty in developing better linkages between coastal researchers and those undertaking larger scale studies from a North Pole-centric perspective.

Session Summary: Coastal Processes

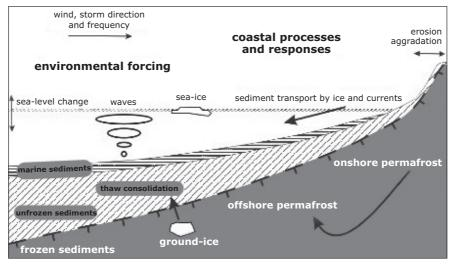


Figure 1. Arctic coastal processes and responses to environmental forcing.

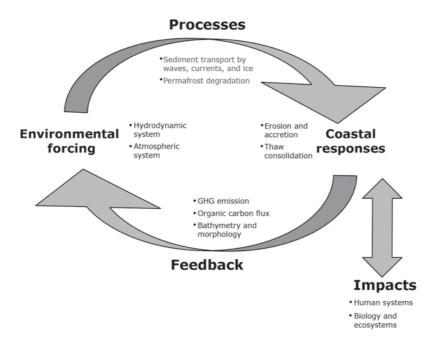


Figure 2. Environmental forcing, coastal processes and responses, impacts, and feedback.

Co-chairs: **Stewart Cohen** University of British Columbia and Environment Canada, **Matthew Berman** University of Alaska Anchorage

The abstracts from the talks and posters presented during the Social Feedbacks session can be found on pages 173–192. The session illustrated the intense interest in social feedbacks, as well as in methods for undertaking this research and the challenge of engaging northern peoples in a way that respects their wishes but also satisfies the needs of the research effort.

This session was divided into two sections:

- · projects investigating adaptations to climate variations, and
- panel discussion on programs supporting research on social feedbacks.

Projects Investigating Adaptations to Climate Variations

Papers in this section addressed a variety of systems where human decisions interact with environmental change. Voinov et al. reported on a new U.S.-Russian research effort for one of the most developed and populated areas of the Arctic, the Imandra Lake watershed, which puts human dynamics within the framework of ecosystem change to integrate available information during a period of rapid economic change. Findings from Nicolson et al. suggest that the bowhead whale hunt at Barrow is highly affected by environmental conditions and that wind speed in the fall and wind direction and ice cover in the spring are the principal variables affecting whale-hunting success; these results agree with hunters' predictions. Such variability in hunting conditions supports flexible hunting regulations that allow for hunting failures (due to environmental factors) during some seasons. Hamilton explained how large-scale environmental changes involving the North Atlantic Oscillation (NAO) and Arctic-origin Great Salinity Anomalies (GSAs) have affected fisheries-dependent societies across the northern Atlantic in recent decades and provided examples of recurring themes in ecosystem-society interactions.

Panel Discussion: Programs Supporting Research on Social Feedbacks

During the panel discussion, participants were asked their views on methods for integrating community knowledge into assessments of larger issues (e.g., environmental change), the role of northern-based organizations, and written protocols while working within indigenous communities.

The panelists (see page 320) indicated that the use of formal protocols varies according to context and individual circumstances. In some cases, volunteer arrangements work because trust has been established between the parties. In others, a formalized process is needed, including specific agreements on data collection, access, and release of information to the public. Concern about the variability of data quality may lead to some formal arrangements to ensure quality control and, in some cases, to provide honorariums for participants. Some institutions may have difficulties working with protocols, but without them there may

Session Summary: Social Feedbacks

be legal challenges to releasing study information. As new generations of researchers and local people become involved, the type and rate of knowledge exchange will change. Northern communities value this. Also, many people in the North have local knowledge because of their living and work experience.

An example of "talking circles" illustrated how researchers and native peoples could be brought together to share views on environmental stresses, other stresses, study and data needs, and adaptive/coping actions that could be considered. This would complement the use of interviews, surveys, and other dialogue and data gathering methods.

The audience raised a number of questions and comments. Panelist responses are indicated in italics below each question.

Why not discuss social research with members of indigenous communities present in the session room?

Researchers who work with northern peoples may not have the resources that are needed to bring northern peoples to meetings outside of the North. Timing is also a challenge. If resources are not provided for this purpose, it may be easier to have these discussions in the North.

How should traditional knowledge (TK) be used? There are concerns that this could be used out of the context from which it was offered. Northern peoples (e.g., Native Alaskans) should decide how it is distributed and used.

Different projects have different goals. Some projects are not really gathering TK, but "local" knowledge. Different methods are needed that fit the circumstances.

How will ArcticNet involve Inuit organizations?

We are starting by establishing contacts with major organizations such as the Inuit Circumpolar Conference (ICC) and the Inuit Tapiriit Kanatami (ITK) and asking for their suggestions.

Adaptation to change is not new. Why is change a negative thing? When does change become a crisis?

Change becomes a crisis when people cannot cope with it, but this will vary between communities. Good mechanisms for information exchange are needed to avoid crises.

Additionally, participants discussed the relationship between scientific modeling and community concerns, problems with intellectual property rights to traditional knowledge, and the need to link research to the needs of decision-making agencies.

Co-chairs: Joshua Schimel University of California Santa Barbara, Sue Moore National Oceanic and Atmospheric Administration

Changes in arctic climate are often dynamic because they are amplified through complex feedback systems that involve both physical and biotic systems. To effectively document environmental changes in the Arctic, critical feedbacks that drive the climate system must be identified. The current state of science, including availability of empirical data and modeling approaches to biological feedbacks associated with arctic climate change, was the focus of this session. Two questions were central to the session theme:

- How do terrestrial ecosystem processes feedback to the arctic climate system?
- How are marine ecosystems linked to the Arctic's variable climate system?

Investigators presented findings using a number of approaches, including experimental manipulations, modeling, and case studies. The presentations and discussions

- verified that many of the biological feedbacks operating in arctic systems are positive, with potential to accelerate change or trigger abrupt, non-linear climate system behavior; and
- demonstrated the tremendous complexity, specificity, and variability which characterize biological feedbacks, making these multifactorial systems challenging to model and predict.

The abstracts for the talks and posters presented during the Biological Feedbacks session can be found on pages 193–216. Many of these topics also overlap with studies presented in the Changes on Land (pages 19–72) and Changes in the Sea (pages 73–132) sessions.

Terrestrial Feedbacks

Feedbacks between terrestrial ecosystems and the climate system involve at least three important mechanisms. First is the direct albedo effect on the arctic radiation budget; this is mediated through changes in both snow cover and vegetation. Second is through heat and water exchange with the atmosphere. Third is through trace gas emissions (CO_2, CH_4) . The first two directly affect local to regional climate, while trace gases have their influence at the global level. In terms of regional importance, the albedo effect has been the most prominent to date, as the snow-free season has been getting dramatically longer in recent decades. The other two mechanisms, however, involve positive feedback loops that may magnify their importance over time, and the potential effects on climate systems are large. They may also have lag effects through changing vegetation structure, particularly the conversion of open tussock tundra to shrub tundra.

In terms of carbon cycling, tundra has acted as a long-term carbon sink, sequestering atmospheric carbon in soils that today contain approximately 11% of total world soil carbon. Decomposition, however, could release that carbon to the atmosphere, driving a positive feedback. Investigations of

terrestrial biogeochemical cycles reveal the complex interactions among changes in composition and structure of terrestrial ecosystems, soil organic carbon, ecosystem carbon exchange, nutrient availability, soil temperature patterns, and disturbances such as fire or surface perturbation. Understanding the links between ecosystems, regional climate, and global climate requires spatially and temporally explicit process-based modeling and consideration of seasonal controls over trace gas and energy exchange, such as soil moisture (see Figure). Paleoenvironmental records can document past patterns and causes of ecosystem change.

Marine Ecosystems

We note that modeling in marine ecosystems are not as advanced as for terrestrial systems, resulting in a greater reliance on conceptual models based upon case studies.

Feedbacks among marine biogeochemistry, sea ice biomass dynamics, and primary production were explored in several papers. Stable isotope studies of the trophic structure of a deep benthic community suggest that the link between pelagic/sea ice organisms and the benthos is through sinking of grazers and their products (e.g., fecal pellets, molts, dead animals) to the seafloor rather than through direct coupling of algal material to the benthos. A novel in situ technique for estimating autotrophic biomass in sea ice revealed details of the seasonal pattern of algal growth inside fast ice and should improve future investigations of feedback mechanisms between arctic climate, marine food webs, and biogeochemical fluxes.

Case Studies of Indicator Species

Several case studies of indicator species, including marine mammals, seabirds, and fish, revealed complex effects of environmental change on demographics. For example, a long-term study (1975–2002) of black guillemots shows phenological and demographic sensitivity to the winter mode of the Arctic Oscillation (AO). A positive winter AO was associated with earlier snowmelt that leads to earlier access to nesting cavities for egg laying. Of note, the positive winter AOs in the 1990s correlated with a \sim 50% decline in the breeding population, likely due to a reduction in pack ice, the preferred guillemot foraging habitat. Newborn ringed seal pups depend on the integrity of snow lairs for protection from cold exposure and predation. Increasingly early snow melts associated with climate change can negatively impact ringed seal populations through increased juvenile mortality. A long-term study (1955-2000) of Bristol Bay sockeye salmon populations revealed that growth at sea was strongly associated with climate and salmon survival. The 1976-77 marine climate shift resulted in higher prey production and greater early marine growth in salmon, while the 1997-98 El Niño was associated with significantly smaller adult fish and lower survival. Finally, it was noted that climate change in the Arctic is regional. In contrast to the "western" Arctic, sea ice offshore of west Greenland increased between 1978-2001, resulting in a reduction in openwater refugia for sea bird and marine mammal species. Of the indicator species, narwhals are among the most vulnerable due to high site fidelity in Baffin Bay, where the entire population (> 50,000 whales) overwinters in dense pack ice.

Session Summary: Biological Feedbacks

Conclusions

Current studies of biological feedbacks in arctic systems reveal the marked complexity and variability of these systems and, in many cases, their potentially powerful positive amplification of climate and other environmental changes. Long-term observations need to be linked with appropriate process studies and modeling efforts to investigate these feedbacks and predict the implications for arctic ecosystems and the global system.

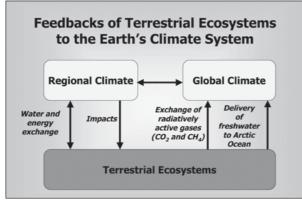


Figure. Feedbacks of the terrestrial ecosystems to the Earth's climate system. From McGuire et al.

Co-chairs: Michael Steele University of Washington, Stephen Vavrus University of Wisconsin

The abstracts from the talks and posters presented during the Physical Feedbacks session can be found on pages 217–239.

This session focused on a number of climatic processes either known or suspected to be important for shaping the future arctic environment. Many of these feedbacks may already be operating and could be affecting recent changes observed in the Arctic. These interactions include:

- the snow/ice-albedo feedback,
- · changes in atmospheric and sea ice/ocean circulation,
- cloud feedbacks, and
- chemical/biological interactions with the ice and atmosphere.

Snow/Ice-Albedo Feedback

Several presentations identified aspects of the snow/ice-albedo feedback as being particularly important for enhancing climatic warming, including a longer duration of melt ponds on sea ice and greater solar absorption in the upper ocean. This seemingly straightforward positive feedback mechanism is complicated by findings such as Hall's modeling results showing that although the snow-albedo feedback behaves similarly under modern internal variability and greenhouse forcing, the sea icealbedo feedback operates differently. Likewise, Perovich points out that the known relationship between low-albedo melt ponds and climate variability may differ in a much warmer climate, and this change may be "revolutionary, rather than evolutionary." Another complication is McPhee's new observational evidence showing that the enhanced bottom ice melting, due to greater solar absorption in the ice pack, is partially offset by the presence of fresh-water lenses that collect beneath floes.

All of these thermodynamic feedbacks will be affected by sea ice dynamics, which modify the snow/ice-albedo feedback by altering the amount, thickness, and distribution of ice cover. Any changes in sea ice or snow cover distribution are likely to have discernible ecological impacts, both for large species such as polar bears and caribou, as well as smaller organisms such as plankton. Humans may be directly affected by such changes; for example, the seasonal movements of large animals are likely to be impacted by alterations in the distribution of ice and snow cover. Furthermore, offshore resource development (e.g., oil) will be affected by reductions in sea ice cover, and shipping lanes may change in response to changing sea ice cover, possibly bringing more traffic to previously unaffected areas.

Atmospheric and Sea Ice/Ocean Circulation

Changes in the atmospheric and sea ice/ocean circulation also have the potential to either accelerate or weaken the rate of climate change in the Arctic. Most climate models predict greater atmospheric transport of energy into the Arctic under greenhouse warming, due to more water vapor transport (latent heat) in the moister atmosphere, thus providing even more high-latitude warming. Bitz and Vavrus point out that the details of such an increased energy import may be important, with regard

to its seasonality, vertical distribution, and persistence. Contrary to this positive feedback, if atmospheric pressure decreases over the Arctic, as projected by most models (consistent with a more positive phase of the Arctic Oscillation), then a stronger flux of sea ice may develop from the Arctic Ocean into the North Atlantic, thus favoring a regional cooling and a possible weakening of the global thermohaline circulation. Most models predict a weakening of the thermohaline circulation, at least initially, in response to greenhouse warming. Unfortunately, Tremblay et al. show that simple correlations between sea ice flux through Fram Strait and atmospheric indices such as the North Atlantic Oscillation (NAO) show variations over time, making predictions of Arctic Ocean fresh water export difficult, even if the future behavior of the NAO were known.

Cloud Feedback

Another important but poorly understood process in arctic climate change is the cloud feedback, including changes in cloud amount and radiative characteristics. Although models differ even as to the sign of these changes in the future, recent model simulations by Vavrus suggest that cloud changes outside of the Arctic may be at least as important for affecting polar climate as local cloud changes within high latitudes. Furthermore, climatic conditions unique to polar regions mean that counterintuitive outcomes could result from changes in cloudiness. For example, whereas greater low cloud amount may contribute to cooling in most of the world, such a change may enhance warming in the Arctic due to the greater relative importance of polar clouds in trapping surface longwave radiation compared with reflecting shortwave radiation over the weak solar radiation regions of high latitudes. Increasing cloud amounts may impact humans and ecosystems via a reduction in direct solar energy, which may affect photosynthesis and the amount of harmful UV radiation that makes it to the Earth's surface.

Chemical/Biological Interactions

Complicating all of these physical feedbacks are indications that chemical/ biological interactions between the cryosphere and atmosphere will play an important role in regulating arctic change. For example, Shepson et al. summarized recent field studies showing that there is significant photochemical species exchange between snow packs, sea ice, and the lower atmosphere that affects radiative transfer in the boundary layer. Similarly, Tjernström and Leck presented new findings that zooplankton in summertime leads within the ice pack produce biogenic cloud condensation nuclei that may regulate the abundance and radiative properties of polar clouds. Likewise, biological communities living in sea ice have been found to alter the partitioning of solar radiation at the ice-ocean interface, thereby affecting heat absorption in the upper ocean and ice floes. Any of these processes may be important yet unknown modifiers of physical changes within the polar climate system, but the uncertainty and potential ramifications increase if such chemical and biological feedbacks operate in concert. Many of these were discussed in a parallel session on biological feedbacks, including changes in and even disappearance of arctic species and ecosystems.

Conclusion

The global implications of projected arctic climate changes are considerable. Most of the feedbacks described in this session are positive and, therefore, have the potential to affect global climate either indirectly, by virtue of enhancing arctic warming, or directly, through modifying the meridional temperature/pressure gradient and therefore the dynamics of the climate system. In addition to the Arctic's projected rapid and amplified warming pattern in relation to the tropics and middle latitudes, the Arctic's response to greenhouse forcing is also likely to be much faster than that of the Antarctic region. Because the Arctic Ocean has a shallower oceanic mixed layer and a greater potential for a large albedo decrease compared with the Antarctic continent, which will maintain a bright surface even if enhanced surface melting occurs, the high latitudes of the Northern Hemisphere will probably experience the most extreme and rapid climate changes anywhere on Earth. Many of the feedbacks identified here are known to be or assumed to be occurring already in association with the warming trend in the Arctic in recent years (e.g., ice-albedo feedbacks). Because strong non-linearities and positive feedbacks are characteristic features of arctic climate, the northern polar regions have the potential for experiencing abrupt climatic changes and perhaps triggering rapid climate changes outside of the Arctic. The paleoclimate record shows that this region has undergone such abrupt changes in the past, and the source of the abruptness is often traced back to components of the cryosphere.

Co-chairs: James E. Overland National Oceanic and Atmospheric Administration, Mark C. Serreze University of Colorado

The abstracts from the talks and posters presented during the Drivers and Causes session can be found on pages 241–255.

Key SEARCH hypotheses are that recent arctic changes are strongly linked to the Arctic Oscillation (AO) and are components of anthropogenic climate change. While the oral and poster presentations in the Drivers and Causes session provided many insights into the problem of arctic climate change, helping to address these hypotheses, it is clear much remains to be understood.

There is incontrovertible evidence that many of the observed changes have both direct and indirect links with the Arctic Oscillation (AO)—a large-scale mode of atmospheric variability that, in its simplest sense, can be viewed as an oscillation of atmospheric mass between the Arctic and middle latitudes. The AO changed from a strongly negative phase in the late 1960s and early 1970s to a strongly positive phase in the late 1980s to mid 1990s. Changes in the wind field and temperature advection patterns associated with this trend wind can explain much of the observed warming in the Arctic, especially for Eurasia, as well as regional cooling over parts of northeast North America. This atmospheric forcing also helps us understand changes in other variables, such as some aspects of the recent decline in arctic sea ice extent, changes in upper ocean circulation, regional trends in precipitation, and other alterations in the hydrologic cycle. Many changes appear to be occurring in biological systems, both for land and in the ocean, some of which also seem to have AO links.

Might this AO trend and associated arctic signals be simply a reflection of natural climate variability? We know that arctic warming of equal or even greater magnitude occurred in the 1930s. While the details of this earlier warming are difficult to assess, it is evident that arctic climate is intrinsically quite variable. Might the effects of the AO be superimposed upon a growing radiative forcing associated with greenhouse gas (GHG) loading? One supporting piece of evidence is that while the earlier 20th century warming was limited to high northern latitudes, the recent arctic warming is part of a global signal. Could GHG loading or other external forcing be favoring a higher frequency of the positive AO state, particularly through links with the stratosphere? While there is support for this from various climate model simulations, many uncertainties remain and no consensus has been reached. Better understanding the dynamics of the AO is obviously a key research priority. Many processes and interactions appear to be involved (see Figure).

It is also apparent that the AO framework has limitations. Many changes in the Arctic do not neatly fit into the paradigm and other atmospheric circulation patterns are known to have important impacts. Furthermore, while the upward AO trend from 1970 to the mid 1990s is certainly remarkable, the AO has regressed back toward a more neutral state in recent years. Yet the Arctic still appears to be warming.

Session Summary: Drivers and Causes

Understanding arctic change requires improved climate models, as well as improved insights into oceanic processes from coupled ice-ocean models and observations. A number of presentations at the Drivers and Causes session articulated recent advances in these areas, as well as the many challenges that lie ahead. It is also clear that to understand the present requires that we better understand past behavior of the arctic system, such as during the Holocene thermal maximum. Hence the need to build upon our current suite of paleoclimate indicators.

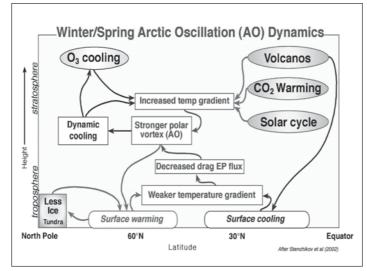


Figure. Winter/spring Arctic Oscillation dynamics.

xxxiv

PLENARY PRESENTATIONS

The Early 20th Century Warming in the Arctic -A Possible Mechanism

Lennart Bengtsson Max-Planck-Institut für Meteorologie

The huge warming of the Arctic, which started in the early 1920s and lasted for almost two decades, is one of the most spectacular climate events of the 20th century. During the peak period 1930–40 the annually averaged temperature anomaly for the area 60°N–90°N amounted to some 1.7° C. Whether this event is an example of an internal climate mode or externally forced, such as by enhanced solar effects, is presently under debate. Here we suggest that natural variability is a likely cause where reduced sea ice cover is the main cause of the warming. A robust sea ice-air temperature relationship was demonstrated by a set of four simulations with the atmospheric ECHAM model forced with observed SST and sea ice concentrations. An analysis of the spatial characteristics of the observed early-century surface air temperature anomaly revealed that it was associated with similar sea ice variations. We have further investigated the variability of arctic surface temperature and sea ice cover by analyzing series of data from a coupled ocean-atmosphere model. By analyzing similar climate anomalies in the model, as occurred in the early 20th century, it was found that the temperature increase in the Arctic was caused by enhanced wind-driven oceanic inflow into the Barents Sea, with an associated sea ice retreat. The magnitude of the inflow is linked to the strength of westerlies into the Barents Sea. We propose a positive feedback sustaining the enhanced westerly winds by a cyclonic atmospheric circulation in the Barents Sea region created by a strong surface heat flux over the ice-free areas. Observational data suggest a similar series of events during the early 20th century arctic warming, including increasing westerly winds between Spitsbergen and the northernmost Norwegian coast, reduced sea ice, and enhanced cyclonic circulation over the Barents Sea. It is interesting to note that the increasing high-latitude westerly flow at this time was unrelated to the North Atlantic Oscillation, which, at the same time, was weakening.

Max-Planck-Institut für Meteorologie, Bundesstr. 55, Hamburg, D-20146, Germany, Phone +49-404-117-3349, Fax +49-408-320-0383, bengtsson@dkrz.de

Terrestrial Arctic Change

F. Stuart Chapin, III University of Alaska Fairbanks

The polar regions are the cooling system for Planet Earth. Their effectiveness in dissipating heat has changed dramatically through time, with many of these changes occurring quite quickly. Recent changes in the Arctic suggest that this cooling system is becoming less effective, so changes occurring in the Arctic and elsewhere could have increasing impact on Earth's climate system. In the terrestrial Arctic, there is evidence for change in all major feedbacks that affect the climate system. Snowmelt is occurring earlier, creating a powerful positive feedback to summer warming. Carbon sequestration is changing, although the patterns are spatially and temporally complex, and the net effect is uncertain. Warming appears to have caused net carbon loss in dry areas and net carbon gain in wet areas. Indigenous and satellite observations suggest that the drying effects predominate. Arctic wetlands and lakes, which are the largest natural source of methane, may be increasing their production of methane, but again, the net effect depends on pan-arctic hydrologic change. Vegetation change (advancement of treeline and increased density of shrubs) is increasing energy absorption and local atmospheric heating. One consequence of this is warmer permafrost and increasing frequency of thermokarst, particularly after wildfire, which is becoming more widespread. The net effect of all these changes is an amplification of high-latitude warming.

What does this mean for people? It is a mixed bag. Arctic amplification of global warming will probably have net negative impacts at the global scale through effects on food and water supply. Within the Arctic, warming has complex effects on both industry and individual subsistence use. Warming of permafrost increases the cost and ecological impacts of infrastructure. Warming appears to have a net positive effect on caribou, resulting in near-historic peaks in most of the herds in North America and Russia, perhaps in part as a result of greater food availability and more favorable conditions on the calving grounds. Caribou, however, frequently reduce the viability of domestic reindeer herding. Changes in sea ice reduce access to marine mammals, and changes in weather patterns make weather less predictable to local hunters. Together these changes stress the capacity of local people to adapt to arctic change. The challenge for arctic science is to improve our understanding of the causal links among these events so we can project future trends with greater confidence and provide a more convincing case to the global public that human impacts on the climate system are already having negative impacts on human well-being that will likely become more severe with time.

Institute of Arctic Biology, University of Alaska Fairbanks, PO Box 757000, Fairbanks, AK 99775-7000, Phone 907/474-7922, Fax 907/474-6967, terry.chapin@uaf.edu

Findings of the Recent Arctic Climate Impact Assessment

Robert W. Corell American Meteorological Society and Harvard University

For the past four years, over 300 scientists and experts, including elders and other insightful residents, have worked on a comprehensive analysis, synthesis, and documentation of the impacts and consequences across the Arctic of climate variability and changes, including the impacts induced by increases in UV-B radiation. In 2000, the Arctic Council charged the Arctic Climate Impact Assessment (ACIA) to

- evaluate and synthesize knowledge of how climate and UV radiation have been changing in the Arctic, how they are projected to change in the future, and the likely impacts of those changes on environmental, human health, social, cultural, and economic systems, and
- provide useful information and recommendations to the governments, organizations, and peoples of the Arctic and the world to help them respond to the challenges and opportunities presented by climate change.

The Arctic Council tasked two of its working groups, the Arctic Monitoring and Assessment Programme (AMAP) and Conservation of Arctic Flora and Fauna (CAFF), in association with the International Arctic Science Committee (IASC), to conduct the ACIA. All eight of the arctic nations and the U.K. provided financial and in-kind support. An Assessment Steering Committee (ASC) provided overall coordination for the ACIA and liaison with relevant national and international organizations, including indigenous peoples' groups and the Intergovernmental Panel on Climate Change (IPCC). The ACIA will provide information for the IPPC Fourth Assessment Report, to be completed in 2007. A meeting in August 2004 brought 11 Ministers of the Environment (representing seven arctic nations plus China, South Africa, the UK, and UNEP) to Svalbard to review preliminary results of the ACIA and discuss opportunities for research cooperation.

The assessment will produce two reports by November 2004:

- A scientific report, totaling more than 1200 pages in 18 chapters, subject to a comprehensive external review by an independent group of more than 225 international scientists and other experts;
- An overview report (about 140 pages), designed for a broad non-scientific readership and also externally reviewed.

In addition, the Arctic Council's Senior Arctic Officials are developing a policy document relating the reports' information to policy needs and providing recommendations for follow-up measures.

Changes in many sectors of the Arctic are being reported by both scientists and residents. The ACIA details and projects significant disruptive impacts from climate change and UV radiation in the Arctic, while identifying a number of potential opportunities for communities, economic sectors, and governments of the region. To develop its projections, the assessment used a single scenario of the future, the IPCC Special Report on Emissions Scenarios (SRES) B2 scenario. B2 is a "moderate" climate change scenario, which projects global CO2 emissions more than doubling, from about 6 GtC in 1990 to 14 GtC, by 2100. Under this scenario, nine Global Climate Models (GCMs) predict an average global temperature response of +2.2°C by 2071-2100 compared to 1961-1990. To provide model output to the ACIA, the B2 scenario was implemented on five GCMs; these GCMs predict approximately twice as much warming in the Arctic compared to the global average over a similar time period.

Evidence of recent warming in the Arctic includes records of increasing temperatures, melting glaciers, reductions in extent and thickness of sea ice, thawing permafrost, and rising sea level. Ozone depletion in northern latitudes and the resultant changes in UV radiation have increased markedly during the past decade, with some sectors of the Arctic experiencing short-term reductions in ozone of about 20% and increases of more than 40% in incident UV radiation. Over the past 30 years, arctic sea ice extent has decreased on average by about 10%, and this change has been 20% faster over the past two decades than over the past three decades. Projections that arctic sea ice extent and seasonal duration are likely to

decrease even more rapidly in the future will lead to seasonal opening of potentially important marine transportation routes and significant changes in albedo, cloudiness, humidity, exchanges of heat and moisture, and ocean circulation. The average of the five ACIA model simulations project substantial and accelerating reductions in summertime sea ice around the entire Arctic Basin, with one model projecting an ice-free Arctic in the summer by the middle of this century.

The impacts will vary with regional differences in climate change and will depend largely on the interactions among the various changes; people's resilience or vulnerability to climate change depends on the cumulative stresses to which they are subjected as well as their capacity to adapt to these changes. Adaptation can involve changes in knowledge and how it is used, for example, using new weather prediction techniques. Arctic people have historically altered their activities in response to changing conditions; however, they increasingly indicate that the rapid rate of climate changes is limiting their capacities to adapt.

As the first effort to comprehensively examine climate change and its impacts in the arctic region, the ACIA represents the initiation of a process, rather than simply a set of reports. The ACIA brought together hundreds of scientists from around the world whose research focuses on the Arctic and incorporated the insights of indigenous peoples who have a long history of gathering knowledge in this region. Linking these different perspectives is an exciting process for both the science community and the residents of the Arctic, and it clearly has great potential to continue to improve our knowledge of climate change and its impacts.

For more information, see the ACIA website: www. acia.uaf.edu.

Atmospheric Policy Program and Kennedy School of Government, American Meteorological Society and Harvard University, 1401 Oyster Cove Drive, Grasonville, MD 21638, USA, Phone 443/994-3643, Fax 410/827-3958, global@dmv.com

The Nature, Measurement, and Modeling of Feedbacks

Judith A. Curry Georgia Institute of Technology

This talk provides some thoughts on framing the feedback issues for SEARCH and useful strategies for addressing these issues. "Feedback" is a \$10 word with a very specific meaning, but it is often used to denote a forcing (rather than feedback) or to refer to any physical process (a "feedback process"). Such inappropriate uses of "feedback" in science and implementation plans can lead to confusion, untestable hypotheses, unachievable objectives, and ineffective strategies.

The Science Plan for the U.S. Climate Change Research Program is used as a reference point for considering the issue of feedback in the context of climate. Several examples are presented in the context of SEARCH on using the concept of feedback to design observing systems, model feedbacks, and assess the impact of imperfect models with feedbacks on decision making. "Feedback" should not be used as justification for endless process studies; feedback should only be used to justify process studies that include consideration of an appropriate selection of variables that are related conceptually in a complete feedback loop. Design of a long-term monitoring network should ideally include consideration of a variety of variables that are linked in conceptual feedback loops and that can be assimilated into models for a more complete representation of the system.

To illustrate the difficulties in attempting to appropriately model feedbacks in a climate model, an example is presented that illustrates the impact of various choices in the parameterization of sea ice albedo. Climate models have a large number of degrees of freedom and multiple and interconnected feedback loops; as a result, Monte Carlo (ensemble) prediction methods are needed to provide a quantitative measure of uncertainty. Coupling of submodels that interact nonlinearly adds considerable uncertainty to the model and most likely increases the need for larger model ensembles to provide useful predictions. This implies that there is a tradeoff in computing capacity to be considered in terms of increasing model complexity and adding additional subsystems, versus the size of the ensemble. Predictions based on ensembles can, in principle, provide far more useful information to decision makers than a single simulation that might provide a completely irrelevant picture of the future. A summary is given of recommendations regarding appropriate practices to utilize the concept of feedback for SEARCH.

School of Earth and Atmospheric Sciences, Georgia Institute of Technology, ES&T Room 1168, Atlanta, GA 30332-0340, USA, Phone 404/894-3955, Fax 404/894-5638, curryja@eas.gatech.edu

How Do Arctic and Subarctic Processes Interconnect? What Have We Learned?

Robert Dickson Centre for Environment, Fisheries, and Aquaculture Science¹, **Jens Meincke** University of Hamburg²

This talk is intended both to review major points of the OSM and to stimulate discussion on the interconnected nature of arctic-subarctic change and change processes. It is based on ten main statements:

1) The climatic forcing of arctic and sub-arctic seas in recent decades has been extreme; 2) Change can be imposed on the Arctic Ocean from the Nordic Seas; 3) Localized processes on the arctic shelves can drive extensive changes in the watermasses of the Arctic Ocean and north Greenland Sea; 4) We have experienced two episodes of arctic warming in recent decades, with quite different causes; 5) Arctic change can reach south to impose change on the Nordic Seas and on the deep/abyssal Atlantic; 6) The freshwater flux from the Arctic to the north Atlantic doesn't always get through; 7) There has been a major increase in the outflux of fresh water from arctic/sub-arctic seas over the past four decades, ultimately affecting the surface, intermediate, deep, and abyssal layers of the north Atlantic; 8) Paleo records suggest that freshwater irruptions to the northwest Atlantic have been associated with rapid changes in Atlantic climate, presumed to be due to an effect on the Meridional Overturning Circulation; 9) The recent freshening of our subarctic seas may not be merely a north Atlantic event, but the strong local expression of a change in the Global Water Cycle; 10) These changes on the scale of oceans and decades have been accompanied by massive changes in the great fisheries of sub-arctic seas.

- Centre for Environment, Fisheries and Aquaculture Science, Pakefield Road, Lowestoft, Suffolk, NR33 0HT, UK, Phone +44-1502-562-244, Fax +44-1502-513-865, r.r.dickson@cefas.co.uk
- Institute of Oceanography, University of Hamburg, Troplowitzstraße 7, Hamburg, D-22529, Germany, Phone +49-40-42838-5985, meincke@ifm.uni-hamburg.de

Spatial and Temporal Modes of Variability in Arctic Summer Temperature Over the Past 500 Years

Konrad A. Hughen Woods Hole Oceanographic Institution¹, **Peter Huybers** Massachusetts Institute of Technology², PARCS High-Resolution Working Group³

Spatial arrays of high-resolution (annual-decadal) paleoclimate records from throughout the Arctic can be used to distinguish different modes of variability and trace their behavior back in time. Previous compilations of primarily annual-resolution records from varved lake sediments, tree rings, ice cores, and marine sediments provided a view of average arctic summer temperature documenting dramatic 20th-century warming that ended the Little Ice Age in the Arctic and caused dramatic retreats of glaciers, melting of permafrost and sea ice, and alteration of terrestrial ecosystems. Some evidence suggests that these changes may be linked to a rising trend in the Arctic Oscillation (AO), and that the positive trend in the AO itself may theoretically be due to greenhouse warming. Unfortunately, combining records into a single arctic average does not exploit the valuable spatial information in the arctic-wide array, and cannot shed light on past AO behavior. A new international collaboration has created a high-resolution spatial array of arctic paleotemperature records for the past ~500 years. Annually resolved archives were used wherever possible (e.g., tree rings, varved lake sediments, and annual ice layers), but sub-decadal resolution records from ice cores and high depositionrate lake sediments were included as well.

Empirical Orthogonal Function (EOF) analysis was used to characterize the spatial and temporal modes of variability contained in the proxy array. The leading modes of proxy variability all have highly significant correlations to leading modes identified in NCEP-NCAR reanalysis data, and thus are likely associated with dynamically significant processes, including: 1) a circum-arctic temperature trend with rapid 20thcentury warming; 2) the Arctic Oscillation; and 3) a Urals Trough wave number three circulation pattern. Our analyses demonstrate the ability to identify the major modern observed modes of arctic SAT variability within an array of proxy data, and indicate the feasibility of of reconstructing these modes back in time. Analysis of this compilation of high-resolution arctic proxy data will provide insight into the longterm natural background variability of the AO, as well as other dynamic systems, and place observed recent positive trends into a pre-anthropogenic context.

- Marine Chemistry and Geochemistry, Woods Hole Oceanographic Institution, 360 Woods Hole Road, Woods Hole, MA 02543, USA, Phone 508/289-3353, Fax 508/457-2193, khughen@whoi.edu
- 2. Program in Atmospheres, Oceans and Climate, Massachusetts Institute of Technology, 77 Massachusetts Avenue, Cambridge MA, 02139, USA, Phone 617/258-6910, Fax 617/233-3295, phuybers@mit.edu
- 3. www.ncdc.noaa.gov/paleo/parcs

Inter-Annual Variability in Arctic Sea Ice Thickness from Space

Seymour Laxon University College London

Knowledge of the inter-annual variability in sea ice thickness is key to understanding both recent and future changes in arctic sea ice. The significance of trends in arctic sea ice drafts over the past few decades, using data gathered by intermittent submarine cruises, can only be determined though knowledge of the natural variability in ice thickness. Predictions of future changes in ice thickness also rely on properly representing the variability in ice thickness and the factors that control it. However, in situ data on ice thickness is insufficient to verify model simulations.

Here we present a time-series of sea ice thickness derived from satellite radar altimetry. We find that ice thickness is highly variable on inter-annual timescales and is controlled almost entirely by changes in the length of the summer melt season¹. We also find that ice thickness during the past two winters has recovered to levels seen in 1993.

Centre For Polar Observation and Modelling, University College London, Pearson Building, Gower St, London, WC1E 6BT, UK, Phone +44-207-679-3932, Fax +44-207-679-7883, swl@cpom.ucl.ac.uk

¹Laxon S., Peacock, N. and Smith, D. 2003. High interannual variability of sea ice thickness in the arctic region, *Nature*, doi10.1038/nature02050.

How Does SEARCH Fit into the Larger Scheme of U.S. Climate Change Science?

James R. Mahoney National Oceanic and Atmospheric Administration

Significant focuses for evaluating climate change and variability include the high latitudes, high elevations, and transition and discontinuities zones – characteristics of the Arctic. The U.S. Climate Change Science Program (CCSP) recognizes the importance of incorporating arctic research in its quest for an improved understanding of climate change and its potential impacts.

The U.S. Global Change Research Program (USGCRP) was codified by the U.S. Congress in 1990. In June 2001, President Bush announced two new initiatives – the Climate Change Research Initiative (CCRI) and the Climate Change Technology Initiative (CCTI). In February 2002, he created a new cabinetlevel management structure, the Committee on Climate Change Science and Technology Integration, to manage federal climate change research and technology development programs. The Climate Change Science Program (CCSP) is a key element of this new management structure and was created to integrate the work of the USGCRP and the CCRI. To accomplish this integration, the CCSP has subsumed both programs, with a single interagency committee responsible for the entire range of science projects sponsored by both programs.

The CCSP integrates the federal climate science research among 13 governmental agencies and has four areas of focus:

- Science—CCSP deals with ongoing science, including long-term studies and process studies;
- Observations and data—although a part of the science component, these are kept as a separate element to increase the attention paid to the need for observations and data for long-term analyses;
- Decision support—increasing attention given to "cross-walking" between the science and stakeholder communities; and
- Communication and education—dialogue to frame problems the CCSP is addressing.

The CCSP retains responsibility for compliance with the requirements of the Global Change Research Act of 1990, including its provisions for annual reporting of findings and short-term plans, scientific reviews by the National Academy of Sciences/National Research Council, and periodic publication of a ten-year strategic plan for the program.

A draft strategic plan for the CCSP was published in November 2002 and scientific and stakeholder comments were solicited through an international workshop, a written comment period, and a National Research Council review. The revised strategic plan was published in June 2003 and is currently being reviewed by the National Academy of Sciences.

The final U.S. Climate Change Science Program (CCSP) Strategic Plan will describe a strategy for developing knowledge of variability and change in climate and related environmental and human systems. In doing so, changes in the Arctic are explored throughout. For example, the CCSP Strategic Plan will call for 21 synthesis and assessment products to be developed within two to four years, one of which will assess past climate variability and change in the Arctic and at high latitudes. This report is significant in that high latitudes are especially sensitive and may provide early indications of climate change. Several other deliverables include Arctic research as well. Furthermore, Chapter 4 of the CCSP Strategic Plan, Climate Variability and Change, will pose several key questions to be addressed regarding environmental impacts of warming in the Arctic. As such, SEARCH long-term observations, modeling, process studies, and application analyses will be major contributions to the essential improvements needed for the comprehensive understanding and response to global climate change.

United States Climate Change Science Program, National Oceanic and Atmospheric Administration, 14th Street and Constitution Avenue NW, Washington, D.C. 20230, USA, Phone 202/482-3567, Fax 202/482-6318, James.R.Mahoney@noaa.gov

SEARCH Vision and Core Hypotheses

James Morison University of Washington

The Study of Environmental Arctic Change (SEARCH) is motivated by observations indicating significant, interrelated, atmospheric, oceanic, and terrestrial changes have occurred in the Arctic in recent decades. During the early 1990s the influence of Atlantic water in the Arctic Ocean became more widespread and intense. The boundary between the eastern and western types of haloclines shifted from over the Lomonosov Ridge to roughly parallel to the Alpha and Mendeleyev ridges. The Atlantic water cores over the major ridge systems warmed. The observed shift in frontal positions corresponded with a change in sea ice drift. There has been a 3-4% per decade decrease in sea ice extent and a 43% reduction in central basin ice thickness in recent decades. Atmospheric pressure and circulation patterns changed consistent with an observed decrease in the annual mean sea level atmospheric pressure over the Arctic.

There have been changes on land as well. For example, changes in air temperature have been attended by reductions in spring snow cover. Arctic glaciers have exhibited negative mass balances, paralleling a global tendency. Various studies point to increased plant growth, increased fire frequency, and thawing and warming of permafrost. The physical changes are affecting ecosystems and society, impacting transportation, infrastructure, resource development, and food gathering. The changes appear to be part of an interrelated, panarctic complex which many of us have nicknamed Unaami (Siberian Yup'ik word for "tomorrow").

SEARCH is conceived as a broad interdisciplinary program of long-term observation, paleo and retrospective studies, analysis, and modeling with a core aim of understanding Unaami. We don't know Unaami's full extent or future course, but we think we can understand it because recent observations of the changing environment have given us new insights into how the arctic system functions. Multivariate analysis of many variables has quantified

the notion of a complex of interrelated changes. We express the insights we have already gained, and our uncertainties, by framing four core SEARCH hypotheses. These are:

Unaami is related to a spin up of the atmospheric Polar Vortex. Several modeling studies and an observed relaxation of some of the changes toward climatology with recent decreases in Polar Vortex strength tend to support this hypothesis.

Unaami is a component of climate change. Because changes in the strength of the Polar Vortex (as indicated for example by the Arctic Oscillation index) represent a fundamental mode of atmospheric variability, Unaami is likely to be tied to climate change.

Feedbacks between the ocean, the land, and the atmosphere are critical to Unaami. Such feedbacks include those within the Arctic and global effects such as changing albedo and moderation of the global ocean overturning circulation.

The physical changes of Unaami have large impacts on the arctic ecosystems and society. This certainly appears to be true for the Arctic. Given the hypothesized connections with the atmospheric circulation of the Northern Hemisphere and with global climate, the impacts are potentially much broader.

The recognition of a systematic pattern of panarctic change and the formulation of these hypotheses exemplifies a change in the way many of us think about the arctic environment, and compel us to seek a systematic program of observation, analysis, and application to understand what is happening and respond appropriately.

Polar Science Center, Applied Physics Laboratory, University of Washington, 1013 NE 40th Street, Seattle, WA 98105-6698, USA, Phone 206/543-1394, Fax 206/616-3142, morison@apl.washington.edu

SEARCH Implementation: What Is Being Done and Where Are the Gaps?

James Morison University of Washington

The Study of Environmental Arctic Change (SEARCH) has been conceived as a broad, interdisciplinary, multiscale program of long-term observations (including paleo and historical), analysis, and modeling, with a core aim of understanding the complex of significant, interrelated, pan-arctic changes that have occurred in recent decades (Unaami). This complex of changes is affecting every part of the arctic environment and is having repercussions on society.

The SEARCH Science Steering Committee (SSC), with support of the SEARCH Interagency Working Group (IWG), has the developed the *SEARCH Implementation Strategy Revision 1*, now available at http://psc.apl.washington.edu/search/index.html. It is meant to provide a more complete and specific strategy than provided in the SEARCH Science Plan. Community input has been sought through a number of workshops and community presentations. It is meant to be a living document that changes as we gain a greater understanding and improve our methods.

The Strategy includes a detailed list of activities required to address the SEARCH goals. The activities are grouped into eight activity areas:

- Arctic System Reanalysis (ASR) will assimilate data into models of various components of the arctic system to produce optimum estimates of key variables.
- Detecting and Quantifying Unaami (DQU) and Related Modes of Variability will use paleoclimate, historical, and archeological records as well as more recent observations to better define the scope of Unaami and its relation to other decadal modes of variability.
- Social and Economic Interactions (SEI) will examine the interactions of the physical and biological elements of Unaami with social and economic systems.
- Large-Scale Atmospheric Observatories (LAO) will make large-scale atmospheric observations

and include the use of several large land-based stations around the Arctic.

- Distributed Marine Observatories (DMO) will make large-scale atmospheric (surface), oceanographic, sea ice, and ecosystem observations in the marine environment.
- Distributed Terrestrial Observatories (DTO) will make large-scale atmospheric (surface), hydrological, glaciological, and ecosystem observations in the terrestrial environment.
- Linkages and Global Coupling (LGC) will use modeling and analysis to elucidate the connections between Unaami and global climate and the connections within the arctic system as they pertain to Unaami.
- Social Response (SOR) will research social and economic adaptation to climate change in the past and apply research on Unaami to economic and social concerns in the future.

Given the decline of several historically important observing systems, high priority should be given to continuing existing observational records while expanding to achieve spatial and temporal coverage consistent with the strategy. While it is recognized that new technology will improve our capability, the observational parts of the strategy (e.g., DQU, LAO, DMO, DTO) are designed to rely on the use of existing methods in a systematic way, with incremental improvement rather than requiring technical breakthroughs or unusual infrastructure.

The Arctic System Reanalysis is meant to combine observations and modeling to produce optimum estimates of important, but difficult-to-measure environmental variables such as precipitation minus evaporation or ice thickness distribution. This will involve applying data assimilation methods to parts of the arctic system where they have not been applied before. The immediate priorities for Detecting and Quantifying Unaami and Social and Economic Interactions will be to determine more clearly the scope of Unaami. The Linkages and Global Coupling activity area will examine two key hypotheses of SEARCH, that Unaami is related to global climate and that feedbacks within the arctic system are important to Unaami. To test these hypotheses, LGC will undertake analysis and modeling aimed at the various linkages within the arctic system and with global climate, areas that will build on ongoing work. The Social Response activity area will research social

and economic adaptation to climate change in the past and apply research on Unaami to economic and social concerns in the future. To do this, connections with communities and industries will be gained by establishing a system of coordinated Local and Traditional Knowledge Co-ops and Community Data Networks. Generally, the SEARCH activities should include many existing activities and add to these to provide our descendents with the understanding and long-term records they will need to deal with a changing environment.

University of Washington, 1013 NE 40th Street, Seattle, WA 98105-6698, USA, Phone 206/543-1394, Fax 206/616-3142, morison@apl.washington.edu

Responding to the Challenges and **Opportunities** of Arctic **Environmental Change**

Mark Nuttall University of Alberta

Indigenous peoples throughout the Arctic maintain a strong connection and relationship to the environment through subsistence activities such as hunting, fishing, herding, and gathering. Climate variability and weather events often greatly affect the abundance and availability of wildlife and thus the opportunity for these people to harvest and process food. This longstanding dependence of contemporary indigenous societies on subsistence activities continues not only because of important nutritional benefits, but also because of significant social importance and cultural identity.

Successful long term adaptation of arctic indigenous peoples has been possible, in part, because of their adaptive capacity, that is, their social, cultural, and economic ways of responding and adjusting to climate variation and change. Such flexibility and versatility, however, is difficult today because of different social and economic settings. Indigenous people now live in permanent communities and retain formal economies along with traditional subsistence practices. Combined with the Arctic's natural vulnerability, this magnifies the potential affects of global climate change on indigenous peoples.

Department of Anthropology, University of Alberta, 13-15 HM Tory Building, Edmonton, AB T6G2H4, Canada, Phone 780/492-0129, Fax 780/492-5273, mnuttall@ualberta.ca

Human-Environment Relations: Arctic System Synthesis: Is the Arctic Headed Toward a New State?

Jonathan Overpeck University of Arizona¹, ARCSS Committee², ARCSS Synthesis retreat participants³

The ARCSS Committee has been charged with the goal of drafting the next ARCSS Science Plan. For this reason, a process was put into place to result in a plan by the middle of 2004. There are many steps in this process, including community review. However, the first major step was to carry out an initial arctic-system synthesis.

The goal of this talk is to focus on the preliminary scientific results of the first ARCSS arctic system synthesis; this abstract provides the context. The synthesis itself was viewed as an experiment to 1) determine the value of synthesis to arctic environmental science, 2) begin uncovering the best way to carry out arctic synthesis, and 3) identify key arctic system unknowns. The synthesis was initiated during a week-long retreat of approximately twentyfive scientists (see team author list below) representing many of the major arctic-system disciplines. The format of the retreat was "adaptive," depending on the directions set by the participants. After several rounds of plenary discussion, the synthesis team decided to focus on a single big question, loosely defined as "Is the arctic system moving toward a new state, defined by significantly greater seasonally ice-free conditions?" The focus was on land ice (glaciers and ice caps), sea ice, and permafrost. Most of the retreat was then spent in a combination of long breakout-group discussions, punctuated by short plenary sessions. The focus was on defining the system and the state variables, as well as understanding the linkages between state variables (including those associated with the "ice" variables above, but also ecological, atmospheric, and human). An effort was made to identify the key feedbacks, both in terms of sign and magnitude, and also to comment on the impacts of possible future change. A consensus was reached that the arctic system is likely moving toward a new, more seasonally ice-free state in response to anthropogenic forcing, and that there are probably no large feedbacks that could prevent

this change of state from occurring in the absence of reduced forcing. Current environmental change in the Arctic seems to support the possibility of a trajectory to a new arctic-system state. Moreover, the retreat identified several possible subsystem thresholds, beyond which the anticipated change of state could be difficult to stop or reverse. It is clear that human systems feed back on the rest of the system, often in a positive feedback sense. It also appears clear that the impacts of the state change would be large beyond just human systems, and that many of the impacts would be large, negative, and, in some cases (e.g., trace-gas fluxes and sea level change), global.

The participants of the first ARCSS arctic-system synthesis retreat were nearly unanimous in their belief that the synthesis was worth their time and effort, particularly given the complete absence of programmatic discussion. The ARCSS Committee is currently working on defining the nonprogrammatic process that will hopefully lead to several peerreviewed products in 2004. It is also anticipated that the synthesis "experiment" will factor into the new ARCSS science plan, both in terms of what scientific gaps need to be filled, but also how arctic-system synthesis appears to be a powerful new approach for understanding how the system works, and how it will change in the future.

- 1. Institute for the Study of Planet Earth, University of Arizona, 715 North Park Avenue 2nd Floor, Tucson, AZ 85721, USA Phone 520/622-9065, Fax 520/792-8795, jto@u.arizona.edu
- 3. Ronald Benner, Department of Biological Sciences, University of South Carolina, 700 Sumter Street, Columbia, SC 29208, USA, Phone 803/777-9561, Fax 803/777-4002, benner@biol.sc.edu
- Eddy C. Carmack, Institute of Ocean Sciences, Department of Fisheries and Oceans (Canada), 9860 West Saanich Road, Sidney, BC V8L 4B2, Canada, Phone 250/363-6585, Fax 250/363-6746, carmacke@dfo-mpo.gc.ca
- Terry Chapin, Institute of Arctic Biology, University of Alaska Fairbanks, PO Box 757000, Fairbanks, AK 99775-7000, USA, Phone 907/474-7922, Fax 907/474-6967, terry.chapin@uaf.edu
- 3. Jennifer Francis, Institute of Marine and Coastal Sciences, Rutgers University, 74 McGruder Road, Highlands, NJ 07732, USA, Phone 732/708-1217, Fax 732/872-3088, francis@imcs.rutgers.edu

- S. Craig Gerlach, Department of Anthropology, University of Alaska Fairbanks, PO Box 757720, Fairbanks, AK 99775-7720, USA, Phone 907/474-6752, Fax 907/474-7453, ffscg@uaf.edu
- 2, 3. Lawrence C. Hamilton, Department of Sociology HSSC, University of New Hampshire, 20 College Road, Durham, NH 03824-3509, USA, Phone 603/862-1859, Fax 603/862-3558, lawrence.hamilton@unh.edu
- Larry D. Hinzman, Water and Environmental Research Center, University of Alaska Fairbanks, PO Box 755860, Fairbanks, AK 99775-5860, USA, Phone 907/474-7331, Fax 907/474-7979, ffldh@uaf.edu
- Marika Holland, Climate and Global Dynamics Division, National Center for Atmospheric Research (NCAR), PO Box 3000, Boulder, CO 80307, USA, Phone 303/497-1734, Fax 303/497-1700, mholland@ucar.edu
- Henry P. Huntington, Huntington Consulting, 23834 The Clearing Drive, Eagle River, AK 99577, USA, Phone 907/696-3564, Fax 907/696-3565, hph@alaska.net
- Jeffrey R. Key, NOAA/NESDIS, 1225 West Dayton Street, Madison, WI 53706, USA, Phone 608/263-2605, Fax 608/262-5974, jkey@ssec.wisc.edu
- Johnny Wei-Bing Lin, Department of Geophysical Sciences, University of Chicago, 5734 South Ellis Avenue, Chicago, IL 60637, USA, Phone 773/684-0995, Fax 773/702-9505, jlin@geosci.uchicago.edu
- Andrea H. Lloyd, Department of Biology, Middlebury College, Bicentennial Hall 372, Middlebury, VT 05753, USA, Phone 802/443-3165, Fax 802/443-2072, Iloyd@middlebury.edu
- Amanda Lynch, Cooperative Institute for Research in Environmental Sciences - Program in Atmospheric and Oceanic Sciences (CIRES/PAOS), University of Colorado, Campus Box 216, Boulder, CO 80309-0216, USA, Phone 303/492-5847, Fax 303/492-1149, manda@cires.colorado.edu
- 2, 3. Glen M. MacDonald, Departments of Geography and Organismic Biology, Ecology, and Evolution, University of California Los Angeles, 405 Hilgard Avenue, Los Angeles, CA 90095-1524, USA, Phone 310/825-2568, Fax 310/206-5976, macdonal@geog.ucla.edu
- Joe McFadden, Department of Ecology, Evolution, and Behavior, University of Minnesota, 100 Ecology Building - 1987 Upper Buford Circle, St. Paul, MN 55108, USA, Phone 612/624-7238 or, 625-5700, Fax 612/624-6777, mcfadden@umn.edu
- Richard E. Moritz, Polar Science Center Applied Physics Laboratory, University of Washington, 1013 NE 40th Street, Seattle, WA 98105-6698, USA, Phone 206/543-8023, Fax 206/616-3142, dickm@apl.washington.edu

- Craig Nicolson, Department of Natural Resources Conservation, University of Massachusetts, 160 Holdsworth Way, Amherst, MA 01003-4210, USA, Phone 413/545-3154, Fax 413/545-4358, craign@forwild.umass.edu
- David Noone, California Institute of Technology, Division of Geological and Planetary Sciences, Mail Stop 170-25, Pasadena, CA 91125, USA, Phone 626/395-6982, dcn@caltech.edu
- S. Don Perovich, Cold Regions Research and Engineering Laboratory (CRREL), 72 Lyme Road, Hanover, NH 03755-1290, USA, Phone 603/646-4255, Fax 603/646-4644, perovich@crrel.usace.army.mil
- Terry D. Prowse, Department of Geography NWRI, University of Victoria, PO Box 3050, Victoria, BC V8W 3P5, Canada, Phone 250/472-5169, Fax 250/472-5167, terry.prowse@ec.gc.ca
- Peter Schlosser, Lamont-Doherty Earth Observatory, Columbia University, PO Box 1000, 61 Route 9W, Palisades, NY 10964-8000, USA, Phone 845/365-8707, Fax 845/365-8155, peters@ldeo.columbia.edu
- S. Mark C. Serreze, Cooperative Institute for Research in Environmental Sciences - NSIDC, University of Colorado, Campus Box 449, Boulder, CO 80309-0449, USA, Phone 303/492-2963, Fax 303/492-2468, serreze@kryos.colorado.edu
- 3. Matthew Sturm, Cold Regions Research and Engineering Laboratory, PO Box 35170, Fort Wainwright, AK 99703-0170, USA, Phone 907/353-5183, Fax 907/353-5142, msturm@crrel.usace.army.mil
- Neil R. Swanberg, Office of Polar Programs, National Science Foundation, 4201 Wilson Boulevard Room 755 S, Arlington, VA 22230, USA, Phone 703/292-8029, Fax 703/292-9081, nswanber@nsf.gov
- S. Charles Vörösmarty, Water Systems Analysis Group, University of New Hampshire, 39 College Road - Morse Hall, Durham, NH 03824-3525, USA, Phone 603/862-0850, Fax 603/862-0587, charles.vorosmarty@unh.edu
- 2. John Weatherly, Snow and Ice Division, Cold Regions Research and Engineering Laboratory, 72 Lyme Road, Hanover, NH 03755-1290, USA, Phone 603/646-4741, Fax 603/646-4644, weather@crrel.usace.army.mil
- Robert S. Webb, National Geophysical Data Center (NGDC), NOAA/OAR/Climate Diagnostics Center, 325 Broadway, Boulder, CO 80305-3328, USA, Phone 303/497-6967, Fax 303/497-7013, robert.s.webb@noaa.gov

Regional View: Perceptions and Concerns About Change

Caleb Pungowiyi Robert Aqqaluk Newlin Sr. Memorial Trust

In recent years, Alaska Natives in communities along the coast of the northern Bering and Chukchi Seas have observed substantial environmental changes. Residents in these communities intuitively expect these variances to eventually go back to normal; instead, however, these occurrences are becoming usual. This trend has completely altered residents' expectations concerning natural cycles and has negatively affected the quality of life for people who live a subsistence lifestyle and depend on wildlife resources. Indigenous observations of environmental changes include:

- Ice thickness and strength is decreasing. The number of accidents and deaths that occur from people falling through the ice has increased because they expect it to be thicker.
- Caribou migration is later due to warmer temperatures. In 2003, the migration was three weeks late and there were fewer animals in traditional migration routes. As a result, communities that depend on the herd must adjust their hunting habits accordingly.
- Low snowfall during the winter has changed breakup and the spring melt resulting in less ice scouring of river banks, which results in fewer young willows, and, ultimately, a decline in moose population. This created a hardship for residents that depend the animals for meat.

The strength and duration of these climate changes are also a concern. The impacts that environmental change will have on indigenous communities and their way of life have yet to be measured. Influences on the ecosystem, as well as the affected communities, need to be taken into consideration by scientists, game managers, and policy makers.

Robert Aqqaluk Newlin Sr. Memorial Trust, PO Box 509, Kotzebue, AK 99752, USA, Phone 907/442-1611, Fax 907/442-2289, caleb.pungowiyi@nana-reg.com

Arctic Climate Simulations by Coupled Models

Annette Rinke Alfred Wegener Institute for Polar and Marine Research¹, **Klaus Dethloff** Alfred Wegener Institute for Polar and Marine Research²

The global coupled models differ significantly with respect to both magnitude and distribution of future changes predicted for the Arctic. An approach of model hierarchy and model ensembles is a powerful instrument for addressing the arctic climate and its variability. First, the performance of global coupled models is presented. Inappropriate parameterization of arctic processes and a coarse resolution are still the disadvantages of the global coupled models. An alternative approach is the regional climate modeling. The performance of atmospheric regional models is presented. First results of the Arctic Regional Climate Model Intercomparison Project are presented. The development of coupled regional models is still under way. Considering the pan-arctic domain, so far, only two models were applied for case studies. These results highlight the need for a deeper understanding of the atmosphere-ocean-sea ice interactions on the regional scale.

- 1. Alfred Wegener Institute for Polar and Marine Research, Telegrafenberg A43, Potsdam, 14473, Germany, Phone +49-331-288-2130, Fax +49-331-288-2178, arinke@awi-potsdam.de
- Alfred Wegener Institute for Polar and Marine Research, Telegrafenberg A43, Potsdam, 14473, Germany, Phone +49-331-288-2104, Fax +49-331-288-2178, dethloff@awi-potsdam.de

Was Sea Ice Quite Thin in the 1990s? Yes.

D. Andrew Rothrock University of Washington

Submarine observations of sea ice draft from 1987 to 1996 show a decrease of about one meter over the eleven-year span. These data are digitally recorded by U.S. Navy submarines in a central (essentially the deep-water) half of the Arctic Ocean. All numbers here pertain to ice draft, which is about 0.89 of ice thickness. A comparison of average drafts over entire cruises with those from our sea ice model shows good agreement in the temporal change, with an rms discrepancy of 0.3 m. The spatial variation within cruises shows greater rms discrepancy—about 0.7 m, with modeled ice thicker than observed ice in the Beaufort Sea area and thinner near the North Pole.

We have reviewed papers in the literature of modeled inter-annual variations in thickness or ice volume. All models agree that thickness decreased by between 0.6 and 0.8 m from 1987 to 1996, but they tend to differ in their simulations of the 1950s to 1970s. Our model shows this decline in thickness in the 1990s over most of the Arctic Ocean; there is almost no offsetting increase near the Canadian Archipelago.

A regression analysis of these submarine draft data shows that about three quarters of the variance can be explained by three variants: an annual cycle with an amplitude of 1.1 m, a linear spatial gradient from the East Siberian Sea to Greenland of 0.8 m per thousand kilometers, and a downward trend of 0.07 m per year. This is perhaps the most satisfying method for isolating and estimating a trend from data of different cruise tracks in different seasons and different years.

Historical submarine ice-draft data can shed light on the records back to 1958. We show an inventory of all the submarine cruises for which draft data exist and are being processed and declassified.

Polar Science Center - Applied Physics Laboratory, University of Washington, Seattle, WA 98105, USA, Phone 206/685-2262, Fax 206/616-3142, rothrock@apl.washington.edu

Inter-annual Variations of Polar Climate: Relationships to Annual Modes

Murry Salby University of Colorado

The atmospheric circulation varies from one year to the next, involving time scales of a couple of years, as well as secular changes that operate coherently over decades. These inter-annual changes are pronounced over the polar caps. They are represented in the socalled annular modes, which derive from the leading EOF of sea level pressure: the Northern Annular Mode (NAM) and Southern Annular Mode (SAM). Related to the Arctic Oscillation, and its counterpart over the Antarctic, the NAM and SAM describe variability that operates coherently from stratospheric levels down into the troposphere.

I will present an overview of annular modes, along with their involvement in intra-seasonal changes and long-term trends. Such behavior will be shown to bear a close relationship to changes of the residual mean circulation of the stratosphere. Comprised of downwelling over the winter pole and upwelling that compensates it at subpolar latitudes, the residual circulation is coupled to the troposphere through mass continuity. It is forced by momentum that is transmitted upward from the troposphere by planetary waves. Changes operating coherently with the residual circulation have the same basic structure as the NAM and SAM. They reflect changes over the Arctic, as well as coherent changes in the storm tracks. Such changes account for nearly all of the interannual variance of arctic temperature, even during unusually cold winters. A similar conclusion holds for wintertime ozone, which, like temperature, is regulated by the residual circulation.

Program in Atmospheric and Oceanic Sciences, University of Colorado, UCB 311, Boulder, CO 80309, USA, mls@icarus.colorado.edu

Natural and Anthropogenic Drivers of Arctic Environmental Change

Gavin A. Schmidt Columbia University

Changes to the composition of the atmosphere either from trace gases or aerosols affect the radiation budget globally and in the Arctic. Some of the changes are natural (solar variability, volcanic aerosols) while some are anthropogenic (greenhouse gases [CO₂, CH, etc.], sulfate aerosols, etc.). The radiative forcing of climate from each of these changes is discussed. Model simulations using these forcings as a function of time do well in estimating the rate of change of surface, tropospheric and stratospheric temperatures, as well as the decline in sea ice extent seen over the past 50 years. However, the Arctic may be uniquely sensitive to particular forcings, in particular, black carbon aerosols. These aerosols within snow have the potential to significantly lower snow albedo, and thus have an effect in high latitudes over and above their impact on atmospheric absorption. We also discuss the possibility that arctic climate can be forced dynamically by shifts in atmospheric circulation induced by radiative forcings acting predominantly at lower latitudes.

NASA Goddard Institute for Space Studies, Center for Climate Systems Research, Columbia University, 2880 Broadway, New York, NY 10025, USA, Phone 212/678-5627, gschmidt@giss.nasa.gov

Drivers and Causes of Arctic Environmental Change

Mark C. Serreze University of Colorado

Of the various environmental changes that have been observed over northern high latitudes in recent decades, the most obvious are pronounced rises in winter and spring surface-air temperature over subarctic land areas, reductions in sea ice extent and thickness, and warming and increased areal extent of the Arctic Ocean's Atlantic layer. Other studies point to increased river discharge, regional changes in precipitation, warming of soils and permafrost, increased shrubbiness, and altered cloud cover. For many of these changes, there is overwhelming evidence of strong links with increasing dominance of the positive phases of the Arctic Oscillation (AO) and North Atlantic Oscillation (NAO). The AO/NAO are natural modes of atmospheric variability, and there is debate as to whether they are separate phenomena. Some modeling studies point to the recent AO/ NAO trend as a reflection of inter-decadal climate variability. Other studies lend credence to the view that it is unusual and may be a response to changes in greenhouse gases.

Although the AO/NAO provides a useful coordinating framework, linkages with many aspects of change appear to be complex, indirect, or weak. For example, AO/NAO links with precipitation and net precipitation over the major Eurasian watersheds that could help explain changes in annual river discharge are not especially strong. Part of the problem may be the inherent difficulty in accurately measuring precipitation. There have been notable increases in winter discharge from the Yenisey and Lena. There is some evidence of a link with changes in ground ice and active-layer depth. On the other hand, recent work has shown that the direct human effects of diversions and impoundments are significant. While there is a demonstrated relationship between the winter AO and subsequent summer sea ice conditions, variability in the summer circulation is also important. A good case study is provided by the record low sea ice conditions observed in 2002. Some changes, such as in cloud cover, are puzzling. It appears that while arctic cloud

cover has decreased during winter, it has increased during summer.

Cooperative Institute for Research in Environmental Sciences, University of Colorado, Campus Box 449, Boulder, CO, 80309-0449, USA, Phone 303/492-2963, Fax 303/492-2468, serreze@kryos.colorado.edu

The Freshwater Cycle and its Role in the Pan-Arctic System: Contributions from the NSF-Freshwater Initiative

Charles J. Vörösmarty University of New Hampshire

There is extensive and mounting evidence that the contemporary environment of the high north is changing and doing so over a broad, panarctic domain. Water is central to the functioning of the climate, hydrology, heat balance, biology and biogeochemistry of the Arctic and is thus of critical importance to human society. Thus, arctic environmental change must necessarily encompass changes to the hydrology of the region. Productivity, carbon balance, energy balance—in particular evapotranspiration—and hence runoff, are all coupled closely and will be affected by the combined changes in temperature and precipitation.

Over decadal time scales the stature and relative abundance of plants may be changing as well, producing new patterns of feedback to the climate system by altering regional-to-global scale energy and carbon balances. Increases in freshwater transport to the Arctic Ocean are now clearly documented and may at some point reduce the formation of North Atlantic Deep Water, resulting in a cooling in the North Atlantic region. These changes have enormous biogeophysical consequences that in turn make them critical to society and sound policy-making.

NSF recently created the Pan-Arctic Communitywide Hydrological Analysis and Monitoring Program (Arctic-CHAMP), whose mission is to seek a better understanding of arctic hydrology and the natural linkages of hydrology with closely related atmospheric, terrestrial, and oceanic processes and cycles. An allied effort, the Arctic Freshwater Initiative (FWI), represents one of NSF's contributions to the SEARCH initiative. FWI, whose synthesis activities are being coordinated through Arctic-CHAMP, brings together atmospheric, terrestrial, and oceanic researchers to study the sources and fates of variations in the pan-arctic freshwater cycle. A review of the status of these programs and how they are contributing toward a better articulation of arctic environmental change through SEARCH will be offered.

Complex Systems Research Center, University of New Hampshire, Morse Hall, 39 College Road, Durham, NH 03824, USA, Phone 603/862-0850, Fax 603/862-0188, charles.vorosmarty@unh.edu

Inuit and Climate Change: Influencing the Global Agenda

Sheila Watt-Cloutier Inuit Circumpolar Conference

Models of global climate change project particularly severe impacts in high latitudes—the homeland of Inuit and other indigenous peoples. The draft Arctic Climate Impact Assessment (ACIA) being prepared under the eight-nation Arctic Council will be presented to ministers of foreign affairs in September 2004. Prepared with the full co-operation of six indigenous peoples' organizations—"permanent participants"—in the council, the assessment is likely to conclude that marine mammals will have substantial difficulty adapting to the impacts of climate change. So will Inuit.

When discussing globally the impacts of climate change in the Arctic we need to put a human face to the issue. It is of central importance that the ACIA be used to promote substantial reduction in emission of greenhouse gases that contribute to global climate change, and that indigenous peoples and all northerners have the tools, budgets, institutions, and other resources needed if they are to adapt to the inevitable. The Inuit Circumpolar Conference is committed to using the ACIA to promote policy responses that will protect the ways of life of Inuit.

Inuit Circumpolar Conference, 170 Laurier Avenue West, Suite 504, Ottawa, ON K1P5V5, Canada, Phone 867/979-4661, Fax 867/979-4662, icccan@baffin.ca

18

CHANGES ON LAND: PRESENTATIONS

The Response of the Alaskan Boreal Forest to a Warming Climate

Valerie A. Barber University of Alaska Fairbanks¹, **Glenn P. Juday** University of Alaska Fairbanks², **Martin Wilmking** University of Alaska Fairbanks³

The Alaska boreal forest is one of the largest forest regions in the U.S., is largely free of human disturbance, and has experienced a major climate warming since the 1970s. In Alaska, black sprucedominated stands are the dominant forest-cover type, making up about 55% of the boreal forest, followed by white spruce at about 25%, and birch-dominated stands at 14%. Tree disks and cores from black and white spruce and birch were collected throughout interior Alaska to determine climate sensitivity and potential for carbon credits and storage. We also include information from white spruce cores collected in the Brooks and Alaska Ranges. Interior Alaskan low-elevation upland white spruce show a consistent negative radial growth response to summer temperature, but black spruce and birch show varied responses. Growth of different populations of black spruce is correlated with several different climate factors, and the relationships are statistically strong enough that excellent predictive relationships can be developed. Growth of slope and ridgetop black spruce is negatively related to early and late summer temperatures at Fairbanks; the trees grow best in cool summers and least in warm summers. Growth of valley-bottom black spruce on permafrost is either positive to winter temperature or negative to early spring (April) temperature. Growth of black spruce on Tanana Valley surfaces near Fairbanks responds positively to midwinter temperatures. Radial growth of birch on south-facing slopes near Fairbanks is highly negatively correlated with summer temperature. Growth of older birch on an east-facing slope in Bonanza Creek LTER is positively correlated with individual summer months over a three-year period. Future growth of boreal tree species, derived from these empirical relationships with past temperature, have been developed for five GCM scenarios including the Canadian Climate Center and Hadley Center models. Model results for monthly

variables for the Fairbanks grid cell for 2001–2099 were calibrated from the 1990–2000 period of overlap. Although all models produced increasing warmth, some failed to reproduce variability consistent with recorded data, and some produced systematic divergence in seasonal temperatures not present in the recorded data. The models produce climates indicating that some populations of at least two of the tree species would not survive, because rates of growth would approach zero within 70–100 years.

- 1. Forest Sciences, University of Alaska Fairbanks, PO Box 7200, Fairbanks, AK, 99775-7200, USA, Phone 907/474-6794, Fax 907/474-6184, ffvab@uaf.edu
- Forest Sciences, University of Alaska Fairbanks, PO Box 7200, Fairbanks, AK, 99775-7200, USA, Phone 907/474-6717, Fax 907-474-7439, g.juday@uaf.edu
- Forest Sciences, University of Alaska Fairbanks, PO Box 7200, Fairbanks, AK, 99775-7200, USA, Phone 907/474-7471, ftmw@uaf.edu

GTN-P Monitoring Network: Detection of a 3 K Permafrost Warming In Northern Alaska During the 1990s

Gary D. Clow U.S. Geological Survey¹, **Frank E. Urban** U.S. Geological Survey²

The GCOS steering committee recently (1999) approved the development of a globally comprehensive permafrost network to detect temporal changes in the solid-earth component of the cryosphere. The International Permafrost Association (IPA) immediately took responsibility for managing and implementing the Global Terrestrial Network for Permafrost (GTN-P), as part of the Global Terrestrial Observing System (GTOS). GTN-P has two primary observational components: 1) the permafrost's active-layer, and 2) the thermal state of the underlying permafrost. Active-layer monitoring is generally accomplished using automated surface instrumentation while the thermal state of deeper permafrost is determined through periodic temperature measurements in boreholes. Thirteen countries are currently involved in this effort.

In this paper, we focus on the portion of the GTN-P network contributed by the U.S. Department of the Interior. DOI participates in both aspects of GTN-P with active-layer monitoring stations spanning northern Alaska and a 21-element deep borehole array in the National Petroleum Reserve Alaska (NPRA). The first stations in the active-layer network were installed during 1998. Although the records from the AL network are still too short to identify trends, anomalous periods can already be identified. The AL network records also provide a basis for understanding signals detected in the deep borehole array. The DOI/GTN-P borehole array is the largest array of deep boreholes in the world currently available for monitoring the thermal state of deep permafrost. Periodic temperature measurements in the boreholes began in the late 1970s, soon after the array was drilled. Near-surface temperature fluctuations across the array were generally small during the 1980s, except for a short cold period during 1983-84. The situation changed dramatically during the 1990s.

Beginning in 1989, coincident with a large change in the Northern Hemisphere Annular Mode (NAM), temperatures began warming across the array. By 2002, near-surface permafrost temperatures had warmed an average of 3 K (mean-annual) across the array relative to 1989; during this period, permafrost temperatures along the coast warmed 1-2 K while those at some interior sites had warmed 4–5 K. Records from the active-layer network (beginning 1998) show a strong sensitivity of permafrost temperatures to the thickness and duration of the seasonal snowpack. At this point, it is unclear how much of the warming detected in the boreholes during the 1990s was due to air temperature changes and how much is due to changes in the seasonal snowpack. Comparison with other records may provide the answer.

- 1. Earth Surface Dynamics, U.S. Geological Survey, Denver Federal Center, Box 25046, MS980, Lakewood, CO 80225, USA, Phone 303/236-5509, Fax 303/236-5349, clow@usgs.gov
- Earth Surface Dynamics, U.S. Geological Survey, Denver Federal Center, Box 25046, MS980, Lakewood, CO 80225, USA, Phone 303/236-5509, Fax 303/236-5349, furban@usgs.gov

Atmosphere-Ocean Teleconnections and Alaskan Forest Fires

Paul A. Duffy University of Alaska¹, **John E. Walsh** University of Illinois at Urbana-Champaign², **Daniel H. Mann** University of Alaska³, **Scott Rupp** University of Alaska⁴

The boreal forest is a huge biome that contains large stores of carbon. Most aspects of ecosystem dynamics in the boreal forest are controlled by wild fires, but the drivers of the fire regime are poorly understood. Some researchers suggest that the fire regime is modulated by the vegetation in the course of decade-scale cycles of secondary succession, and at millennial time scales by changes in tree species abundances. Others think regional climate is the dominant driver of the fire regime. Here we use a multiple linear regression model to quantify relationships between climatic variables and the annual area burned in Alaska over the past fifty years. The seasonality of the circulationfire linkage is addressed through a systematic evaluation of the East Pacific teleconnection field keyed to an annual fire index. The impacts of oceanatmosphere interactions are examined through the use of equatorial sea surface temperatures as explanatory variables in the regression model. Six explanatory variables and an interaction term collectively explain over 80% of the variability in the natural logarithm of the number of hectares burned annually in Alaska from A.D. 1952 to 2002. Results reveal that tropical sea surface temperatures and the East Pacific teleconnection (EPT) exert an influence on short-term climate and weather in Alaska. Strong positive phases of the EPT are associated with upper airflow that is more meridional in nature. This meridional flow is conducive to the development of mid-troposphere anomalies that affect short-term weather and fire behavior. Negative phases of the EPT are associated with strengthened westerlies in the eastern North Pacific as a consequence of a more zonal upper airflow. The shift in sign of the teleconnection over a period of several months exerts a significant signal on both temperature and precipitation during the spring and summer in Interior Alaska, while SST anomalies exert an influence on snow pack development through

influences on October and November precipitation. These results suggest that climate is an important driver of the fire regime in the boreal forest; however, there is more to fire regime than the number of hectares burned. Lacustrine records of charcoal and observations on the interactions between fuel type and fire behavior all suggest that there are important biological feedbacks involved. We are currently exploring the rich behavior that results when climate drivers are linked to vegetation dynamics in a landscape-scale model of ecosystem dynamics.

- 1. Department of Forest Sciences, University of Alaska, PO Box 757200, Fairbanks, AK 99775, USA, Phone 907/474-7535, paul.duffy@uaf.edu
- Department of Atmospheric Sciences, University of Illinois at Urbana-Champaign, Urbana, IL 61801, USA, jwalsh@seas.marine.usf.edu
- 3. Institute of Arctic Biology, University of Alaska, PO Box 757000, Fairbanks, AK 99775, USA, Phone 907/455-7188, Fax 907/474-7640, dmann@mosquitonet.com
- Department of Forest Science, University of Alaska, PO Box 757200, Fairbanks, AK, 99775, USA, Phone 907/474-7535, Fax 907/474-6184, srupp@lter.uaf.edu

The Contribution of Alaska's Glaciers to Global Sea Level Rise

Keith Echelmeyer University of Alaska Fairbanks¹, William Harrison University of Alaska Fairbanks², Craig Lingle University of Alaska Fairbanks³, Martin Truffer University of Alaska Fairbanks⁴, Anthony Arendt University of Alaska Fairbanks⁵, Virginia Valentine University of Alaska Fairbanks⁶, Sandra Zirnheld University of Alaska Fairbanks

Student Poster

We have used laser altimetry to measure surface profiles of almost one hundred glaciers in Alaska and northwestern Canada. To date, seventy-two of these glacier profiles have been compared to USGS maps from the 1950s to calculate volume changes. The measured glaciers were grouped into seven regions, and volume changes extrapolated to all glaciers in these regions. All of the glacierized areas of Alaska are accounted for in the extrapolation. Data reduced so far show an average thickness change of -0.5 m a⁻¹, or 0.14 \pm 0.04 mm a⁻¹ sea level equivalent for the period from the 1950s to mid 1990s. Repeat profiles of forty-eight glaciers between the mid-1990s and 2000-01 suggest that the thinning rate has almost doubled in recent years. Our estimates represent the largest glaciological contribution to sea level rise yet measured.

Preliminary work on the effect of climate change on glacier mass balance shows that measured glacier changes can be explained by a summer warming of about 0.7° C, a value slightly greater than the observed temperature change of 0.4° C. We will discuss ways in which we are working to improve the definition of regions used in this study, the extrapolation from single glaciers to entire regions, and the extrapolation of thickness change along one or a few profiles to an entire glacier. We will also discuss "abnormal" glaciers, such as surging and tidewater glaciers, and remnant ice fields. Many tidewater glaciers have undergone rapid retreats in the past century, at a rate that is not typical for terrestrial glaciers of the same region. On the other hand, there are a few advancing tidewater glaciers surrounded by terrestrial glaciers with strongly negative mass balances.

- Geophysical Institute, University of Alaska Fairbanks, PO Box 757320, Fairbanks, AK 99775-7320, USA, Phone 907/474-5359, Fax 907/474-7290, truffer@gi.alaska.edu
- Geophysical Institute, University of Alaska Fairbanks, PO Box 757320, Fairbanks, AK 99775-7320, USA, Phone 907/474-7706, Fax 907/474-7125, harrison@gi.alaska.edu
- Geophysical Institute, University of Alaska Fairbanks, PO Box 757320, Fairbanks, AK 99775-7320, USA, Phone 907/474-7679, Fax 907/474-7290, craig.lingle@asf.alaska.edu
- Geophysical Institute, University of Alaska Fairbanks, PO Box 757320, Fairbanks, AK 99775-7320, USA, Phone 907/474-5359, Fax 907/474-7290, truffer@gi.alaska.edu
- Geophysical Institute, University of Alaska Fairbanks, PO Box 757320, Fairbanks, AK 99775-7320, USA, Phone 907/474-7146, Fax 907/474-7290, anthony.arendt@gi.alaska.edu
- Geophysical Institute, University of Alaska Fairbanks, PO Box 757320, Fairbanks, AK 99775-7320, USA, Phone 907/474-7455, Fax 907/474-7290, by@gi.alaska.edu
- Geophysical Institute, University of Alaska Fairbanks, PO Box 757320, Fairbanks, AK 99775-7320, USA, Phone 907/474-7455, Fax 907/474-7290, slz2gi.alaska.edu

Arctic Change: Humans as Passengers and Drivers

Bruce Forbes University of Lapland

Key science questions for SEARCH include: 1) are humans merely affected by arctic change (passengers), or are we also causing it (drivers)?; 2) at what point do climate and environmental change issues become as important to the public as other socio-economic issues—like health and unemployment—that often dominate in the media?; 3) in addition to indigenous populations and subsistence or mixed economies, there are other human groups (e.g., tourists, nonnative residents) and economies (e.g., heavy industry) that can serve as passengers and/or drivers. How should we think about these different groups? Will the effects on each of them be the same?

In terms of linking the natural, physical, and social sciences to answer these questions, we need to carefully address scale issues and, in particular, the patterns of recently observed ecological and social impacts. Just as not all sectors of the Arctic are currently experiencing a warming trend, there is a geography of anthropogenic drivers such as intensive and extensive land use. We now know that small-scale, low-intensity disturbances can be significant if they accumulate in space and time to achieve relevance at the regional scale. As startling as some of the reported ecosystem changes are, for many indigenous groups in northern Russia they pale next to the social and economic upheaval that has taken place since the collapse of the Soviet Union. The rapid and unfettered industrial development of the Russian Arctic contrasts with the more stringently regulated approach in North America.

In order to better characterize the effects of recent trends in high-latitude climate, it is necessary to understand not only the burgeoning raft of quantitative data on biophysical parameters, but also the arguably diminishing pool of traditional ecological or local knowledge. Qualitative data based on participatory approaches to research derive from a time slice of the past 30–50+ years, within the lifetime of active or retired people who have lived on the land and sea full-time or seasonally. Intimate ecological knowledge is not a universal among all northern peoples, just as not all SEARCH research questions may necessitate, or benefit from, stakeholder involvement. SEARCH can and should serve to enhance the dialogue between biophysical scientists, social scientists, and local stakeholders. Local knowledge in regions characterized by more widespread forms of land use can perhaps help to partition the effects of climate change from effects wrought by natural or managed shifts in the abundance and density of living resources.

Arctic Centre, University of Lapland, PO Box 122, Rovaniemi, FIN-96101, Finland, Phone 35-816-341-2710, Fax 35-816-341-2777, Bruce.Forbes@urova.fi

Historical Changes in Seasonal Freeze and Thaw Depths in Russia

Oliver W. Frauenfeld University of Colorado¹, **Tingjun Zhang** University of Colorado², **Roger G. Barry** University of Colorado³, **David Gilichinsky** Russian Academy of Sciences⁴

Seasonal freezing and thawing processes in cold regions play an exceedingly important role in ecosystem diversity, productivity, and the arctic hydrological system in general. Furthermore, longterm changes in seasonal freeze and thaw depths are important indicators of climate change. Only sparse observational historical measurements of seasonal freeze and thaw depths are available in permafrost and seasonally frozen ground regions. However, soil temperature data are more readily and widely measured.

Using mean monthly soil temperature data for 240 stations located throughout Russia for 1930–90, we have devised an interpolation method that determines the depth of the 0°C isotherm based on soil temperature data measured at various depths: 0.2 m, 0.4 m, 0.6 m, 0.8 m, 1.2 m, 1.6 m, 2.0 m, 2.4 m, and 3.2 m. This simple methodology works remarkably well and the relationship between the available measured annual maximum freeze and thaw depths and our interpolated values is almost perfectly 1:1, with a correlation coefficient (Pearson's R) greater than 0.97. Having verified the reliability of the interpolation methodology we are subsequently able to work with a greatly improved sample size of stations.

A comprehensive evaluation of these new data's long-term trends in Russia indicates that, in permafrost regions, active layer depths have been steadily increasing. In the period 1956–90, during which time sample sizes are large enough for statistical analysis, the active layer exhibited a statistically significant deepening by approximately 11 cm. The changes in the seasonally frozen ground areas are even greater—the depth of the freezing layer has exhibited a statistically significant decrease, resulting in 33 cm less frozen ground in 1990 than in 1956. In general these changes indicate that, as temperatures have been increasing globally in recent decades, permafrost is thawing to a greater depth during the warm season while less of the ground is freezing during the cold season. Potential direct consequences of these trends are increased river runoff and changes in discharge throughout the Russian Arctic drainage basin.

- 1. National Snow and Ice Data Center/CIRES, University of Colorado, 449 UCB, Boulder, CO 80309-0449, USA, Phone 303/735-0247, Fax 303/492-2468, oliverf@kryos.colorado.edu
- National Snow and Ice Data Center/CIRES, University of Colorado, 449 UCB, Boulder, CO 80309-0449, USA, Phone 303/492-5236, Fax 303/492-2468, tzhang@nsidc.org
- National Snow and Ice Data Center/CIRES, University of Colorado, 449 UCB, Boulder, CO 80309-0449, USA, Phone 303/492-5488, Fax 303/492-2468, rbarry@kryos.colorado.edu
- Soil Cryology Laboratory, Institute of Physico-Chemical and Biological Problems in Soil Sciences, Russian Academy of Sciences, Pushchino, Moscow Region, 142290, Russia, Phone (0967) 732604, Fax (0967) 790595, gilichin@issp.serpukhov.su

these changes indicate that, as temperatures have been **Effects of Climate Change on** increasing globally in recent decades, permafrost is **Tundra Ecosystems**

Greg H. Henry University of British Columbia¹, **Philip A. Wookey** University of Uppsala²

Evidence of anthropogenically enhanced climate change continues to accumulate from polar regions. Responses of tundra ecosystems to the changes have shown strong variation at local to regional scales. For example, shrub cover has increased in parts of the Alaskan tundra and taiga, and increases in shrub cover have also been noted in experimental warming plots throughout the tundra biome, although large areas of high-arctic tundra have shown little change. Such a major change in the dominant functional group of these ecosystems (from low herbaceous to taller woody species) has important implications for feedbacks within the systems and to the atmosphere. Warming will cause changes in the carbon balance of tundra and taiga, which hold 25% of the soil carbon of global terrestrial ecosystems. However, trajectories of these changes are largely unknown for most northern systems and differ because of initial conditions of the carbon and nutrient economy.

While a considerable amount of experimental research has been conducted in tundra ecosystems to unravel the complex effects of environmental change on structure and function, much of the research has been spatially and temporally restricted. Processes and components respond to environmental changes at different rates: metabolic processes such as photosynthesis and respiration may respond in seconds to hours; allocation of nutrients and carbon within individual organisms may take hours to weeks; while changes in genetics and the abundance and diversity of organisms may take decades to centuries. Adding to this temporal complexity is the variation in ecosystem structure across gradients at local (e.g., moisture) to regional (e.g., latitude) scales. For example, we would expect important differences in species' responses to warming in open high-arctic environments, where conditions would be ameliorated, relative to their southern limits, and where increases in competition could result in negative responses. Clearly, there are no experimental approaches that can incorporate all of these temporal and spatial scales appropriately. Ecosystem models can provide tools to investigate potential effects of environmental change that incorporate processes at most scales, although the models themselves are based on the limitations of observational and experimental studies.

Some of the limitations can be overcome by conducting experimental studies along environmental gradients where the long-term adjustments to processes with slow time-constants can be compared across ecosystem types. In addition, maintaining these studies over sufficient time periods to allow for adjustment in ecosystem conditions greatly increases the value of the results. These approaches are incorporated in the International Tundra Experiment (ITEX), where similar environmental manipulations have been maintained for >10 years at sites throughout the circumarctic and in alpine tundra. Measurements of responses at the individual to ecosystem level have confirmed observations of change in northern Alaska, but have also pointed to regional differences in responses. Continued long-term research using coordinated networks such as ITEX will help to ensure that we capture important temporal and spatial variations in tundra ecosystem responses to climate variability and change. This will also help to improve modelling efforts to predict future response.

- Department of Geography, University of British Columbia, 1984 West Mall, Vancouver, BC, V6T 1Z2, Canada, Phone 604-822-2985, Fax 604-822-6150, ghenry@geog.ubc.ca
- Department of Earth Sciences, University of Uppsala, Uppsala, SE-752 36, Sweden, Phone 46-18-471-2521, philip_andrew.wookey@natgeog.uu.se

Terrestrial Changes in Polar Regions: Evidence, Attribution, and Implications

Larry D. Hinzman University of Alaska Fairbanks

The effects of a warming climate on the terrestrial regions of the Arctic are already becoming apparent; some subsequent impacts are also becoming evident. It is expected that the effects and consequences of a warming climate will become even more evident within the next ten to fifty years. These changes will affect the Arctic Basin through impacts on regional weather, oceanic circulation patterns, salinity and temperature gradients, sea ice formation, and water properties. It is difficult to quantify the long-term effects of a changing climate, but it is possible to envision many of the changes that we should expect.

The broadest impacts to the terrestrial arctic regions will result through consequent effects of changing permafrost structure and extent. As the climate differentially warms in summer and winter, the permafrost will become warmer, the active layer (the layer of soil above the permafrost that annually experiences freeze and thaw) will become thicker, the lower boundary of permafrost will become shallower, and permafrost extent will decrease in area. These simple structural changes will affect every aspect of the surface water and energy balances. As the active layer thickens, there is greater storage capacity for soil moisture and greater lags and decays are introduced into the hydrologic response times to precipitation. When the frozen ground is very close to the surface, the stream and river discharge peaks are higher and the base flow is lower. As the active layer becomes thicker, the moisture storage capacity becomes greater and the lag time of runoff increases. As permafrost becomes thinner, there can be more connections between surface and subsurface water. As permafrost extent decreases, there is more infiltration to groundwater. This has significant impacts on large and small scales. The timing of stream runoff will change, reducing the percentage of continental runoff released during the summer and increasing the proportion of winter runoff. This is already becoming evident in Siberian rivers. As

26

permafrost becomes thinner and is reduced in spatial extent, the proportions of groundwater in stream runoff will increase as the proportion of surface runoff decreases, increasing river alkalinity and electrical conductivity. This could impact mixing of fresh and saline waters, formation of the halocline, and seawater chemistry. Other important impacts will occur due to changing basin geomorphology. Currently the drainage networks in arctic watersheds are quite immature compared with the more well-developed stream networks of temperate regions. These stream channels are essentially frozen in place as the major flood events (predominantly snowmelt) occur when the soils and streambeds are frozen solid. As the active layer becomes thicker, significantly increased sediment loads will be delivered to the ocean. Presently, the winter ice cover on the smaller rivers and streams (<10,000 km²) are completely frozen from the bed to the surface when spring melt is initiated. However, in lower sections of the rivers there are places where the channel is deep enough to prevent complete winter freezing. Break-up of the rivers differs dramatically in these places where the ice is not frozen fast to the bottom. Huge ice chunks are lifted by the flowing water, chewing up channels' bottoms and sides and introducing massive sediments into the spring runoff. As the air temperatures become higher and the active layer becomes thicker, we have reason to believe the surface soils will become drier. As the surface soils dry, the feedbacks to local and regional climate will change dramatically, with particular emphasis upon sensible and latent heat flux. This may impact recycling of precipitation, capabilities to predict weather, and may indeed increase variability of many processes and variables, including convective storms.

Water and Environmental Research Center, University of Alaska Fairbanks, 437 Duckering, PO Box 755860, Fairbanks, AK 99775-5860, USA, Phone 907/474-7331, Fax 907/474-7979, ffldh@uaf.edu

Changes in the Environment and Ecology at Toolik Lake, Alaska.

John E. Hobbie Marine Biological Laboratory

Toolik Lake, on the North Slope of Alaska, is the site of a long-term ecological study of tundra, lakes, and streams that is now in its 28th year. It is expected that funding from the U.S. Long-term Ecological Research program will continue for decades more. Data collected include climate, thickness of active layer, water and soil temperatures, species and abundance of vegetation, primary production and chemistry in tundra, streams, and lakes, species and abundance of stream and lake invertebrates and fish, and growth of stream fish. Long-term experimental manipulations include warming, shading, and fertilizing four types of tundra, fertilizing streams and lakes, and changing the predation pressure from fish at the top of the trophic cascade. Simulation models based on mechanistic or process understanding are used to forecast and hindcast ecological response to changes in CO, concentrations, air temperature, and soil moisture.

The increase in air temperature of several degrees centigrade over the past decades in northern Alaska is well documented. Most of this is in winter-time temperatures. Permafrost temperatures have risen but some of the rise is due to changes in depth of snow. At a depth of 20 m, where the annual variation is damped out, the permafrost temperature is still –5° C so there is no thawing. The long-term response of the vegetation is subtle and has only in recent years begun to emerge from the variability across the landscape. The trend is for an increase in the abundance of shrubs, such as dwarf birch. The chemistry of streams and lakes is also changing; the alkalinity has doubled in the past decade. The most likely cause is increased total weathering of glacial till as the depth of the thawed layer increases slightly and material frozen for 10,000 years is exposed.

Long-term experiments with low-lying tundra vegetation give even more dramatic results. An increase of 5° C in air temperature led to the dominance of birch that reached a height of more

than a meter. Similar results with fertilizer treatments indicate a possible link to rates of nutrient cycling. Long-term measures of fish growth in streams reveal that this population of arctic grayling is close to its upper limit of temperature for survival. If summer temperatures continue to increase, the grayling will burn more calories than they can collect in their food, they will lose weight during the summers (which happens in warm summers now), and will be unable to reproduce the following spring. If warm summers become more frequent, the population will not reproduce and may die out.

Models of tundra carbon are based on processes of photosynthesis and nitrogen cycling and calibrated to the long-term experimental data. The projection for the next century is that there will be a relatively small increase in carbon stored in soils and vegetation.

In conclusion, even in the arctic tundra where the first ecological changes to climate change are expected, the response of the environment and ecosystems is slow and difficult to measure even over three decades. A number of intensive study sites must be established in addition to the three or four already in existence.

The Ecosystems Center, Marine Biological Laboratory, 67 Water Street, Woods Hole, MA 02543, USA, Phone 508/289-7470, Fax 508/457-1548, jhobbie@mbl.edu

Eighteen Years of Vegetation Monitoring in the Arctic National Wildlife Refuge, Alaska

Janet C. Jorgenson United States Fish and Wildlife Service¹, Colette A. Buchholtz United States Fish and Wildlife Service²

Temperatures in northern Alaska have shown a warming trend over the past thirty years, so we expect that vegetation would be changing also. However, little evidence of recent vegetative changes measured on the ground exists for northern Alaska. This may be due mainly to the lack of permanent plots established before the warm 1990s. Also, year-to-year variability may mask long-term trends, and vegetation changes may lag behind climate changes.

Botanists from the Arctic Refuge in northeastern Alaska sampled twenty-six permanently marked vegetation plots five or six times between 1984 and 2002. The plots were the undisturbed controls from a study tracking recovery of winter seismic trails. They are the oldest permanent vegetation plots in the refuge and represent all of the major vegetation types on the coastal plain tundra of the refuge. We estimated percent cover of vascular and nonvascular plant species using point-sampling, lowering pins from a frame and recording species encountered. We also measured depth of the soil active layer and took photographs from permanent photo points. At four plots in riparian shrublands we measured height of the willows. Vegetation data were collected in 1984, 1985, 1986, 1988, 1991, and 2002. Active layer depth was measured in 1984, 1985, 1988, 1991, 1998, and 2002.

We examined results from the undisturbed control plots for evidence of change over time. We tested the common overall trends among plots using linear mixed-effects regression models. Models are still being refined, so results reported here are preliminary. We found small but statistically significant decreases in moss, liverwort, and lichen cover over the eighteenyear period. Depth of the soil active layer increased. No significant changes were detected in vascular plant cover or shrub height. The results are supported by data from other vegetation plots in the Arctic Refuge. At plots established between 1996 and 1998 and resampled five years later, cover of nonvascular plants declined at almost all plots while no trends were found for vascular plants.

Much of the year-to-year variability at our plots can be explained by temperature records from northern Alaska. Because of the lack of plant cover data between 1991 and 2002, we need to continue collecting data so that current conditions are better estimated and accounted for in the models and analyses.

- Arctic National Wildlife Refuge, United States Fish and Wildlife Service, 101 12th Avenue, Room 236, Box 20, Fairbanks, AK 99701, Phone 907/456-0216, Fax 907/456-0428, janet_jorgenson@fws.gov
- United States Fish and Wildlife Service, 101 12th Avenue, Room 236, Box 20, Fairbanks, AK 99701, Phone 907/456-0216, Fax 907/456-0428, colette_buchholtz@fws.gov

Degradation of Ice Wedges in Northern Alaska in Response to Recent Warmer Temperatures

Torre Jorgenson ABR, Inc.¹, **Erik Pullman** ABR, Inc.², **Yuri Shur** University of Alaska Fairbanks³

Ground observations and photogrammetric analysis indicate that there has been extensive degradation of the surfaces of ice wedges over a fifty-seven-year period on the Beaufort Coastal Plain in northern Alaska. Field observations and sampling at forty-six polygonal troughs and their intersections showed that ice wedge degradation has been relatively recent as indicated by newly drowned vegetation. We found thermokarst was widespread on a variety of terrain conditions, but most prevalent on ice-rich centers of old drained lake basins and alluvial-marine terraces, which have the greatest ice wedge development in the studied landscape. Ice wedges on these terrains typically occupy from 10% to 20% of the upper permafrost. We attributed the natural degradation to warm weather during the past decades, because disturbance of the ground surface, which could have similar impact on ice wedges, was not evident.

While ice-wedge degradation probably has been periodically occurring at low rates over the preceding centuries, it has greatly accelerated during the last several decades. Spectral classification of 1945 and 2001 aerial photography found flooding covered 13.7% of the terrestrial area (larger waterbodies excluded) in 1945 only, 3.8% in 2001 only, and 2.2% in both years. We attributed the increase in newly flooded areas (3.8% of landscape) in 2001 (a dry year) not present in 1945 (wet year) to be the result of thermokarst. The waterbody coverage provides only a minimum estimate of ice-wedge degradation, however, because ground observations indicated that many polygonal troughs over ice-wedges had indications of subsidence, yet were not sufficiently low to be covered by water. Qualitative analysis of photography from 1980 indicated that widespread ice wedge degradation had not yet occurred. The ice-wedge degradation indicates that substantial thermokarst can occur in response to decadal-scale temperature changes even

in areas of cold continuous permafrost. Changes likely will increase during the next century if arctic air temperatures increase by 3–8° C as expected.

- 1. ABR, Inc., PO Box 80410, Fairbanks, AK 99708, USA, Phone 907/455-6777, Fax 907/455-6781, tjorgenson@abrinc.com
- ABR, Inc., PO Box 80410, Fairbanks, AK 99708, USA, Phone 907/455-6777, Fax 907/455-6781, epullman@abrinc.com
- 3. Department of Civil and Environmental Engineering, University of Alaska Fairbanks, PO Box 755900, Fairbanks, AK 99775, USA, Phone 907/474-7067, Fax 907/474-6087, ffys@uaf.edu

Global Boreal Forest Responses to Climate Warming

Glenn P. Juday University of Alaska Fairbanks¹, **Valerie A. Barber** University of Alaska Fairbanks², **Eugene A. Vaganov** Russian Academy of Sciences³, **Edward Berg** U.S. Fish and Wildlife Service⁴

The Arctic Climatic Impact Assessment (ACIA) has provided the opportunity to conduct a circumpolar investigation and synthesis of climate warming and the boreal forest, including the record of recent climate change, the vulnerability of forest systems to warming, and scenarios of climate change from GCMs. A comprehensive view of the record of forest growth in relation to climate contains apparently contradictory records of opposite temperature trends in different parts of the global boreal forest. These can be explained as a result of an interconnected atmospheric circulation system with coupled regional departures that can be opposite in their temperature effects. The northernmost boreal forest also offers a unique, very long record (up to 9000 years) of very high resolution that provides important perspective when examining current climate warming effects. For example, distribution of trees (sparse stands or individuals) extended all the way to the arctic shore across the entire Russian Arctic during much of the early Holocene, as indicated by frozen wood remains in permafrost. The varied social context is another crucial factor in examining climate-warming effects on forest systems. In Iceland climate warming is producing a more favorable environment for a largescale afforestation program; in the Nordic countries investments in forest management are at risk; and in much of Siberia, Alaska, and Canada biodiversity resources are the main focus of concern. A substantial amount of new science supports assessments of the effect of climate warming, including the Flakaliden direct warming experiment in Sweden, the IGBP Central Siberian Transect, the BOREAS project, and dendrochronological studies in Alaska. Many tree species in different parts of the northern boreal region display a positive growth response to growing season warmth. Generally these are the more humid parts of the boreal forest in eastern Canada and northern

Europe. The Central Siberia transect captures a suite of growth responses across a very large latitudinal gradient, and includes trees and sites with negative responses to warmth because of drought limitations. Strong warming in Alaska has been associated with substantial growth reductions on moisture-limited sites, which are widespread in lowlands. Scenarios of five GCMs run through the 21st century have been calibrated to empirical temperature-tree growth records. The scenarios produce climates that would be suitable for substantial increases in individual tree growth in positive-responding tree populations, such as the Taimyr Peninsula and northern Labrador. However, warmth is a critical factor in triggering events for major agents of change in boreal forests, especially fire and insect outbreaks. Warming scenarios also are associated with temperatures that, based on empirical relationships, would not be suitable for the survival of current trees on the landscape.

- Forest Sciences, University of Alaska Fairbanks, PO Box 7200, Fairbanks, AK 99775-7200, USA, Phone 907/474-6717, Fax 907/474-7439, g.juday@uaf.edu
- Forest Sciences, University of Alaska Fairbanks, PO Box 7200, Fairbanks, AK 99775-7200, USA, Phone 907/474-6794, Fax 907/474-6184, ffvab@uaf.edu
- V.N. Sukachev Institute of Forest, Russian Academy of Sciences, Academgorodok, Krasnoyarsk, 660036, Russia, Phone 391/249-4447, Fax 391/243-3686, institute@forest.akadem.ru
- Kenai National Wildlife Refuge, U.S. Fish and Wildlife Service, PO Box 2139, Soldotna, AK 99669, USA, Phone 907/260-2812, Fax 907/262-3599, edward_berg@fws.gov

Hydrological Changes in Northwest Canada

Philip Marsh Environment Canada

Over the past twenty years, there has been considerable change in the snow cover, vegetation, river ice breakup, and runoff of northwest Canada. This paper will consider these changes for the Mackenzie River Delta, as well as for small streams in the forest/tundra transition zone of northwest Canada to the east of the Mackenzie Delta. The major changes to be discussed include trends toward earlier breakup of the Mackenzie River at Inuvik and earlier spring snowmelt. In addition, we will consider the potential effect of increasing shrub abundance on the hydrology of tundra areas. We will also consider our ability to model the hydrologic system in these areas under both present and future conditions. Much of this research has been carried out within the Mackenzie GEWEX Study (MAGS).

National Water Research Institute, Environment Canada, 11 Innovation Blvd., Saskatoon, SK S7N 3H5, Canada, Phone 306/975-5752, Fax 306/975-5143, philip.marsh@ec.gc.ca

Pan-Arctic Observations of Interannual Snowmelt Change and Application to Flood Forecast

Son V. Nghiem California Institute of Technology¹, **Gregory Neumann** California Institute of Technology², **Matthew Sturm** Cold Regions Research and Engineering Laboratory³, **Donald K. Perovich** Cold Regions Research and Engineering Laboratory⁴

Global snow influences the global heat budget and has strong feedbacks with the planetary albedo and outgoing longwave radiation. Temperature change in arctic and sub-arctic regions is strongly influenced by the albedo-temperature feedback process. Hydrological and general circulation model simulations predict the largest changes in the hydrological cycle for the snow-dominated basins of mid- to high latitudes. Water cycle changes are caused in part by the greater amount of warming in these regions, but more importantly, by the role of snow in the water balance (Nijssen et al., 2001). The timing and magnitude of river discharge in the arctic drainage system are strongly related to cold season snow mass storage and subsequent snowmelt. Decadal meteorological data sets indicate an increase in the amount of precipitation in winter season, increase in spring air temperature, and adverse shifting of snowmelt onset dates (Ma et al., 2002; Lobanov et al., 2001). Long-term river-monitoring data reveal an increase in the annual discharge of fresh water from the six largest Eurasian rivers to the Arctic Ocean (Peterson et al., 2002; Yang et al., 2002). In particular, the Lena River region, a very important region for the Russian diamond mining industry, suffered catastrophic floods in recent years (1998, 1999, and 2001), and the 2001 flood was the worst in one hundred years (Nghiem and Brakenridge, 2002).

Based on a field experiment (Nghiem et al., 1999) carried out at Fort Wainwright, Alaska, we determine the relationship between Ku-band backscatter signature with the snowmelt process and snow albedo change. The experiment results are used to develop an innovative method to determine the timing of snowmelt from onset to ground exposure (complete melt) using QuikSCAT/SeaWinds satellite scatterometer data. The very wide swath of the satellite sensor provides pan-arctic observations of snowmelt two times per day. Snowmelt onset date, refreezing day, snowmelt duration, and complete melt date are obtained.

Results are used to study interannual snowmelt changes in conjunction with flooding over the Lena River region. The analysis shows a distinctive relationship between the number of snowmelt days and flood severity. Furthermore, areal percentage reduction in daily snow coverage during the snowmelt process indicates that such data can be used to predict flooding conditions. This is because changes in snow reduction or snowmelt rate can be observed, thanks to the pan-arctic coverage with the high temporal resolution of the satellite scatterometer, in advance of subsequent flood events caused by snowmelt. Images and multiple movies/animations showing the above results will be presented.

- Jet Propulsion Laboratory, California Institute of Technology, Mail Stop 300-235, 4800 Oak Grove Drive, Pasadena, CA 91109, USA, Phone 818/354-2982, Fax 818/393-3077, Son.V.Nghiem@jpl.nasa.gov
- Jet Propulsion Laboratory, California Institute of Technology, Mail Stop 300-319, 4800 Oak Grove Drive, Pasadena, CA 91109, USA
- Cold Regions Research and Engineering Laboratory, U.S. Army, PO Box 35170, Fort Wainwright, AK 99703, USA, Phone 907/353-5183, Fax 907/353-5142, msturm@crrel.usace.army.mil
- 4. Cold Regions Research and Engineering Laboratory, U.S. Army, 72 Lyme Road, Hanover, NH 03755, USA, Phone 603/646-4255, Fax 603/646-4644, perovich@crrel.usace.army.mil

Modeling Evidence for Recent Warming of the Arctic Soil Thermal Regime as Derived with a Finite-Difference Heat-Conduction Model

Christoph Oelke University of Colorado¹, **Tingjun Zhang** University of Colorado², **Mark C. Serreze** University of Colorado³

A finite difference model for one-dimensional heat conduction with phase change is applied to investigate soil freezing and thawing processes over the arctic drainage basin. Calculations are performed on the 25 km x 25 km resolution NSIDC EASE-Grid. NCEP re-analyzed sigma-0.995 surface temperature with a topography correction, and SSM/I-derived weekly snow heights are used as forcing parameters. The importance of using an annual cycle of snow density for different snow classes is emphasized. Soil bulk density and the percentages of silt/clay and sand/gravel are from the SoilData System of the International Geosphere Biosphere Programme. In addition, we parameterize a spatially variable peat layer using specific soil bulk density and thermal conductivity. Climatological soil moisture content is from the Permafrost/Water Balance Model at the University of New Hampshire.

The model domain is divided into three layers with distinct thermal properties of frozen and thawed soil, respectively. Calculations are performed on sixty-three model nodes ranging from a thickness of 10 cm near the surface to 2 m at 30 m depth, the lower model boundary. Initial temperatures are chosen according to the grid cell's IPA permafrost classification and the model is then spun up for fifty-two years in order to obtain realistic start conditions for temperatures on all model layers.

The soil model is run for the twenty-two-year period 1980 through 2001 with a daily time step. We present results for soil temperature at different depths for the whole arctic terrestrial drainage, and for active layer depth in permafrost regions. Simulated thaw depths are compared to late-summer measurements made at sixty-six CALM field sites within the continuous and discontinuous permafrost regions. A remaining RMS-error between modeled and measured values is attributed mainly to scale discrepancies (100 m x 100 m vs. 25 km x 25 km) based on differences in the fields of air temperature, snow height, and soil bulk density. Also, annual soil temperature cycles at different depths compare fairly well with measurements in Alaska and Siberia. Trends in active-layer depth and in soil temperatures at different depths are set into relationship with trends in air temperature and snow forcing data, and reveal a clear warming trend of the arctic soil thermal regime over the past twenty plus years. These trends are positive for all permafrost regions and largest for the region of continuous permafrost with a warming of about 0.03 K/yr at the surface. Seasonal soil surface temperature trends as high as 0.05 K/yr are found for spring and for fall, but winter and summer trends are lower with about 0.02 K/yr. The warming rate for continuous permafrost regions has increased to about 0.15 K/yr for the last eight years of the time series (1994-2001).

- National Snow and Ice Data Center (NSIDC), CIRES, University of Colorado, C.B. 449, Boulder, CO 80309, USA, Phone 303/735-0213, Fax 303/492-2468, coelke@nsidc.org
- National Snow and Ice Data Center (NSIDC), CIRES, University of Colorado, C.B. 449, Boulder, CO 80309, USA, Phone 303/492-5236, Fax 303/492-2468, tzhang@nsidc.org
- 3. National Snow and Ice Data Center (NSIDC), CIRES, University of Colorado, C.B. 449, Boulder, CO 80309, USA, Phone 303/492-2963, Fax 303/492-2468, serreze@nsidc.org

Measured Climate-Induced Volume Changes of Three Glaciers and Current Glacier-Climate Response Prediction

Dennis C. Trabant U.S. Geological Survey¹, **Rod S. March** U.S. Geological Survey², **Leif H. Cox** U.S. Geological Survey³, **William Harrison** University of Alaska⁴, **Edward G. Josberger** U.S. Geological Survey⁵

Two small but hydrologically significant shifts in climate have affected the rates of glacier volume change at the three U.S. Geological Survey Benchmark glaciers. Rate changes are detected as inflections in the cumulative conventional and reference-surface mass-balances of Wolverine and Gulkana Glaciers in Alaska and South Cascade Glacier in Washington. All mass-balance trends and inflection points are strongly correlated with the 1976–77 and 1989 interdecadal climate-regime shifts that are recognized in several climate indices for the North Pacific and the National Center for Environmental Prediction (NCEP) re-analysis data. Wolverine Glacier is a south-facing valley glacier on the Kenai Peninsula in south-central Alaska. Gulkana Glacier is a southfacing branched valley glacier on the southern flank of the Alaska Range in interior Alaska, about 350 kilometers northeast of Wolverine Glacier. South Cascade Glacier is in the North Cascade Mountains of northern Washington. The cumulative mass balances are robust and have recently been corroborated by geodetic determinations of glacier volume change. Furthermore, the four-decade length of record is unique for the western hemisphere. Balance trends at South Cascade Glacier in Washington are generally in the opposite sense compared with Wolverine Glacier in Alaska; NCEP correlation of winter balance with local winter temperatures is positive at 0.59 for Wolverine and -0.64 for South Cascade Glacier. At Wolverine Glacier, the negative trend of cumulative mass balances, since measurements began in 1965, was replaced by a growth trend (positive mass balances) during the late 1970s and 1980s. The positive massbalance trend was driven by increased precipitation during the 1976-77 to 1989 period. At Gulkana

Glacier, the cumulative mass-balance trend has been negative throughout its measurement history, but with rate-change inflection points that coincide with the interdecadal climate-regime shifts in the North Pacific indices. At South Cascade Glacier, the mass-loss trend, observed since measurements began in 1953, was replaced by a positive trend between 1970 and 1976, which then became strongly and continuously negative until 1997 when the rate of loss generally decreased. Since 1989, the trends of the glaciers in Alaska have also been strongly negative. These loss rates are the highest rates in the entire record. The strongly negative trends during the 1990s agree with climate studies that suggest that the period since the 1989 regime shift has been unusual.

Volume response time and reference surface balance are the current suggested methods for analyzing the response of glaciers to climate. Volume response times are relatively simple to determine and can be used to evaluate the temporal, areal, and volumetric affects of a climate change. However, the quasi-decadal period between the recent climate-regime shifts is several times less than the theoretical volume readjustment response times for the benchmark glaciers. If hydrologically significant climate shifts recur at quasi-decadal intervals and if most glaciers' volumeresponse times are several times longer (true for all but a few small, steep glaciers), most medium and large glaciers are responding to the current climate and a fading series of regime shifts which, themselves, vary in magnitude. This confused history of driver trends prevent conventional balances from being simply correlated with climate. Reference-surface balances remove the dynamic response of glaciers from the balance trend by holding the surface area distribution constant. This effectively makes the reference surface balances directly correlated with the current climatic forcing. The challenging problem of predicting how a glacier will respond to real changes in climate may require a combination of the volume response time and reference surface mass balances applied to a long time-series of measured values that contain hydrologically significant variations.

- 1. U.S. Geological Survey, 3400 Shell Street, Fairbanks, AK 99701-7245, USA, Phone 907/479-5645 x23, Fax 907/479-5455, dtrabant@usgs.gov
- 2. U.S. Geological Survey, 3400 Shell Street, Fairbanks, AK 99701-7245, USA, Phone 907/479-5645x24, Fax 907/479-5455, rsmarch@usgs.gov

- 3. U.S. Geological Survey, 3400 Shell Street, Fairbanks, AK 99701-7245, USA, Phone 907/479-4645x24, Fax 907/479-5455, leif.cox@gi.alaska.edu
- Geophysical Institute, University of Alaska, 903 Koyukuk Drive, Fairbanks, AK 99775, USA, Phone 907/474-7706, Fax 907/474-7290, harrison@gi.alaska.edu
- 5. U.S. Geological Survey, 1201 Pacific Ave, Suite 600, Tacoma, WA 98402, USA, Phone 253/428-3600 x26, Fax 253/428-3614, ejosberg@usgs.gov

Potential Factors Contributing to Long-term Increases in Discharge from Large Eurasian Drainage Basins: A Preliminary Analysis

Charles J. Vörösmarty University of New Hampshire¹, Richard B. Lammers University of New Hampshire², Mark Fahnestock University of New Hampshire³, Steve Frolking University of New Hampshire⁴, Michael A. **Rawlins** University of New Hampshire⁵, Alexander I. Shiklomanov University of New Hampshire⁶, Mark C. Serreze University of Colorado7, Richard Armstrong University of Colorado⁸, C. Oelke University of Colorado⁹, Tingjun Zhang University of Colorado¹⁰, Bruce J. Peterson Marine Biological Laboratory¹¹, Robert M. Holmes Marine Biological Laboratory¹², James W. McClelland Marine Biological Laboratory¹³

Recent analysis by Peterson et al. (2002) documented a statistically significant upward trend in long-term discharge from a major portion of the Eurasian land mass represented by major rivers draining into the Arctic Ocean. The increase totaled 7% from 1936–99. If sustained, these modified land-to-ocean fluxes hold the possibility for modifying global ocean circulation though impacts on thermohaline circulation. The sources of this rise in river flow are unknown.

A preliminary assessment of the major contributing factors is offered. The potential mechanisms include both physical and biologically mediated processes. Physical climate-mediated changes include alteration of thermal loads and the cycling of water. Potential changes are associated with precipitation, evapotranspiration, net convergence, snow cover and water content, loss of glaciers, and changes in permafrost active layer. Landscape changes in lake and wetland distribution, natural and humaninduced land use, and nutrient biogeochemistry also could have impacts on continental-scale water budgets. Water resource management, in the form of runoff distortion and consumptive use, may also be implicated. In this context, the impact of uncertainties in runoff caused by observing network deterioration and errors in discharge measurements across the region are assessed.

- Water Systems Analysis Group, University of New Hampshire, Institute for the Study of Earth, Oceans, and Space, 39 College Road, Durham, NH 03824, USA, Phone 603/862-0850, Fax 603/862-0587, charles.vorosmarty@unh.edu
- 2. Water Systems Analysis Group, University of New Hampshire, Institute for the Study of Earth, Oceans, and Space, Durham, NH 03824, USA, Phone 603/862-4699, Fax 603/862-0587, richard.lammers@unh.edu
- 3. Complex Systems Research Center, University of New Hampshire, Institute for the Study of Earth, Oceans, and Space, Durham, NH 03824, USA, Phone 603/862-5065, Fax 603/862-0188, mark.fahnestock@unh.edu
- Complex Systems Research Center, University of New Hampshire, Institute for the Study of Earth, Oceans, and Space, Durham, NH 03824, USA, Phone 603/862-0244, Fax 603/862-0188, steve.frolking@unh.edu
- 5. Water Systems Analysis Group, University of New Hampshire, Institute for the Study of Earth, Oceans, and Space, Durham, NH 03824, USA, Phone 603/862-4734, Fax 603/862-0188, rawlins@eos.sr.unh.edu
- 6. Water Systems Analysis Group, University of New Hampshire, Institute for the Study of Earth, Oceans, and Space, Durham, NH 03824, USA, Phone 603/862-4387, Fax 603/862-0188, sasha@eos.sr.unh.edu
- NSIDC/CIRES, University of Colorado, Campus Box 449, Boulder, CO 80309, USA, Phone 303/492-2963, Fax 303/492-2468, serreze@kryos.colorado.edu
- NSIDC/CIRES, University of Colorado, Campus Box 449, Boulder, CO 80309, USA, Phone 303/492-1828, Fax 303/492-2468, rlax@kryos.colorado.edu
- NSIDC/CIRES, University of Colorado, Campus Box 449, Boulder, CO 80309, USA, Phone 303/735-0213, Fax 303/492-2468, coelke@kryos.colorado.edu
- NSIDC/CIRES, University of Colorado, Campus Box 449, Boulder, CO 80309, USA, Phone 303/492-5236, Fax 303/492-2468, tzhang@nsidc.org
- The Ecosystems Center, Marine Biological Laboratory, 7 MBL Street, Woods Hole, MA 02543, USA, Phone 508/289-7484, Fax 508/457-1548, peterson@mbl.edu
- The Ecosystems Center, Marine Biological Laboratory, 7 MBL Street, Woods Hole, MA 02543, USA, Phone 508/289-7772, Fax 508/457-1548, rholmes@mbl.edu

 The Ecosystems Center, Marine Biological Laboratory, 7 MBL Street, Woods Hole, MA 02543, USA, Phone 508/289-7742, Fax 508/457-1548, jmcclelland@mbl.edu

Detecting Arctic Climate Change Using Köppen Climate Classification

Muyin Wang University of Washington¹, James E. Overland NOAA/PMEL²

Ecological impacts of the recent warming trend in the Arctic are already noted as a decrease in tundra area with replacement of ground cover by shrubs, and changes in the tree line. The potential impact of vegetation changes to feedbacks on the atmospheric climate system is enormous because of the large land area impacted and the multiyear memory of the vegetation cover. Satellite NDVI estimates beginning in 1981, and the Köppen climate classification are used to relate surface types to monthly mean air temperatures. These temperatures from the NCEP/ NCAR reanalysis and CRU analysis then serve as proxy for vegetation cover over the century.

The results suggest a decrease in the area of tundra group from the mid 1970s to the present, which is negatively correlated with the trend of the NDVI data in the arctic region. The decreases are largest in northwest Canada and eastern and coastal Siberia. A similar decreasing trend was found at the earlier 1900s, but with smoother slope. Thus tundra area tracks arctic change with a weak downward trend for the first forty years of the 20th century, followed by two increases during the 1940s and early 1960s, and then a more rapid decrease in the past twenty years. Because of the way each climate group is defined, we interpret the results as that the warming in the 1920–40 period is limited to the southern boundary of the arctic region, whereas the warming since 1980 is pan-arctic-wide, and happened during both the spring and summer seasons. The calculated tundra area minimum in 1998, from both analyses, indicates that the warming in the 1990s is the strongest in the century, and may have inevitable affects in the Arctic.

- JISAO/PMEL, University of Washington, 7600 Sand Point Way NE, Building 3, Seattle, WA 98115, USA, Phone 206/526-4532, Fax 206/526-6485, muyin@pmel.noaa.gov
- NOAA/PMEL, 7600 Sand Point Way NE, Seattle, WA 98115, USA, Phone 206/526-6795, Fax 206/526-6485, James.E.Overland@noaa.gov

Streamflow Changes over the Large Siberian Watersheds: Natural Variation vs. Human Impact

Daqing Yang University of Alaska Fairbanks¹, **Douglas L. Kane** University of Alaska Fairbanks², **Baisheng Ye** University of Tokyo³

Observational records show significant climate change in the high-latitude regions over the past several decades. Hydrologic response of the large northern watersheds to climate change and variation is one of the key issues in understanding atmosphere-land interactions in the northern regions. Examination and documentation of changes in the major northern rivers are also important to studies of global change, regional water resources, and distribution of ecosystems. In order to describe the seasonal regime of river streamflow, and to document significant streamflow changes induced by human activities (particularly reservoirs) and by natural variations/changes, this study analyzes the long-term monthly streamflow records over the past forty to fifty years for the large Siberian watersheds, such as the Lena, Yenisei, and Ob rivers. The results show significant changes in streamflow characteristics. These include amount and timing of snowmelt runoff, summer season discharge, and increases in winter discharge over most of the watersheds. These changes may indicate a hydrologic regime shift due to recent climate warming over the northern regions. They may also be related to changes in permafrost conditions and influenced by human activities.

Detail analyses of Lena basin monthly streamflow data show that the upper streams of the watershed, without much human impact, experience a runoff increase in winter, spring, and (particularly) summer seasons, and a discharge decrease in fall season. These changes in seasonal streamflow characteristics indicate a hydrologic regime shift toward early snowmelt and higher summer streamflow, perhaps due to regional climate warming and permafrost degradation in the southern parts of Siberia. The results also demonstrate that reservoir regulations have significantly altered the monthly discharge regime in the lower parts of the Lena River basin. Because of a large dam on the west Lena River, summer (high) flows at the outlet of the Vilui Valley have been reduced by up to 55% and winter (low) flows have been increased by up to thirty times. These alterations, plus streamflow changes in the upper Lena regions, lead to strong upward trends (up to 90%) in monthly discharge at the basin outlet during the low flow months and weak increases (5-10%) in the high flow season. Monthly flow records at the basin outlet have been reconstructed by a regression method to reduce reservoir impacts. Trend analyses and comparisons between the observed and reconstructed monthly flows show that, because of reservoir regulations, discharge records observed at the Lena basin outlet do not always represent natural changes and variations. They tend to underestimate the natural runoff trends in summer and overestimate the trends in both winter and fall seasons. Therefore, cold season discharge increases at the Lena basin outlet are not all natural-caused, but the combined effect of reservoir regulation and natural runoff changes in the unregulated upper sub-basins. This study clearly illustrates the importance of human activities in regional and global environment changes. More efforts are needed to examine human impacts in other large high-latitude watersheds.

- 1. Water and Environment Research Center, University of Alaska Fairbanks, 457 Duckering Building, Fairbanks, AK 99775, USA, Phone 907/474-2468, Fax 907/474-7979, ffdy@uaf.edu
- 2. Water and Environment Research Center, University of Alaska Fairbanks, 457 Duckering Building, Fairbanks, AK 99775, USA, Phone 907/474-7808, Fax 907/474-7979, ffdlk@uaf.edu
- River and Environmental Engineering Lab, University of Tokyo, Bunkyo-ku, Tokyo, 113-8656, Japan, Phone +81-035-841-8874, Fax +81-035-841-6130

Permafrost Thawing and Hydrologic Response over the Russian Arctic Drainage Basin

Tingjun Zhang University of Colorado at Boulder¹, Roger G. Barry University of Colorado at Boulder², Mark C. Serreze University of Colorado at Boulder³, **Daging Yang** University of Alaska Fairbanks⁴, Andrew J. Etringer University of Colorado⁵, David Gilichinsky Institute for Physicochemical and Biological Problems in Soil Science⁶, Oliver W. Frauenfeld University of Colorado⁷, Hengchun Ye California State University⁸, Christoph Oelke University of Colorado⁹, Feng Ling University of Colorado¹⁰, Sveta Chudinova¹¹

Recent studies indicate that runoff over the Siberian arctic drainage basin in the past several decades has increased substantially. The source of water causing the runoff increase is unknown. In this study, we hypothesize that changes in the active layer and permafrost dynamics play a key role in the recent changes in the arctic hydrological regime. We document 1) permafrost and ground ice distribution; 2) changes in permafrost temperature, active layer thickness, and length of thaw season over the past few decades, and 3) their impact on the hydrologic cycle over three Siberian river basins: the Ob, the Yenisey, and the Lena.

Permafrost underlies approximately 4% to 10% of the total area of the Ob basin, the least among the three river basins, 36% to 55% in the Yenisey basin, and 78% to 93% in the Lena basin. Consequently, total volume of the excess ground ice varies from approximately 302 to 854 km³ in the Ob, 1,699 to 2,462 km³ in the Yenisey, and 3,523 to 4,227 km³ in the Lena basin. Based on ground-based measurements, mean annual soil temperature at 40 cm depth has increased about 1.3° C in the Ob, 0.8° C in the Yenisey, and 1.6° C in the Lena river basin for the period from 1930 through 1990. The increase is more pronounced from the mid-1960s to 1990. An increase in the near-surface soil temperature leads to lateral thawing of permafrost and thickening of the active layer.

Long-term soil temperature measurements indicate that permafrost has been degrading during the past several decades. Active layer thickness has increased about 15 cm from the mid-1960s to the mid-1980s over the Lena river basin. Thawing index has increased substantially over all three river basins from the 1950s to 1990s, implying that the increase in active layer thickness has been a widespread phenomenon over the Russian arctic drainage basin during the past few decades. Changes in active layer thickness of 15 cm are runoff equivalent of about 0.9 to 2.4 mm in the Ob, about 7.8 to 11.3 mm in the Yenisey, and about 15.3 to 19.4 mm in the Lena. Overall, changes in permafrost conditions in the Ob basin have a minimum impact on runoff. Lateral thawing of permafrost and thickening of the active layer may account for the significant increase in runoff over the Yenisey River basin. Melting of the excess ground ice through thickening of the active layer might be the major source of water to the runoff in the Lena river basin. The onset of the thawing season started earlier in spring and the last date of thaw season became later in the autumn. As a result, the length of thaw season increased by fifteen to twenty-five days. An increase in the length of thaw season and thickening of the active layer delay the freeze-up date of the active layer. Late freeze-up of the active layer partly explains the increased runoff during winter months.

- National Snow and Ice Data Center, University of Colorado at Boulder, 449 UCB, Boulder, CO 80309-0449, USA, Phone 303/492-5236, Fax 303/492-2468, tzhang@nsidc.org
- NSIDC/CIRES, University of Colorado at Boulder, 449 UCB, Boulder, CO 80309-0449, USA, Fax 303/492-2468, rbarry@nsidc.org
- NSIDC/CIRES, University of Colorado, 449 UCB, Boulder, CO 80309-0449, USA, serreze@kryos.colorado.edu
- Water and Environmental Research Center, University of Alaska Fairbanks, Fairbanks, AK 99775, USA, ffdy@uaf.edu
- NSIDC/CIRES, University of Colorado, 449 UCB, Boulder, CO 80309-0449, USA
- 6. Institute for Physicochemical and Biological Problems in Soil Science, Pushchino, Russia

- NSIDC/CIRES, University of Colorado, 449 UCB, Boulder, CO 80309-0449, USA, oliverf@kryos.colorado.edu
- Department of Geography and Urban Analysis, California State University, Los Angeles, Los Angeles, CA 90032-8222, USA, hengchun.ye@calstatela.edu
- 9. NSIDC/CIRES, University of Colorado, 449 UCB, Boulder, CO 80309-0449, USA, coelke@kryos.colorado.edu
- NSIDC/CIRES, University of Colorado, 449 UCB, Boulder, CO 80309-0449, USA, ling@kryos.colorado.edu
- 11. Russia

CHANGES ON LAND: POSTERS

Simulated Water and Energy Fluxes of the Pan-Arctic Land Region

Jennifer C. Adam University of Washington¹, Fengge Su University of Washington², Dennis P. Lettenmaier University of Washington³

The first objective of the terrestrial component of SEARCH is to assess changes over the last few decades in the hydro-climatology of the pan-arctic drainage basin. Variables of interest include freshwater discharge to the Arctic Ocean, snow cover extent, snow water equivalent (SWE), and permafrost extent and depth. Due to the sparseness of discharge measurements and the variability between catchments in the pan-arctic drainage basin, hydrologic modeling must play a strong role in estimations of the spatial and temporal (seasonal and inter-annual) variability of land surface hydrologic states and fluxes.

We report a twenty-year (1979–98) run of the Variable Infiltration Capacity (VIC) macroscale hydrologic model, over the pan-arctic land domain. VIC is a semi-distributed grid-based model that parameterizes the processes occurring at the land-atmosphere interface. Recent cold-region developments in VIC include: improvements to the frozen soils algorithm to simulate permafrost; development of an algorithm to represent the hydrologic effects of lakes and wetlands; and development of an algorithm that estimates the redistribution and sublimation of blowing snow. For the twenty-year simulation period, VIC was applied over a 50 km by 50 km Lambert Equal-Area (EASE) grid projection. We examine inter-annual variability in pan-arctic water and energy balances, as well as various partitions thereof at continental and major river basin scales. We also compare VIC prognostic variables with observations and NCEP/NCAR reanalysis where and when possible.

1. Department of Civil and Environmental Engineering, University of Washington, Box 352700, Seattle, WA 98195, USA, Phone 206/685-1796, Fax 206/616-6274, jenny@hydro.washington.edu

- Department of Civil and Environmental Engineering, University of Washington, Box 352700, Seattle, WA 98195, USA, Phone 206/685-1796, Fax 206/616-6274, fgsu@hydro.washington.edu
- 3. Department of Civil and Environmental Engineering, University of Washington, Box 352700, Seattle, WA 98195, USA, Phone 206/685-1024, Fax 206/685-3836, dennisl@u.washington.edu

Late-Holocene Lake-Level Variation in West Greenland

Frank A. Aebly University of Nebraska at Lincoln¹, **Sherilyn C. Fritz** University of Nebraska at Lincoln²

Student Poster

Situated between the North Atlantic and the Greenland ice sheet, the thousands of lakes in the Kangerlussuaq area of West Greenland (67°N) present excellent targets for paleoclimate studies. Paleoshorelines surrounding multiple closed-basin lakes in this area record fluctuations in lake level since deglaciation. Shorelines along two of these lakes, Hundeso and Lake E, were surveyed and trenched to reconstruct the history of lake-level change. The stratigraphies of the trenches were described, and a chronology has been developed using radiocarbon dating of organic material. Preliminary results indicate a highly variable hydrologic regime throughout the late Holocene.

Hundeso had high-stand lake levels ~810 and 1950 ¹⁴C yr. B.P., reaching elevations 4–5 meters above present lake level. Topographic data show that at these times Hundeso was joined with several neighboring lakes to form a "mega lake" that covered over 520 ha. Lake E also experienced high stands at the same time (830 and 1920 ¹⁴C yr. B.P.), with lake levels 1–2 meters above present.

This study presents the first direct evidence of Holocene lake-level variability in this region, and can be used to constrain the interpretation of other paleoclimate proxies in cores from regional lakes. Our data suggest substantial hydrologic variation during the past 2,000 years, including the highest lake stands since the lakes were formed ~8,000 years ago.

- Geosciences, University of Nebraska at Lincoln, 214 Bessey Hall, Lincoln, NE 68588, USA, Phone 402/472-2663, Fax 402/472-4917, faebly1@bigred.unl.edu
- Geosciences, University of Nebraska at Lincoln, 316 Bessey Hall, Lincoln, NE 68588, USA, Phone 402/472-6431, Fax 402/472-4917, sfritz2@unl.edu

Rapid Wastage of Alaska Glaciers: The Search for Climatic Causes

Anthony Arendt University of Alaska Fairbanks¹, Keith Echelmeyer University of Alaska Fairbanks², William Harrison University of Alaska Fairbanks³, Craig Lingle University of Alaska Fairbanks⁴, Virginia Valentine University of Alaska Fairbanks⁵, Sandra Zirnheld University of Alaska Fairbanks⁶

According to our airborne laser altimetry measurements, the volume change of Alaska's glaciers was -46 km³/year between the mid-1950s and the mid-1990s, and -88 km³/year between the mid-1990s and 2000–2001. Here we relate these changes in glacier mass to climate patterns in Alaska during the past fifty years. Climate station data show that Alaska's annual temperatures have increased by an average of 1.5°C, with the greatest increases occurring in the spring and winter months. Surface observations suggest total precipitation has increased along coastal regions, although more precipitation is falling as rain instead of snow in these areas. Upper air data show increases in mean freezing heights over many regions of Alaska, indicating precipitation is also falling more often as rain at higher elevations.

We use a degree-day mass balance model to relate changes in temperature and precipitation to the mass balances of Gulkana and Wolverine Glaciers, located in interior and coastal regions of Alaska, respectively. Simulations predict that the observed change in summer temperature (+0.8°C) at Gulkana Glacier caused a change in glacier-wide balance of -0.30 m/year, similar to -0.34 m/year measured by altimetry. The model predicted that observed changes in summer temperature (+0.7°C) and precipitation (-3.5 mm/year) at Wolverine Glacier changed the glacier-wide balance by -0.23 m/year, about half of the observed value of -0.51 m/year. The modeled balance at Wolverine Glacier matched the observations when winter snowfall was reduced by an additional 25%, suggesting observed precipitation changes underestimated actual changes. Additional simulations showed that the mass balance of Gulkana Glacier was more sensitive to late summer season rather than early summer season temperature increases. At Wolverine Glacier, the change in mass balance was almost independent of the timing of summer temperature increase.

- 1. Department of Geology and Geophysics, University of Alaska Fairbanks, PO Box 755780, Fairbanks, AK 99775-5780, USA, Phone 907/474-7443, Fax 907/474-9720, arendta@gi.alaska.edu
- 2. Department of Geology and Geophysics, University of Alaska Fairbanks, PO Box 755780, Fairbanks, AK 99775-5780, USA, Phone 907/474-7477, Fax 907/474-7290, kechel@gi.alaska.edu
- 3. Geophysical Institute (GI), University of Alaska Fairbanks, PO Box 757320, Fairbanks, AK 99775-7320, USA, Phone 907/474-7706, Fax 907/474-7125, harrison@gi.alaska.edu
- Geophysical Institute (GI), University of Alaska Fairbanks, PO Box 757320, Fairbanks, AK 99775-7320, USA, Phone 907/474-7679, Fax 907/474-7290, craig.lingle@asf.alaska.edu
- 5. Geophysical Institute (GI), University of Alaska Fairbanks, PO Box 757320, Fairbanks, AK 99775-7320, USA, Phone 907/474-7455, Fax 907/474-7290, by@gi.alaska.edu
- 6. Geophysical Institute (GI), University of Alaska Fairbanks, PO Box 757320, Fairbanks, AK 99775-7320, USA, Phone 907/474-7455, Fax 907/474-7290, slz@gi.alaska.edu

Changes in River Runoff over the East-Siberian Sea Basin

Sveta Berezovskaya University of Alaska Fairbanks

The main rivers flowing to the East-Siberian Sea (ESS) are the Kolyma, Indigirka, and Alazeya Rivers. Altogether these rivers bring 151 km³ of fresh water per year to the East-Siberian Sea. A sparse network of hydrological stations is mainly located in the upper and middle basins of the Indigirka and Kolyma Rivers. The interfluves and the eastern part of the ESS basin are practically ignored in the runoff observations.

The Kolyma River, in the upper and middle reach, drains mainly mountain terrain, flowing along the Kolyma lowland in downstream. The Indigirka River's watershed covers both mountainous and lowland territories, whereas the Alazeya River primarily drains the near-shore lowland (Kolyma Lowland) containing plenty of thermokarst lakes and swamps. It causes the significant difference in their water regimes. The Kolyma River is characterized by pronounced spring-summer (May-June) flooding with the summerautumn short-term floods, whereas at the Alazeya and Indigirka outlet stations, the flooding wave is more flat and smoothly passes the period of summerautumn floods. The autumn runoff (September-October) significantly increased in recent decades at the Indigirka and Alazeva Rivers. The average change in autumn runoff at the Voronzovo station (Indigirka River outlet station) comprises 61% from 1937 to 1994. However, analysis of long-term precipitation in September along the Indigirka River shows a decreasing trend in recent decades (1973-1993). In order to understand the reasons for autumn runoff increase, the roles of aufeis impact, thermokarst lakes, and permafrost dynamics have been analyzed.

The runoff increase during the winter season is strongly pronounced at middle and low reach of the Kolyma River from 1980. This increase is associated with the dam and Kolymskoe reservoir construction at the Sinegorye station section. The Indigirka and Alazeya Rivers don't reflect any significant change in the winter discharge in recent decades implying the strong winter runoff increase is due to dam establishment.

Water and Environmental Research Center, University of Alaska Fairbanks, PO Box 755860, Fairbanks, AK 99775-5860, USA, Phone 907/474-2783, Fax 907/474-7979, ffslb2@uaf.edu

The Development of Long-term and Spatially Representative Permafrost Databases

Jerry Brown International Permafrost Association¹, Vladimir Romanovsky University of Alaska Fairbanks², Frederick E. Nelson University of Delaware³, Kenneth M. Hinkel University of Cincinnati⁴, Gary D. Clow U.S. Geological Survey (USGS)⁵, Roger G. Barry University of Colorado⁶, Sharon Smith Natural Resources Canada⁷

Outputs from hemispheric and regional models of permafrost distribution provide both temporal and spatial values of ground temperature and active-layer thickness. Field validation of these models depends on availability of past and current empirical data. Maps and models depicting current and future change in permafrost boundaries depend on these field observations over long time intervals. Over the past several decades there has been a concerted effort to organize permafrost data for existing sites under the Global Geocryological Database (GGD). More recently, several networks have been identified for activelayer thickness and borehole temperatures under the Global Terrestrial Network for Permafrost (GTN-P). The Circumpolar Active Layer Monitoring (CALM) program, a network under the GTN-P, currently reports data from approximately 125 sites, obtained by personnel from fourteen participating countries. The borehole network identified approximately 350 sites in thirteen countries from which data are or have been obtained. The GTN-P is one of the WMO Global Climate Observing System (GCOS) networks and is coordinated by the twenty-four-member International Permafrost Association and its several committees.

In the U.S. an interagency committee chaired by NOAA/NESDIS prepares GCOS status reports. In the most recent WMO/GCOS adequacy report required by the United Nations Framework Convention on Climate Change (UNFCCC) the following findings were stated: "New temperature boreholes and in situ observations of active layer need to be established in both hemispheres by the Parties at sites identified by the Permafrost Network with the observations provided to Network's international data centre." http://www.wmo.ch/web/gcos/gcoshome.html

Future GTN-P activities will address issues related to spatial representation of sites and the design and establishment of additional long-term permafrost observatories such as now exist in northern Alaska, Canada, and in Europe under the European Union's project Permafrost and Climate in Europe (PACE). An observational campaign within the IPA/GTN-P is proposed as a contribution to the International Polar Year.

A third IPA-coordinated network under the Arctic Coastal Dynamics (ACD) project is concerned with long-term observations of coastal erosion. Under this program, recently identified as an IGBP Land Ocean Interaction in the Coastal Zone (LOICZ) project, a series of twenty or more key sites located around the circum-arctic coastline provide in situ data for rates of coastal erosion. An annual workshop funded by IASC provides the venue for a number of synthesis activities http://www.awi-potsdam.de/www-pot/geo/acd. html.

Observations and international coordination of the CALM network are supported through NSF grants http://www.geography.uc.edu/CALM . The Geological Survey of Canada maintains the inventory of borehole sites, and the U.S. Geological Survey provides input to the U.S. GCOS process. GTN-P data are available online and on CDs produced at the National Snow and Ice Data Center with support from the International Arctic Research Center.

Related Network References:

- Brown, J.K., M. Hinkel, and F. E. Nelson. 2000. The Circumpolar Active Layer Monitoring (CALM) Program: Research Designs and Initial Results. *Polar Geography* 24 (3) 165-258 (published in 2002).
- Burgess, M. M., S. L. Smith, J. Brown, V. Romanovsky, and K. Hinkel. Global Terrestrial Network For Permafrost (GTNet-P): permafrost monitoring contributing to global climate observations, *Geological Survey of Canada, Current Research* 2000 E-14, 8 p., 2000 (online; http// www.nrcan.gc.ca/gsc/bookstore).
- International Permafrost Association Standing Committee on Data Information and Communication (comp.). 2003.

Changes on Land: Posters

- Circumpolar Active-Layer Permafrost System, Version 2.0. Edited by M. Parsons and T. Zhang. Boulder, CO: National Snow and Ice Data Center/World Data Center for Glaciology. CD-ROM. http://nsidc.org/data/g01175.html
- GCOS. 2003. The Second Report on the Adequacy of the Global Observing Systems for Climate in Support of the UNFCCC. GCOS-82 (WMO/TD No. 1143).
- Rachold, V., J. Brown, S. Solomon, J.L. and Sollid (Eds.) 2003. Arctic coastal dynamics Report of the 3rd International Workshop. University of Olso (Norway), 2–5 December 2002. *Reports on Polar and Marine Research* 443, 127 pp.
- Romanovsky, V. E., M. Burgess, S. Smith, K. Yoshikawa, K. and J. Brown. 2002. Permafrost temperature records: Indicator of climate change. *Eos* 83 (no.50), pp. 589, 593-594.
- International Permafrost Association, P. O. Box 7, Woods Hole, MA 02543, USA, Phone 508/457-4982, Fax 508/457-4982, jerrybrown@igc.org
- Geophysical Institute, University of Alaska Fairbanks, PO Box 757320, Fairbanks, AK 99775, USA, Phone 907/474-7459, Fax 907/474-7290, ffver@uaf.edu
- Department of Geography, University of Delaware, 216 Pearson Hall, Newark, DE 19716, USA, Phone 302/831-0852, Fax 302/831-6654, fnelson@udel.edu
- Department of Geography, University of Cincinnati, ML 131, Cincinnati, OH 45221-0131, USA, Phone 513/556-3421, Fax 513/556-3370, kenneth.hinkel@uc.edu
- Earth Surface Dynamics, U.S. Geological Survey (USGS), PO Box 25046, Lakewood, CO 80225-0046, USA, Phone 303/236-5509, Fax 303/236-5349, clow@usgs.gov
- CIRES/NSIDC, University of Colorado, Campus Box 449, Boulder, CO 80309, USA, Phone 303/492-5488, Fax 303/492-2468, rbarry@kryos.colorado.edu
- 7. Terrain Sciences Division Geological Survey of Canada, Natural Resources Canada, 601 Booth Street, Ottawa, ON K1AOE8, Canada, Phone 613/947-7066, Fax 613/992-0190, ssmith@nrcan.gc.ca

The Chemical Composition of Snow Across Northwestern Alaska and the Potential Ramifications of a Warming Arctic

Thomas A. Douglas Cold Regions Research and Engineering Laboratory¹, **Matthew Sturm** Cold Regions Research and Engineering Laboratory²

Continued warming of the Arctic and the subsequent thinning and loss of Arctic Ocean sea ice will affect the deposition of aerosol contaminants in northern Alaska. In order to better understand the spatial and temporal aspects of current chemical deposition pathways we sampled three layers of snow at sixteen sites along a 1,200 km transect from Nome to Barrow. Samples were analyzed for major element concentrations, oxygen and hydrogen isotopes, specific conductance, and pH. Samples from five of the sites were also analyzed for trace element concentrations.

Pb, Cd, SO₄²⁻ and non-sea salt SO₄²⁻ concentrations were significantly higher in layers deposited later in the winter than those deposited in early winter. This is consistent with the seasonal increase in atmospheric aerosol loading (arctic haze) that develops as the arctic polar front expands southward in March and April. Haze contaminant concentrations in the snow pack were as high south of the Brooks Range as they were to the north, suggesting the Brooks Range is not an effective orographic barrier to aerosol transport. Elevated concentrations of Hg, Na and Cl were measured near the Arctic Ocean coast but not near the Bering Sea coast.

In an attempt to explain this asymmetrical spatial deposition pattern we introduce the idea of the "effective distance from the coast," as inferred from prevailing wind directions and storm tracks. This distance is critical in governing whether halogen emissions from the ocean are available for photochemical reactions that result in mercury deposition to the snow pack. We speculate how current deposition patterns would change under a warmer arctic climate.

46

- 1. Cold Regions Research and Engineering Laboratory, PO Box 35170, Building 4070, Fort Wainwright, AK 99703-0170, USA, Phone 907/353-9555, Fax 907/353-5142, Thomas.A.Douglas@erdc.usace.army.mil
- 2. Cold Regions Research and Engineering Laboratory, PO Box 35170, Building 4070, Fort Wainwright, AK 99703-0170, USA, Phone 907/353-5183, Fax 907/353-5142, Msturm@crrel.usace.army.mil

Atmosphere-Ocean Teleconnections and Alaskan Forest Fires

Paul A. Duffy University of Alaska Fairbanks¹, **John Walsh** University of Alaska Fairbanks², **Daniel H. Mann** University of Alaska Fairbanks³, **Scott Rupp** University of Alaska Fairbanks⁴

The boreal forest is a huge biome that contains large stores of carbon. Most aspects of ecosystem dynamics in the boreal forest are controlled by wild fires, but the drivers of the fire regime are poorly understood. Some researchers suggest that the fire regime is modulated by the vegetation in the course of decade-scale cycles of secondary succession and at millennial time scales by changes in tree species abundances. Others think that regional climate is the dominant driver of the fire regime. Here we use a multiple linear regression model to quantify relationships between climatic variables and the annual area burned in Alaska over the past fifty years. The seasonality of the circulationfire linkage is addressed through a systematic evaluation of the East Pacific teleconnection field keyed to an annual fire index. The impacts of oceanatmosphere interactions are examined through the use of equatorial sea surface temperatures as explanatory variables in the regression model. Six explanatory variables and an interaction term collectively explain over 80% of the variability in the natural logarithm of the number of hectares burned annually in Alaska from A.D. 1952 to 2002. Results reveal that tropical sea surface temperatures and the East Pacific teleconnection (EPT) exert an influence on short-term climate and weather in Alaska. Strong positive phases of the EPT are associated with upper airflow that is more meridional in nature. This meridional flow is conducive to the development of mid-troposphere anomalies that affect short-term weather and fire behavior. Negative phases of the EPT are associated with strengthened westerlies in the eastern North Pacific as a consequence of a more zonal upper airflow. The shift in sign of the teleconnection over a period of several months exerts a significant signal on both temperature and precipitation during the spring and summer in Interior Alaska, while SST anomalies exert an influence on snow pack development through

influences on October and November precipitation. These results suggest that climate is an important driver of the fire regime in the boreal forest; however, there is more to fire regime than the number of hectares burned. Lacustrine records of charcoal and observations on the interactions between fuel type and fire behavior all suggest that there are important biological feedbacks involved. We are currently exploring the rich behavior that results when climate drivers are linked to vegetation dynamics in a landscape-scale model of ecosystem dynamics.

- Department of Forest Sciences, University of Alaska Fairbanks, PO Box 757200, Fairbanks, AK 99775, USA, Phone 907/474-7535, paul.duffy@uaf.edu
- International Arctic Research Center, University of Alaska Fairbanks, PO Box 757335, Fairbanks, AK 99775, USA, Phone 907/474-2677, Fax 907/474-2679, jwalsh@iarc.uaf.edu
- Institute of Arctic Biology, University of Alaska Fairbanks, PO Box 757000, Fairbanks, AK 99775, USA, Phone 907/455-7188, Fax 907/474-7640, dmann@mosquitonet.com
- Department of Forest Science, University of Alaska Fairbanks, PO Box 757200, Fairbanks, AK 99775, USA, Phone 907/474-7535, Fax 907/474-6184, srupp@lter.uaf.edu

International Polar Year 2007-2008

Chris Elfring National Academy of Sciences¹, **Sheldon Drobot** National Academy of Sciences²

The year 2007–08 will mark the 125th anniversary of the First International Polar Year (1882-33), the 75th anniversary of the Second Polar Year (1932-33), and the 50th anniversary of the International Geophysical Year (1957–58). The IPYs and IGY were important initiatives that resulted in significant new insights into global processes and led to decades of invaluable polar research. But in spite of the substantial effort in polar exploration and research over the years, both by individual nations and through international programs, the relative inaccessibility and challenging environment have left these regions less explored and studied than other key regions of the planet. Earth system processes in the polar region remain significantly less understood relative to our understanding of processes in other, more accessible regions.

Planning is underway to hold an International Polar Year (IPY) in 2007-08. It is envisioned as an intense program of internationally coordinated polar observations, exploration, and analysis, with strong education and outreach components. To be successful, IPY should be visionary and more than a continuation of present efforts (although current and planned efforts and enabling technologies should be part of what is done). It must address both the Arctic and Antarctic, and look for linkages between the regions. It must be multi-disciplinary, including study of human dimensions, and truly international. Ideally, IPY will provide both specific short-term outcomes and lay a foundation for longer-term commitments. If done well, IPY could attract and develop a new generation of polar scientists.

The International Council on Science (ICSU) has endorsed the IPY concept and has encouraged nations to determine their priorities. An ICSU Planning Group is preparing a draft science plan for distribution in February 2004. Thus, this is an important time for the science community to articulate its interests. This presentation will outline current ideas for the next IPY, with a specific emphasis on projects related to the land. The objective is to inform participants of current plans and gather input on other ideas and programs that could be integrated into the next IPY.

- 1. Polar Research Board, National Academy of Sciences, 500 5th Street NW, Washington, D.C. 20001, USA, Phone 202/334-3479, Fax 202/334-1477, celfring@nas.edu
- Polar Research Board, National Academy of Sciences, 500 5th Street NW, Washington, D.C., 20001, USA, Phone 202/334-1942, Fax 202/334-1477, sdrobot@nas.edu

Observation of Snowmelt Progression in Northern Alaska with Spaceborne Active Microwave

Richard R. Forster University of Utah¹, **Lynne Baumgras** University of Utah²

The transition from snow cover to snow free conditions for the arctic land surface is a significant event in the arctic hydrologic cycle. Acquisitions from active satellite microwave sensors such as scatterometers can be used to observe the spatial and temporal progression of snowmelt processes. NASA Scatterometer (NSCAT) data acquired during the 1997 melt season are used to classify northern Alaska conditions as dry snow, wet snow, snow free, and snow which is experiencing melt/freeze transitions. The NSCAT data have been temporally averaged over six-day intervals to insure continuous spatial coverage. The classification algorithm uses the mean backscatter as well as the standard deviation of the backscatter for each interval. Classification thresholds were determined based on meteorological station data and ground-based snow water equivalent (SWE) measurements. The spatial progression of the classified snowpack conditions correspond with NCEP/NCAR reanalysis air temperature data. Maps of the timing of snowmelt onset, snow-free ground and the number of melt days are presented.

- Geography, University of Utah, 260 S. Central Campus Drive, Room 270, Salt Lake City, UT 84112, USA, Phone 801/581-3611, Fax 801/581-8219, rick.forster@geog.utah.edu
- 2. Geography, University of Utah, 260 S. Central Campus Drive, Room 270, Salt Lake City, UT 84112, USA, Phone 801/581-8218, Fax 801/581-8219, lynne.baumgras@geog.utah.edu

Direct Observation of Winter Sublimation and Its Effects on the Arctic Climate

Yoshinobu Harazono University of Alaska Fairbanks¹, Walter C. Oechel San Diego State University², Akira Miyata National Institute for Agro-Environmental Sciences³, Masayoshi Mano National Institute for Agro-Environmental Sciences⁴

Snow sublimation is a key factor affecting arctic climate and hydrology, but the mechanism has been poorly understood, especially winter processes. Improved accuracy in representing snow sublimation is crucial to revealing arctic climate and hydrology and accurately modeling arctic climate.

Since Spring 1999, we have been measuring fluxes and micrometeorology at Barrow, Alaska. We detected large episodes of sensible, latent heats and CO₂ fluxes from the tundra surface to the atmosphere during blizzards in mid-winter, which is the first direct measurement of winter sublimation. Winter sublimation occurred when wind speed was over 6 m/s with temperatures below -15° C, and the fluxes increased with cubic of wind speed. The maximal latent heat flux reached 320 Wm⁻² and the total released energy was 540 Wm⁻², respectively. The upward fluxes continued over forty-eight hours and the sensible and latent heat fluxes reached 12 and 16 MJ m⁻², respectively. The latent heat flux was equivalent to 5.7 mm of water depth of snow sublimation. The released energy through the observed sublimation amounted to 82 MJ m⁻² (averages 5.3 W) between November 2000 and March 2001, which allows to increase arctic temperature around 0.15° C.

Therefore, the energy input to the arctic plain (ice surfaces of land and sea) through winter sublimation is important to climate and its modeling in the Arctic.

 International Arctic Research Center, University of Alaska Fairbanks, 930 Koyukuk Drive, Fairbanks, AK 99775, USA, Phone 907/474-5515, Fax 907/474-1578, y.harazono@uaf.edu

- Global Change Research Group, San Diego State University, 5500 Campanile Drive, San Diego, CA 92182, USA, Phone 619/594-6613, Fax 619/594-7831, oechel@sunstroke.sdsu.edu
- Ecosystem Gas Exchange Team, National Institute for Agro-Environmental Sciences, Kannondai 3-1-3, Tsukuba, 305-8604, Japan, Phone +81-29-838-8207, Fax +81-29-838-8211, amiyat@niaes.affrc.go.jp
- 4. National Institute for Agro-Environmental Sciences, 3-3-1 Kannondai, Tsukuba, 305-8604, Japan, Phone +81-29-838-8239, mmano@niaes.affrc.go.jp

Lightweight Shallow Ice Coring and Borehole Logging Can Provide Decadal- to Millenial-Scale Indicators of Climate Change Around the Arctic Basin

Robert L. Hawley University of Washington¹, **Edwin D. Waddington** University of Washington², **Joseph R. McConnell** University of Nevada³, **Dale P. Winebrenner** University of Washington⁴

Student Poster

Data from coring and borehole logging in ice caps (large or small) can add significant value to climate research programs by providing a longer time-scale view of important climatic indicators. While the length of the instrumental record is limited to about one hundred years, the length of the paleoclimate record from ice cores is limited only by the depth and relative accumulation rate of the ice-core site. For example, shallow (250 m) coring programs on the Devon Island Ice Cap have recovered annual- to decadal-resolution climate records more than 5,000 years long, while recent NASA-funded shallow and intermediate coring on the Greenland Ice Sheet has provided detailed spatial records of net accumulation and glaciochemistry over recent decades to centuries.

A new generation of lightweight drills for shallow coring allows a shallow (~10–50 m) ice core to be drilled, logged, and packed in a single day, and intermediate-depth cores (50–200 m) to be taken in a week. New continuous-melter analysis techniques allow rapid, high-resolution, precisely-coregistered multiparameter chemical analysis. The hole "left over" from the coring effort can be logged with various tools to further our understanding of past climate.

In particular, Borehole Optical Stratigraphy (BOS) is a technique for rapidly logging optical properties in ice which are directly linked to climate indicators. Using BOS, we can identify annual layers and melt horizons in an ice cap, measure vertical motion in

the ice, and potentially determine a density and grain-size profile. This information can be related to useful quantities for paleoclimate modeling such as temperature and precipitation. Chemical analyses of the extracted core can also provide paleoclimate time series, and together, all these techniques can provide a comprehensive picture of past climates, including both averages and extreme events.

A pan-arctic coring and logging program could efficiently extract paleoclimate records from many ice caps around the arctic basin, allowing analysis of the spatial patterns of paleoclimate. Within a single icecap, multiple coring sites can accurately characterize local climate zones, and gradients related to regional weather patterns and storm tracks, in order to place that ice cap in the context of the Arctic as a whole.

- 1. Earth and Space Sciences, University of Washington, 63 Johnson Hall, Seattle, WA 98195, USA, Phone 206/616-5393, Fax 206/543-0489, bo@u.washington.edu
- 2. Earth and Space Sciences, University of Washington, Box 351650, Seattle, WA 98195, USA, Phone 206/543-4585, Fax 206/543-0489, edw@geophys.washington.edu
- Desert Research Institute, University of Nevada, 2215 Raggio Parkway, Reno, NV 89512, USA, Phone 775/673-7348, Fax 775/673-7363, jmcconn@dri.edu
- Applied Physics Laboratory, University of Washington, 1013 NE 40th Street, Seattle, WA 98195, USA, Phone 206/543-1393, Fax 206/616-3142, dpw@apl.washington.edu

In Search of the Younger Dryas at Elikchan Lake, Northeast Siberia

Heather D. Heuser University of Washington¹, Pat M. Anderson University of Washington², Linda B. Brubaker University of Washington³, Ronald S. Sletten University of Washington⁴, Thomas A. Brown Lawrence Livermore National Laboratory⁵, Anatoly V. Lozhkin Russian Academy of Sciences⁶

Student Poster

The Younger Dryas (YD) was a late Pleistocene climatic oscillation that occurred approximately 11,000–10,000 ¹⁴C yr B.P. (13,000–11,500 cal yr B.P.), after a millennium of post-glacial climate amelioration. Characterized by dramatic and abrupt climatic cooling over much of the world, the YD has generated a great deal of scientific interest, particularly due to its extremely rapid termination. The global distribution of the YD signal has been the focus of much attention, as an understanding of global geographic extent is essential for determining the mechanisms and causes of paleoclimatic change. Such an understanding is extremely valuable in the face of future climate change, as climatic patterns and ecosystem responses seen in the past can help predict how different components of the climate system might react in the future.

Although the YD has been referred to as a global event, analysis of paleo-data indicates that not all high latitudes experienced a climatic response to the YD. In Beringia, the area encompassing northeast Siberia, Alaska, and northwest Canada, the YD signal is complex. Far western Beringia and southern areas of eastern Beringia appear to register dramatic cooling during the YD; northern and interior areas of eastern Beringia register a mixed signal; and most of western Beringia shows uninterrupted warming into the Holocene, with the exception of Wrangel Island where its appears to have been warmer and wetter than present during the YD. Importantly, however, many of the studies conducted in western Beringia were not of high enough resolution to have recorded the brief and abrupt climatic event of the YD, or they did not have well-constrained dating control. To address this issue, this study uses a multi-proxy, high resolution analysis to identify any YD signal in a sediment core taken from Elikchan Lake, northeast Siberia. The sediment core was analyzed for sediment magnetic susceptibility, grain size, fossil pollen assemblage, organic carbon content, and biogenic silica content at approximately one-hundred-year intervals. Interestingly, the data show a strong signal marking the glacial to interglacial transition but they do not reflect any abrupt changes that would be expected for a YD event.

- College of Forest Resources/Quaternary Research Center, University of Washington, 19 Johnson Hall, Box 351360, Seattle, WA 98195, USA, Phone 206/543-5777, Fax 206/543-3836, hdheuser@u.washington.edu
- 2. Earth and Space Sciences/Quaternary Research Center, University of Washington, 19 Johnson Hall, Box 351360, Seattle, WA 98195, USA, Phone 206/543-1166, Fax 206/543-3836, pata@u.washington.edu
- College of Forest Resources, University of Washington, Box 352100, Seattle, WA 98195, USA, Phone 206/543-5778, Ibru@u.washington.edu
- Earth and Space Sciences/Quaternary Research Center, University of Washington, 19 Johnson Hall, Box 351360, Seattle, WA 98195, USA, Phone 206/543-1166, Fax 206/543-3836, sletten@u.washington.edu
- Center for Accelerator Mass Spectrometry, Lawrence Livermore National Laboratory, 7000 East Avenue, Livermore, CA 94550, USA, Phone 925/423-8507, Fax 925/423-7884, tabrown@llnl.gov
- North East Interdisciplinary Research Institute, Far East Branch, Russian Academy of Sciences, 16 Portovaya Street, Magadan, 685000, Russia, Phone +7-413-223-0051, lozhkin@neisri.magadan.ru

Consideration of Permafrost Thaw as a Significant Contributor to Increasing Eurasian Arctic River Discharge

Robert M. Holmes Marine Biological Laboratory¹, **James W. McClelland** Marine Biological Laboratory², **Bruce J. Peterson** Marine Biological Laboratory³

Examination of long-term discharge records has shown that the combined discharge from the six largest Eurasian arctic rivers (Yenisey, Lena, Ob, Pechora, Severnaya Dvina, Kolyma) increased 7% from 1936–99. Thus, these six rivers now contribute on average 128 km³/y more freshwater to the Arctic Ocean now than they did when discharge monitoring began in the 1930s. Projection of arctic river discharge trends into the future, including possible implications for ocean circulation and climate, depend in large part on the causes of the observed increase. Possible explanations for the observed discharge trend include increased precipitation due to global warming, changes in disturbance regimes involving fires and forestry, dam construction and operation, and thawing of permafrost.

Here we focus on the potential role of permafrost thaw as a significant contributor to the observed trend. If permafrost was making a significant contribution to the observed increase in discharge in these large Eurasian arctic rivers, we might expect that watersheds with the most permafrost would show the biggest increase in runoff. No such pattern is apparent. In fact, the river with the most permafrost in its watershed (Kolyma River, 100% permafrost coverage) showed the least change in runoff, whereas the Severnaya Dvina River (with no permafrost in its watershed) had one of the largest increases. Furthermore, increases in active-layer depth that would be needed to support the observed increase in discharge (assuming all the thawed water was available for discharge-an unlikely scenario) are large (several meters over the entire 4.3 x 106 km² area of permafrost in these six watersheds), and much greater than has been observed. Therefore, we conclude that permafrost thaw is not a significant contributor to the observed long-term increase in Eurasian arctic river discharge.

- The Ecosystems Center, Marine Biological Laboratory, 7 MBL Street, Woods Hole, MA 02543, USA, Phone 508/289-7772, Fax 508/457-1548, rholmes@mbl.edu
- The Ecosystems Center, Marine Biological Laboratory, 7 MBL Street, Woods Hole, MA 02543, USA, Phone 508/289-7742, Fax 508/457-1548, jmcclelland@mbl.edu
- The Ecosystems Center, Marine Biological Laboratory, 7 MBL Street, Woods Hole, MA 02543, USA, Phone 508/289-7484, Fax 508/457-1548, peterson@mbl.edu

Carbon Storage and the Role of Cryoturbation in the High Arctic: Thule, Greenland

Jennifer L. Horwath University of Washington¹, Ronald S. Sletten University of Washington²

Student Poster

Cryoturbation, a suite of physical processes that mix, heave, and thrust material, is common to most soils of the high Arctic. This process is likely to influence carbon cycling by burying carbon to depth and exposing previously buried carbon. Cryoturbation is controlled largely by three factors: the frequency and rate of freeze-thaw cycles, soil moisture, and soil texture. The first two factors may be altered due to anticipated increased warming and precipitation, which is predicted to be drastic in the high Arctic. Carbon storage in the high Arctic is largely unknown, and current estimates are based primarily on the upper 20–25 cm of soil (Bliss and Matveyeva, 1992). Our research, based on subsurface exposures and patterned ground features, will provide a more complete assessment of the amount of carbon stored at depth in the high Arctic and the role of cryoturbation in soil carbon accumulation.

Fieldwork began in summer of 2003 at the Thule Air Base in northwest Greenland (76°N, 68°W) and sampling was conducted in three vegetation community types: polar desert, polar semi-desert, and fens. Soil samples will be analyzed for particle size distribution and carbon content, and a selection of samples ¹⁴C dated to estimate long-term soil carbon turnover rates. Future sampling will be conducted on silicate- and carbonate-dominated parent material along elevation-moisture transects of the three community types to capture carbon variations that may occur in lithology, topography, and community.

This research is a component of a multidisciplinary, multi-university National Science Foundation (NSF) biocomplexity project (#0221606) studying the interactions of physical, chemical, and biological processes in controlling carbon cycling in the high Arctic. Impacts of our combined results will provide better estimates of carbon storage and its potential release or sequestration in high-arctic soils.

- Department of Earth and Space Sciences, University of Washington, Box 351310, Seattle, WA 98195, USA, Phone 206/543-1166, Fax 206/543-3836, horwath@u.washington.edu
- Department of Earth and Space Sciences, University of Washington, Box 351310, Seattle, WA 98195, USA, Phone 206/543-0571, Fax 206/543-3836, sletten@u.washington.edu

Extreme Runoff Events in Arctic Alaska

Douglas L. Kane University of Alaska Fairbanks¹, **Larry D. Hinzman** University of Alaska Fairbanks², **James P. McNamara** Boise State University³, **Daqing Yang** University of Alaska Fairbanks⁴

Past history has shown that a warmer climate produced greater precipitation (greater turnover in atmospheric moisture) in the high latitudes. This increased precipitation could fall as rain or snow. Obviously, greater snowfall was required to produce the ice sheets. Presently, only one-third of the annual precipitation falls as snow in northern Alaska. However, every spring during ablation a significant runoff event occurs, often the largest event of the year. In July 1999 and August 2002, two large summer precipitation events occurred that produced summer floods four times greater than the maximum snowmelt floods previously measured.

It has been documented that the Arctic is getting warmer, primarily in the winter. It has not been documented that there has been an increase in precipitation. Existing precipitation data in the Arctic is both limited and of questionable quality. Snowmelt runoff magnitudes for a given watershed are a function of the snow water equivalent and the climate (sustained or intermittent melt). Rainfall precipitation magnitudes are a function of atmospheric conditions and how much moisture can be held in an air mass. With a warmer environment, will we see more extreme precipitation events and are the two large floods observed in 1999 and 2002 an indication of increasing precipitation?

- 1. Water and Environmental Research Center, University of Alaska Fairbanks, PO Box 755860, Fairbanks, AK 99775, USA, Phone 907/474-7808, Fax 907/474-7979, ffdlk@uaf.edu
- Water and Environmental Research Center, University of Alaska Fairbanks, Fairbanks, AK 99775, USA, Phone 907/474-7331, Fax 907/474-7979, ffldh@uaf.edu

- 3. Geoscience Department, Boise State University, Mail Stop 1535, Boise, ID 83723, USA, Phone 208/426-1354, Fax 208/426-4061, jmcnamar@boisestate.edu
- 4. Water and Environmental Research Center, University of Alaska Fairbanks, Fairbanks, AK 99775, USA, Phone 907/474-2468, Fax 907/474-7979, ffdy@uaf.edu

Arctic Ungulates in a Changing Climate

David R. Klein University of Alaska Fairbanks

Arctic ungulates are faced with the challenges of adapting to cascading affects on their ecology of the changing climate and associated influences of human activities on their habitats. Adaptability has characterized caribou, reindeer, and muskoxen in the past, else they would not be so successful throughout much of the Arctic today. However, the influences of a changing climate affect the arctic vegetation that supports these herbivores. In summer, precipitation, soil moisture, heat input, and solar insolation ultimately affect plant productivity, and less directly, other components of arctic ecosystems. Forage quality is affected by changes in solar insolation via cloud cover and UV-B radiation. In winter, changing climate affects availability of forage to arctic ungulates through its influence on snow depth and density, icing events, and timing of onset and melt-off of snow cover.

Institute of Arctic Biology, University of Alaska Fairbanks, Fairbanks, AK 99775, USA, Phone 907/474-6674, Fax 907/474-6967, ffdrk@uaf.edu

R-ArcticNet v3.0 - A New and Improved River Discharge Database to Meet the Needs of High-Latitude Geoscientific Research

Richard B. Lammers University of New Hampshire¹, **Alexander I. Shiklomanov** University of New Hampshire², **Charles J. Vörösmarty** University of New Hampshire³

We report on a significant update to the R-ArcticNet database representing river discharge covering the entire pan-arctic region. R-ArcticNET v2 was released in 1999 with over 3,500 gauges and 90 thousand station years covering monthly observations up to the late 1980s (Russia) and the early 1990s (Canada and USA). We are now in the process of finalizing R-ArcticNET v3. This database has more than 5,000 stations and 128 thousand station years of data. Time series were expanded for many gauges up to 1999.

The database also documents the huge rise and subsequent decline of hydrological monitoring activities throughout the entire pan-Arctic during the second half of the 20th century. This observed decline in monitoring of the hydrological cycle parallels in many ways the overall downward trends in river monitoring around the globe. In many cases, the closure of gauges represents a large reduction in total monitored land area.

- 1. Water Systems Analysis Group, University of New Hampshire, Morse Hall 211, Durham, NH 03824, USA, Phone 603/862-4699, Fax 603/862-0587, Richard.Lammers@unh.edu
- 2. Water Systems Analysis Group, University of New Hampshire, Morse Hall 211, Durham, NH 03824, USA, Phone 603/862-4387, Fax 603/862-0188, sasha@eos.sr.unh.edu
- 3. Water Systems Analysis Group, University of New Hampshire, Morse Hall 211, Durham, NH 03824, USA, Phone 603/862-0850, Fax 603/862-0587, charles.vorosmarty@unh.edu

The Spatio-Temporal Pattern of Peatland Development in the Western Siberian Lowlands and the Potential Impact of Northern Peatlands on the Global Carbon Cycle

Glen M. MacDonald UCLA¹, Lawerence Smith UCLA², Konstantine V. Kremenetski UCLA³, Yongwei Sheng UCLA⁴, David Beilman UCLA⁵, Karen Frey UCLA⁶, Andrei A. Velichko Russian Academy of Science⁷

The largest northern peatland complex in the world is found in the Western Siberian Lowlands (WSL) and covers some 600,000 km². The development of highlatitude peatlands was an important component in postglacial landscape development and significantly impacted the hydrology, flora, fauna, and human occupants of the sub-arctic. In addition, peatland development influenced atmospheric carbon concentrations through the opposing impacts of sequestering carbon and generating methane. Understanding the temporal and spatial history of high-latitude peatlands is critical to understanding the dynamics of the global carbon cycle.

We radiocarbon dated the basal peats from eightyseven cores taken from 60°N to the arctic coastline in the WSL. Combined with existing Russian radiocarbon dates this provided over one hundred age estimates for the initial formation of peatlands in the WSL. In order to develop a circumpolar history of peatland initiation we collated published basal radiocarbon dates from subarctic peatlands in North America and Eurasia. The results indicate that subarctic peatland development commenced in the early Holocene—by around 11,500-11,000 cal yr B.P. in the WSL and some ice-free areas of North America. This period of initial peatland development also coincides with the development of northern boreal forest in Siberia.

Peatland initiation in the WSL does not show a strong latitudinal or longitudinal pattern. In contrast, the southern fringes of the current peatland zone in central Canada mainly developed in the late Holocene. Carbon analysis of the WSL cores and the GIS based analysis of our data and older Russian peat depth data provide a new peat carbon pool estimate of 70.2 Pg C for the WSL. This value is highly conservative because like previous investigators we do not consider thin peats (<50 cm) in our inventory and we conservatively assume 52% peat organic carbon content. However, even at 70.2 Pg C the WSL represents a substantial Holocene carbon sink, averaging 6.1 Tg C yr⁻¹ over the past ~11.5 ka. However, a strong peak in peatland initiation in the WSL between 11,500 and 9,000 cal yr B.P. also coincides with increased levels of atmospheric methane attributable to high-latitude sources in the Northern Hemisphere. The release of carbon from long-term storage in northern peatlands, particularly if it involved the generation of methane, would have a significant impact upon atmosphic carbon and climate change.

- Department of Geography, UCLA, 405 Hilgard Ave., Los Angeles, CA 90095, USA, Phone 310/825-1071, Fax 310/206-5976, macdonal@geog.ucla.edu
- Department of Geography, UCLA, 405 Hilgard Ave., Los Angeles, CA 90095, USA, Phone 310/825-3154, Fax 310/206-5976, Ismith@geog.ucla.edu
- 3. Department of Geography, UCLA, 405 Hilgard Ave., Los Angeles, CA 90095, USA
- 4. Department of Geography, UCLA, 405 Hilgard Ave., Los Angeles, CA 90095, USA, ysheng@geog.ucla.edu
- Department of Geography, UCLA, 405 Hilgard Ave., Los Angeles, CA 90095, USA, Phone 310/206-2261, Fax 310/914-9008, dbeilman@ucla.edu
- Department of Geography, UCLA, 405 Hilgard Ave., Los Angeles, CA 90095, USA, Phone 310/206-2261, Fax 310/206-5976, frey@ucla.edu
- Laboratory of Evolutionary Geography, Institute of Geography, Russian Academy of Science, Staromonetny Street 29, Moscow, 109017, Russia

High-Resolution Imagery and Terrain Model for Collaborative Research of Environmental Change at Barrow, Alaska

William F. Manley University of Colorado¹, Leanne R. Lestak University of Colorado², Craig E. Tweedie Michigan State University³, James A. Maslanik University of Colorado⁴

A broadly collaborative effort is nearly complete for creation and distribution of high-quality geospatial datasets to benefit research concentrated near Barrow, northernmost Alaska. The data include: OrthoRectified Radar Imagery (ORRI, 1.25 m pixels), a Digital Elevation Model (DEM, 5 m grid cells with <1 m vertical accuracy), and QuickBird satellite imagery (70 cm panchromatic; 2.8 m multispectral). The airborneradar and satellite imagery were successfully acquired in late July and early August 2002. The data are currently being finalized by Intermap Technologies and DigitalGlobe. Release at full resolution to NSFfunded researchers, and at reduced resolution to the public, is expected by December 2003 (see http:// instaar.colorado.edu/QGISL/barrow_high_res).

The spatial datasets are more precise, accurate, and useful than previously available data layers. The stateof-the-art, remote-sensing products will overcome obstacles of differing map projections, datums, resolution, extent, timeframe, accuracy, data format, and accessibility. The data will provide a long-lasting, common base for orthorectifying and georegistering other GIS data and imagery, and will establish a temporal baseline for decades of change-detection studies. Beyond education and outreach, the data should promote quantitative analysis, modeling, and collaboration in the fields of: ecosystem classification, health, and dynamics; terrestrial-atmospheric fluxes of greenhouse gases; natural and anthropogenic landscape dynamics; archeology; stream and thawlake hydrology and change; coastal flooding; coastal erosion; permafrost melting; and other environmental responses to unprecedented arctic warming. These societally relevant topics can be addressed in new

ways and with greater success using shared digital topography and imagery.

- Institute of Arctic and Alpine Research, University of Colorado, Campus Box 450, Boulder, CO 80309-0450, USA, Phone 303/735-1300, Fax 303/492-6388, William.Manley@colorado.edu
- CIRES, University of Colorado, Campus Box 216, Boulder, CO 80309-0216, USA, Phone 303/492-5802, Fax 303/492-5070, lestak@cses.colorado.edu
- Arctic Ecology Laboratory, Michigan State University, 224 North Kedzie Hall, East Lansing, MI 48824-1031, USA, Phone 517/355-1285, Fax 517/432-2150, tweedie@msu.edu
- Aerospace Engineering Sciences, University of Colorado, Campus Box 431 CCAR, Boulder, CO 80309-0429, USA, Phone 303/492-8974, Fax 303/492-2825, james.maslanik@colorado.edu

Trends and Variability in Pan-Arctic Springtime Thaw Monitored with Spaceborne Microwave Remote Sensing

Kyle C. McDonald Jet Propulsion Lab¹, **John S. Kimball** University of Montana², **Eni Njoku** Jet Propulsion Lab³, **Steven W. Running** University of Montana⁴

Land surface seasonal transitions between predominantly frozen and thawed conditions occur each year over roughly 50 million square kilometers of Earth's Northern Hemisphere, profoundly affecting surface meteorological conditions, ecological trace gas dynamics, and hydrologic activity. Spatial and temporal variability in the timing of spring thaw is a major driver of regional vegetation activity and net carbon exchange with the atmosphere at high northern latitudes.

The ability to quantifiably apply multi-year observations of landscape freeze-thaw status of one- to two-day temporal fidelity to ecosystem process studies in high-latitude regions will allow improved assessment of modeled processes for long-term monitoring. We employ radar backscatter measurements from the SeaWinds-on-QuikSCAT scatterometer and brightness temperature measurements from the Special Sensor Microwave Imager (SSM/I) and the Scanning Multichannel Microwave Radiometer (SMMR) to examine trends in the timing of springtime thaw across the pan-boreal high latitudes since 1979. We apply a temporal discrimination technique to these data sets to examine the timing of significant springtime thaw events across the Arctic Basin and Alaska. We apply data from biophysical monitoring stations to quantify the sensitivity to surface freeze-thaw state transitions and associated vegetation biophysical processes under a variety of terrain and landcover conditions. We develop a time series of landscape freeze-thaw products at regional and pan-boreal scales across multiple years. These time series products demonstrate the highly complex spatial and temporal nature associated with these critical processes.

Results show a trend toward an advance in pan-boreal springtime thaw over the past years, corroborating similar findings relating to advance in vegetation green-up. The continued capability for monitoring seasonal freeze-thaw cycles across the panboreal region provides a means for assessing interannual variability and, eventually, longer-term trends in ecosystem function.

This work was performed at the Jet Propulsion Laboratory, California Institute of Technology, and the University of Montana under contract with the National Aeronautics and Space Administration.

- Terrestrial Science Research Element, Jet Propulsion Lab, Mail Stop 300-233, 4800 Oak Grove Drive, Pasadena, CA 91001, USA, Phone 818/354-3263, Fax 818/354-9476, kyle.mcdonald@jpl.nasa.gov
- Flathead Lake Biological Station, University of Montana, 311 BioStation Lane, Polson, MT 59860, USA, Phone 406/982-3301, Fax 406/982-3302, johnk@ntsg.umt.edu
- Terrestrial Science Research Element, Jet Propulsion Lab, Mail Stop 300-233, 4800 Oak Grove Drive, Pasadena, CA 91001, USA, Phone 818/354-3693, Fax 818/354-9476, eni.g.njuku@jpl.nasa.gov
- NTSG, College of Forestry and Conservation, University of Montana, Missoula, MT 59812, USA, Phone 406/243-6311, Fax 406/243-4510, swr@ntsg.umt.edu

Warm Times/Cold Times in Iceland: Are the Last 500 Years Representative of Holocene Climate Variability?

Gifford H. Miller University of Colorado¹, **Aslaug Geirsdottir** University of Iceland², **Jessica Black** University of Colorado³

Situated at the boundary between major oceanic and atmospheric circulation systems, Iceland occupies a strategic position to monitor climate across much of the northern North Atlantic region. Estimates from historical records suggest Little Ice Age summers may have been 3° to 4° C colder than present, half the full glacial/interglacial temperature change for most of the planet. Erosion rates in the basaltic terrain of Iceland are relatively high, and many Icelandic lakes have thick lacustrine sequences that have accumulated over the past 10,000 to 15,000 years. The sediment records in deep Icelandic lakes are 15- to more than 50 m thick, and provide high-resolution archives of environmental change. To capitalize on these archives we used NSF's GLAD-200 coring system to recover continuous sediment cores from three deep lakes in Iceland during the summer of 2003. Hestvatn records changes in the southern lowlands, Hvitarvatn is a glacier-dominated lake that records the status of Langjökull, one of the largest ice caps on Iceland, and Haukadalsvatn records changes in northern Iceland.

We propose to address arctic warmth on three fronts: 1) To reconstruct the status of Iceland's ice caps from changes in the physical properties of sediment accumulating in glacier-dominated lakes. Ice cap modeling will provide quantitative estimates of past summer warmth consistent with our reconstruction of the ice cap derived from the lake sediment study. 2) To reconstruct the d¹⁸O of precipitation from the d¹⁸O of chironomid (midge) head capsules, a common constituent of arctic lake sediment. d¹⁸O of arctic precipitation is highly correlated with mean annual air temperature, providing quantitative temperature reconstructions. Chironomid d18O provides quantitative estimates of past air temperatures from arctic lakes, and circumvents persistent problems with low pollen productivity at high latitudes and with

plant immigration delays. Changes in chironomid assemblages in the same sediment cores, tied to an Icelandic training set, will provide an independent estimate of summer temperature. 3) We will utilize paleoproductivity indices from Hestvatn and Haukadalsvatn to reconstruct the range of natural climate variability in a south-north transect across Iceland.

Preliminary results from Hvitarvatn indicate that calving glaciers entered the lake only during the Little Ice Age. Ice cap erosion appears to have been active through much of the middle and late Holocene, but environmental conditions were different in the early Holocene. The upper portions of the Hvitarvatn cores are varved, and variations in varve thickness will provide annual records of summer temperature variations over the past 1,000 to 2,000 years. Diagnostic tephras aid the geochronology.

- Institute of Arctic and Alpine Research and Geological Sciences, University of Colorado, Campus Box 450, Boulder, CO 80309-0450, USA, Phone 303/492-6962, Fax 303/492-6388, gmiller@colorado.edu
- Department of Geosciences, University of Iceland, Jardfraedahus Haskolans, Reykjavik, IS-101, Iceland, Phone +354-525-4477, Fax +354-525-4499, age@rhi. hi.is
- Institute of Arctic and Alpine Research and Geological Sciences, University of Colorado, Campus Box 450, Boulder, CO 80309-0450, USA, Phone 303/492-5084, Fax 303/492-6388, JBlack@colorado.edu

The SEARCH for New DEMs in the Arctic

Matt Nolan University of Alaska Fairbanks

In recent years, nearly all of Earth's land surface below 60°N latitude (including Antarctica) has been remapped topographically using modern techniques, resulting in digital elevation models (DEMs) with significantly greater accuracy and resolution than are now available in the Arctic. Accurate DEMs are essential to nearly every study that involves physical processes acting on land, and this case is even more true in the Arctic. Here, slight differences in aspect and slope can greatly affect biological, hydrological, and thermal dynamics, much more so than in temperate latitudes. Further, arctic topography has the potential to greatly change in response to climate warming, due to subsidence and thermokarst. Yet the highestresolution DEMs available to scientists for Alaska are based on fifty-year-old maps and made with twenty-year-old digitizing techniques (roughly 60 m x 90 m postings); they often do not meet the USGS' own internal standards for accuracy. DEMs at even this coarse resolution are not commonly available for most of the remaining Arctic. It could be argued that the arctic region of planet Mars has DEMs that are easier to obtain and have better spatial continuity than the arctic region of planet Earth. As scientists involved with the first coordinated inter-agency effort to study the effects and feedbacks of climate change in the Arctic, I believe that we owe it to our sponsors and to future generations of scientists to push for the acquisition and utilization of new high-resolution and high-accuracy DEMs of Alaska and the Arctic for our research.

The technology now exists to rapidly and efficiently acquire new DEMs of the Arctic at accuracies and resolutions roughly one order of magnitude better than currently available, namely 5-meter postings with better than 2-meter vertical accuracy. These airborne SAR interferometric systems also deliver an associated ortho-rectified image at 1.25-meter posting, which can be fused with free Landsat imagery to create color images with stunning detail. This poster will present examples from four independent applications demonstrating how such DEMs can significantly improve our understanding of important arctic processes.

- Arctic Hydrology: New DEMs have allowed us to create accurate stream channel networks used in modeling, and analyze tundra ponds and pingos with unprecedented accuracy.
- Arctic Soil Moisture: New DEMs allow us, for the first time, to extract a soil moisture signal using SAR interferometry, by reducing the noise created by uncertainty in topography.
- Arctic Glaciology: Measurement of ice volume change in the Arctic can be done more efficiently by repeat acquisitions of DEMs, with much higher spatial coverage and accuracy than is possible with field work alone.
- Arctic Tectonics: High-accuracy displacement maps of the recent M7.9 rupture of the Denali fault in Alaska were made possible using SAR and new DEMs.

Water and Environmental Research Center, University of Alaska Fairbanks, 455 Duckering Bldg, Fairbanks, AK 99775, USA, Phone 907/474-2467, Fax 907/474-7979, matt.nolan@uaf.edu

Ecosystem Carbon Fluxes in Response to Experimental Warming Along Arctic Climate Gradients: Using the ITEX Network to Test Climate Change Responses

Steven F. Oberbauer Florida International University¹, Craig E. Tweedie Michigan State University², Jeffrey M. Welker Colorado State University³, Greg H. Henry University of British Columbia⁴, Marilyn Walker University of Alaska Fairbanks⁵, Patrick J. Webber Michigan State University⁶, Jace T. Fahnestock Colorado State University⁷, Elizabeth Elmore Florida International University⁸, Andrea Kuchy Florida International University⁸, Gregory Starr Florida International University⁹

Climate warming in the Arctic is expected to strongly affect the carbon balance of tundra ecosystems, but responses to warming undoubtedly will differ substantially among the different ecosystems in the Arctic. Although originally designed to evaluate warming effects on phenology and growth of individual plants and later communities, the standardized International Tundra Experiment (ITEX) warming treatments represent an outstanding opportunity to examine ecosystem function in response to warming across temperature and moisture gradients. As part of the North American ITEX project (NATEX), we initiated measurement of carbon fluxes on the ITEX warming experiments across the latitudinal and moisture gradients represented by our sites (Alexandra Fiord, Barrow, Atqasuk, and Toolik). Alexandra Fiord is a high-arctic oasis; Barrow has a coastal high-arctic climate regime, whereas regimes of Atgasuk and Toolik are low-arctic continental. Fluxes were assessed using static chamber techniques conducted over 24-hour periods sampled regularly throughout the summer of two or three years at all sites. At Toolik, warming increased carbon losses at

both moist and dry sites. In contrast, at both Atqasuk and Barrow, warming increased carbon uptake at wet sites and increased carbon losses from dry sites. At Alexandra Fiord, warming increased uptake at moist sites, but for both wet and dry sites the response depended on the sample year. In both wet and dry sites in Alaska, warming increased gross photosynthetic uptake, even in sites that had greater net carbon losses with warming. The results indicate that the respiration response to warming determines whether the carbon balance of a site becomes more positive or negative with warming.

- Department of Biological Sciences, Florida International University, University Campus Park, Miami, FL 33199, USA, Phone 305/348-2580, Fax 305/348-1986, oberbaue@fiu.edu
- Department of Botany and Plant Pathology Arctic Ecology Laboratory, Michigan State University, 24 North Kedzie Hall, East Lansing, MI 48824, USA, Phone 517/355-1285, Fax 517/432-2150, tweedie@msu.edu
- Natural Resource Ecology Lab, Colorado State University, Fort Collins, CO 80523, USA, Phone 970/491-1796, Fax 970/491-1965, jwelker@nrel.colostate.edu
- 4. Department of Geography, University of British Columbia, 1984 West Mall, Vancouver, BC V6T 1Z2, Canada, Phone 604/822-2985, Fax 604/822-6150, ghenry@geog.ubc.ca
- 5. School of Agriculture and Land Resources Management, University of Alaska Fairbanks, PO Box 756780, Fairbanks, AK 99775-6780, USA, Phone 907/474-2424, Fax 907/474-6251, ffmdw@uaf.edu
- Department of Botany and Plant Pathology, Michigan State University, 100 North Kedzie Hall, East Lansing, MI 48824-1031, USA, Phone 517/355-1284, Fax 517/432-2150, webber@msu.edu
- Natural Resource Ecology Laboratory, Colorado State University, Fort Collins, CO 80523-1499, USA, Phone 970/491-5262, Fax 970/491-1965, jace@nrel.colostate.edu
- 8. Department of Biological Sciences, Florida International University, University Park, Miami, FL 33199, USA
- Biological Sciences, Florida International University, Miami, FL 33199, USA, Phone 305/348-2201, Fax 305/348-1986, gstarr01@servms.fiu.edu

Rain-On-Snow Events Impact Soil Temperatures and Affect Ungulate Survival

Jaakko Putkonen University of Washington

Field data from Spitsbergen and numerical modeling reveal that rain-on-snow (ROS) events can substantially increase sub-snowpack soil temperatures. However, ROS events have not previously been accounted for in high-latitude soil thermal analyses. Furthermore such events can result in widespread die-offs of ungulates due to soil surface icing. The occurrence of Spitsbergen ROS events is controlled by the North Atlantic Oscillation. Globally, atmospheric reanalysis data show that significant ROS events occur predominantly over northern maritime climates, covering 8.4 x 106 km². Under a standard climatechange scenario, a global climate model predicts a 40% increase in the ROS area by 2080–89.

Quaternary Research Center and Department of Earth and Space, University of Washington, MS 351310, Seattle, WA 98195, USA, Phone 206/543-0689, Fax 206/543-0489, putkonen@u.washington.edu

Linking Cassiope tetragona Growth and Reproduction to High Arctic Cimate and the Arctic Oscillation

Shelly A. Rayback University of British Columbia¹, **Greg H. Henry** University of British Columbia²

In this study, we report the initial results of an investigation of the relationships between *Cassiope tetragona* growth and reproduction chronologies from sites on central Ellesmere Island, Canada, with climate variables recorded at the Eureka High Arctic Weather Station (HAWS) (1948–96) and the summer Arctic Oscillation index (AOS) (1948–96). Using modified dendrochronological techniques, annual growth and reproduction chronologies were developed for sites at Hot Weather Creek (HWC) and Alexandra Fiord (AF), Ellesmere Island.

Correlation analysis showed that, in general, the AF and HWC chronologies were positively correlated with average air temperature and negatively correlated with total monthly precipitation at Eureka HAWS during the growing season (June-Sept). In addition, the chronologies were negatively associated with the AOS index for the period 1948–96. Furthermore, high AOS index values were negatively correlated with average air temperature and positively correlated with total precipitation during the growing season. High AOS index values appear to be associated with a small decrease in C. tetragona growth and reproduction from 1948–96. Thus, when the AOS index is in the positive phase (high index values), cooler and wetter conditions may predominate in the Canadian Arctic during the growing season, which in turn may lead to reduced growth in C. tetragona. Future investigations will address the relationship between C. tetragona growth and reproduction and phase changes in the AOS index values throughout the 20th century.

- 1. Department of Geography, University of British Columbia, 1984 West Mall, Vancouver, BC V6T 1Z2, Canada, Phone 206/352-3849, rayback@interchange.ubc.ca
- Department of Geography, University of British Columbia, 1984 West Mall, Vancouver, BC V6T 1Z2, Canada, Phone 604/822-2985, Fax 604/822-6150, ghenry@geog.ubc.ca

Relationship Between Plant Biomass and Arctic Tundra Bioclimate Subzones, Based on the Circumpolar Arctic Vegetation Map

Martha Raynolds University of Alaska Fairbanks¹, J.C. Burian University of Michigan^{2*}, Donald (Skip) Walker University of Alaska Fairbanks³, Hilmar Maier University of Alaska Fairbanks⁴

The Circumpolar Arctic Vegetation Map (CAVM) was used to analyze the relationship between plant biomass and arctic tundra bioclimate subzones. The AVHRR satellite data on which the map was based were used to calculate NDVI (normalized difference vegetation index). NDVI was in turn used to calculate aboveground plant biomass (phytomass), based on clip harvest data.

Five bioclimate subzones of the Arctic Tundra Zone were mapped: A through E, from north to south. Average phytomass density increases from subzone A to E, but not as much as would be expected in subzone C. Phytomass density increases 80-100% with each subzone change to the south, except for subzone C where the increase is only half as much. This is partly due to higher average elevation in subzone C compared with other subzones. Phytomass density in the Arctic decreases with elevation, even without controlling for subzones. Another factor is the large area of subzone C that occurs in Canada. Canada, Svalbard, and Greenland, which were all recently glaciated, have lower phytomass densities in all subzones than Alaska and Russia, which were mostly unglaciated.

In conclusion, bioclimate subzone alone is not a good predictor of phytomass. It is related to phytomass on zonal sites, but factors such as elevation and glacial history also play a large role in controlling phytomass. All of these factors were combined in the intergrated mapping process which was used to map the vegetation units of the CAVM. *A large portion of this analysis was completed by Jonathan Burian as part of a Research Experience for Undergraduates (REU) summer project.

- 1. Institute of Arctic Biology, University of Alaska Fairbanks, AK 99775, USA, Phone 907/474-2459, Fax 907/474-6967, fnmkr@uaf.edu
- 2. University of Michigan, Ann Arbor, MI 48109, USA jburian@umich.edu
- 3. Institute of Arctic Biology, University of Alaska Fairbanks, AK 99775, USA, Phone 907/474-2459, Fax 907/474-6967, ffdaw@uaf.edu,
- 4. Institute of Arctic Biology, University of Alaska Fairbanks, AK 99775, Phone 907/474-2459, Fax 907/474-6967, fnham@uaf.edu

Spatial Variability of the Active-layer Thickness: Observations, Analysis, and Modeling

Nikolay I. Shiklomanov University of Delaware¹, **Frederick E. Nelson** University of Delaware²

The uppermost layer of seasonal thawing above permafrost (the active layer) is an important regulator of energy and mass fluxes between the surface and the atmosphere in the polar regions. A major difficulty in predicting and mapping active-layer thickness stems from its large spatial variability over a wide range of geographic scale, in response to many interacting climatic and terrestrial factors. Here we address the problem of spatial and temporal variability of activelayer thickness over a wide range of scales, and the landscape-specific effects of this variability in several environmental settings.

Data from eight years of extensive, spatially oriented field investigations conducted in northcentral Alaska are used to examine regularities in thaw depth for several landscape types and to provide a comprehensive evaluation of spatial and temporal active-layer variability under contemporary climate. The results can be used to facilitate detailed characterization of active-layer thickness at small geographical scale, to evaluate currently available spatially distributed permafrost models, and bridge a critical gap between models of climate-permafrost interactions and localized thaw-depth measurements.

- Geography, University of Delaware, 216 Pearson Hall, Newark, DE 19716, USA, Phone 302/831-1314, Fax 302/831-2294, shiklom@udel.edu
- Geography, University of Delaware, 216 Pearson Hall, Newark, DE 19716, USA, Phone 302/831-0852, Fax 302/831-6654, fnelson@udel.edu

Toward Assessment of the Role of Physical/Chemical Processes in Soil Carbon Cycling in the High Arctic: Thule, Greenland

Ronald S. Sletten University of Washington¹, Birgit Hagedorn University of Washington², Jennifer L. Horwath University of Washington³, Bernard Hallet University of Washington⁴

The ice-free area of the high Arctic covers an area approximately two-thirds that of the low Arctic, and it contains approximately one order of magnitude less organic carbon, according to sparse available data. Due to cryoturbation, mineral and organic soil horizons are disrupted, and organic matter is transported to depth and mineral soil to the surface. It is assumed that increases in air temperature have strong impacts on high-arctic ecosystems, but lack of detailed information on coupling of physical, chemical, and biological processes in the upper soil surface (active layer) makes the assessment of the impact of climate change difficult.

In conjunction with ecological and microbiological investigations, our study focuses on the influence of physical processes (frost heave, textural sorting, gelifluction) on organic carbon storage and physical/ chemical weathering processes in high-arctic soils. The study area is located at the Thule Air Base on northwest Greenland (76°N, 68°W), where complete climate records from pre-1978 to the present indicate increases in air temperature and precipitation during the past nine years. The area is composed of carbonates, sandstone, basalt, and gneiss overlain by glacial drift deposits. Three major plant community types occur with increasing vegetation coverage: 1) polar desert, 2) polar semi-desert, and 3) polar fens. Sorted/unsorted nets, circles, and stripes are common surface expressions.

Two automated soil and microclimate stations for year-round monitoring of soil moisture and soil temperature, relative humidity, air temperature, incoming radiation, net radiation, wind speed and direction, and rain and snowfall were installed in polar desert and polar semi-desert sites. To account for changes in snow accumulation, summer rainfall and surface temperature, heating and watering experiments along with snow fences are set up and monitoring is performed in the fenced and control sites. The soil measurements are completed by discharge measurements of streams draining the study sites. To estimate weathering flux, soil and stream water will be collected during thaw season using suction lysimeter and analyzed for major and trace elements. Sr isotope ratios and stable isotopes of water and carbon will be used as tracers to quantify chemical and physical processes. To better assess the carbon content in high-arctic soils and its relation to cryoturbation, lithology, and toposequences, soil pits will be excavated, sampled, and analyzed for grain size distribution, chemistry, and organic C and N content.

We will present an introduction and first results of our study that started this year with the first field campaign.

- Earth and Space Sciences, University of Washington, 19 Johnson Hall, Box 351360, Seattle, WA 98195, USA, Phone 206/543-0571, Fax 206/543-3836, sletten@u.washington.edu
- Earth and Space Sciences, University of Washington, 19 Johnson Hall, Box 351360, Seattle, WA 98195, USA, Phone 206/543-4571, Fax 206/543-3836, hagedorn@u.washington.edu
- Earth and Space Sciences, University of Washington, Johnson Hall 19, Box 351360, Seattle, WA 98195, USA, Phone 206/543-1166, Fax 206/543-3836, horwath@u.washington.edu
- Earth and Space Sciences, , 19 Johnson Hall, Box 351360, Seattle, WA 98195, USA, Phone 206/543-1166, Fax 206/543-3836, hallet@u.washington.edu

Paleolimnological Evidence for Recent Environmental Changes in Arctic Lakes from Northeastern European Russia

Nadia Solovieva University College London¹, Vivienne J. Jones University College London², John B. Birks University of Bergen³, Peter G. Appleby University of Liverpool⁴, Steve Brooks Natural History Museum⁵, Larisa E. Nazarova Natural History Museum⁶

General circulation models predict that warming in the Arctic will occur more rapidly than elsewhere, and there is growing evidence from palaeoclimatic studies that unprecedented climate warming has already taken place in many parts of the Arctic during the 20th century. Lake sediment records in these regions are especially useful in identifying the extent of warming.

Here we examine results from the Pechora region of the Russian Arctic and assess evidence for climate change. We have obtained surface sediment and short sediment cores from over thirty lakes in the Pechora and Usa basins which have been dated using a mixture of ²¹⁰Pb, Pu, and SCP profiles. Diatom and chironomid analyses have been used to determine the extent and direction of recent change, and SCP profiles have been used to assess the timing and extent of pollution. Diatom and chironomid floristic changes recorded in the sediments of the studied lakes over the past decade may have been caused by both climate warming and air-borne pollution or a combination of the two. A number of statistical methods were applied to evaluate the cause of the changes. Instrumental climate records were used to assess, statistically, the amount of variance in diatom and chironomid data explained by climate; comparisons with modern plankton data from these sites were used in an attempt to explain the causes of change.

 Geography, University College London, 26 Bedford Way, London, WC1H OAP, UK, Phone +44-207-679-5558, Fax +44-207-679-7565, nsolovie@geog.ucl.ac.uk

- Geography, University College London, 26 Bedford Way, London, WC1H OAP, UK, Phone +44-207-679-5558, Fax +44-207-679-7565, nsolovie@geog.ucl.ac.uk
- 3. Botanical Institute, University of Bergen, Allegaten 41 , Bergen, N-5007, Norway, John.Birks@bot.uib.no
- Mathematical Science, University of Liverpool, PO Box 147, Liverpool, L69 3BX, UK, appleby@liverpool.ac.uk
- Entomology, Natural History Museum, Cromwell Road, London, SW7 5BD, UK, S.Brooks@nhm.ac.uk
- Entomology, Natural History Museum, Cromwell Road, London, SW7 5BD, UK

In Situ Warming Chambers Stimulate Early Season Production of *Eriophorum vaginatum* Leaves and Roots

Patrick Sullivan Colorado State University¹, **Jeffrey M. Welker** Colorado State University²

Student Poster

We examined the effects of passive open-top warming chambers on weekly leaf and root production in a moist tussock tundra near Toolik Lake, Alaska. The warming of chamber air was broadly consistent with the magnitude and seasonality observed in recent decades throughout northwestern North America. Within the chambers, early-season leaf production rates were higher, maximum rates in each leaf cohort occurred earlier, and peak biomass was observed twenty days earlier than under ambient conditions. Consequently, plants within the chambers maintained more live leaf biomass during the period of highest photosynthetically active radiation. However, there was no evidence of a change in annual aboveground production. Similarly, early-season root production rates were higher, maximum production rates occurred earlier, and significantly greater live root biomass was observed by mid-July within the chambers. Consequently, plants within the chambers maintained more root biomass during the period of highest nutrient availability. Annual belowground production may have increased, as shown in previous laboratory experiments, but the evidence was tentative.

Rates of leaf and root production showed an inverse relationship under ambient conditions, but this broke down and became weakly positive in the chambers. In both instances the relationship persisted throughout the snow-free period. This may have been a response to chamber effects on either the availability of or the demand for resources. Regardless, our data suggest that open-top chambers improved plant resource economies and that the effect was sustained beyond the early-season period of maximum warming.

- Natural Resource Ecology Laboratory, Colorado State University, Fort Collins, CO 80523, USA, Phone 970/491-5630, Fax 970/491-1965, paddy@nrel.colostate.edu
- Natural Resource Ecology Laboratory, Colorado State University, Fort Collins, CO 80523, USA, Phone 970/491-1796, Fax 970/491-1965, jwelker@nrel.colostate.edu

Photography-based Measurements of the Expansion of Shrubs in Northern Alaska

Kenneth D. Tape University of Alaska Fairbanks¹, **Charles Racine** Cold Regions Research and Engineering Laboratory², **Matthew Sturm** Cold Regions Research and Engineering Laboratory³

Student Poster

In the late 1940s, several thousand low-altitude oblique aerial photographs were taken, covering the North Slope Uplands and Brooks Range regions of Alaska. Over the past four summers, 270 of the old photos have been repeated from helicopter. The area visible in the repeated photographs covers over 2,000 km², including sections of eighteen major drainages and areas of open tundra. With few exceptions, photos in which there were shrubs present in the 1940s show an increase in shrub size, patch density, and areal extent in the past fifty years. A grid system overlay has been used to analyze 150 of the photo pairs quantitatively. This analysis indicates an increase of 20 (provisional) km² in the areal coverage of shrubs. The photo analysis also shows that while alder is the most photographically conspicuous shrub contributing to the expansion, willow and birch are also involved. We are currently using data from aboveground shrub biomass harvests to translate the change in areal coverage of shrubs represented by the expansion into an increase in aboveground shrub biomass.

- 1. Geophysical Institute, University of Alaska Fairbanks, PO Box 80425, Fairbanks, AK 99708, USA, Phone 907/353-5171, Fax 907/353-5142, fnkdt@uaf.edu
- Cold Regions Research and Engineering Laboratory, 72 Lyme Road, Hanover, NH 03755, USA, Phone 603/646-4100, Fax 603/646-4785, cracine@crrel.usace.army
- 3. Cold Regions Research and Engineering Laboratory-AK, PO Box 35170, Fort Wainwright, AK 99703-0170, USA, Phone 907/353-5183, Fax 907/353-5142, msturm@crrel.usace.army.mil

Biocomplexity of Frost Boil Ecosystems: Models for Analyzing Self-Organization Across the Arctic Bioclimate Gradient

Donald (Skip) Walker University of Alaska Fairbanks

Frost boils are small, often regularly spaced, barren or sparsely vegetated circular patches that develop in the Arctic through processes of frost heave. They appear to be particularly sensitive to differences in climate. These features occur on most level surfaces with moderate site conditions and offer an opportunity to study the response of disturbed and undisturbed surfaces across the full arctic bioclimate gradient.

Frost-boil morphology varies dramatically across the arctic bioclimate gradient due to complex interactions between the physical and biological components of the system (ice lenses, soils, and vegetation). Biogeochemical cycling within the soil is affected by a combination of biological and physical processes operating within the boil. A vegetation succession model (ArcVeg) describes how vegetation responds to differences in climate and disturbance regimes. A differential frost-heave (DFH) model describes the physical processes involved in the self-organization of frost boils. A conceptual model shows how the strengths of the various interactions between the physical and biological components vary under different climate regimes. A major goal of the project is to link the physical and biological models to help explain how frost heave, in concert with the vegetation, responds to differences in climate and disturbance regimes.

Starting in 2002, a team of researchers from the U.S. and Canada began studying frost-boil ecosystems at a network of eleven study sites along a transect from Happy Valley, Alaska, to Ellef Ringnes Island, Canada, and at two sites in Russia. The interdisciplinary project has five major components: Climate and Permafrost, Soils and Biogeochemical Cycling, Vegetation, Ecosystem Modeling, and Education (See abstract by Gould and Walker regarding integrating frost-boil biocomplexity science and education). Vegetation, active layer, and snow depth have been mapped in eighteen 10×10 m grids. Climate stations, soil-heave monitoring, and detailed soils descriptions and analysis have been conducted at all the research grids.

Institute of Arctic Biology, University of Alaska Fairbanks, PO Box 757000, Fairbanks, AK 99775, USA, Phone 907/474-2460, Fax 907/474-2459, ffdaw@uaf.edu

The Circumpolar Arctic Vegetation Map: A Tool for Analysis of Change in the Arctic

Donald (Skip) Walker University of Alaska Fairbanks¹, **Martha Raynolds** University of Alaska Fairbanks², **Hilmar Maier** University of Alaska Fairbanks³

The Circumpolar Arctic Vegetation Map portrays the vegetation north of the arctic tree line. Here we present the map with an area analysis. Fifteen vegetation types are mapped based on the dominant plant growth forms. More detailed, plant-communitylevel information is contained in the database used to construct the map. The reverse side of the vegetation map has a false-color infrared image constructed from Advanced Very-High Resolution (AVHRR) satellite-derived data, and maps of bioclimate subzones, elevation, landscape types, lake cover, substrate chemistry, foristic provinces, the maximum normalized difference vegetation index (NDVI), and aboveground phytomass.

The vegetation map was analyzed by vegetation type and biomass for each country, bioclimate subzone, and floristic province. Biomass distribution was analyzed by means of a correlation between aboveground phytomass and the normalized difference vegetation index (NDVI), a remotesensing index of surface greenness. Biomass on zonal surfaces roughly doubles within each successively warmer subzone, from about 50 g m⁻² in Subzone A to 800 g m⁻² in Subzone E.

But the pattern of vegetation increase is highly variable, and depends on a number of other factors. The most important appears to be the glacial history of the landscape. Areas that were glaciated during the late Pleistocene, such as Canada, Svalbard, and Greenland, do not show such strong increases in NDVI with temperature as do areas that were not glaciated. Abundant lakes and rocky surfaces limit the greenness of these recently glaciated surfaces. The highest NDVI and phytomass are found in non-glaciated regions of Alaska and Russia. Soil acidity also affects NDVI patterns. In Subzone D, where the NDVI/soil acidity relationship has been studied most closely, NDVI is greater on acidic surfaces.

This has been attributed to fewer shrubs and higher proportion of graminoids (more standing dead sedge leaves) on the nonacidic surfaces. The trend of higher NDVI on acidic surfaces holds for subzones A, B, and C, and is probably caused by generally drier soils, with less production, on limestone-derived soils of the Canadian Arctic. The trend is less clear in Subzone E because of much fewer nonacidic surfaces, and the abundance of glacial lakes with low NDVI on the acidic shield areas of Canada. Future analyses of the circumpolar database will be directed at examining which geographic regions and vegetation types have shown the strongest increases, and how these are correlated with temporal temperature changes.

- 1. Institute of Arctic Biology, University of Alaska Fairbanks, PO Box 757000, Fairbanks, AK 99775-7000, USA, Phone 907/474-2460, Fax 907/474-2459, ffdaw@uaf.edu
- Institute of Arctic Biology, University of Alaska Fairbanks, PO Box 757000, Fairbanks, AK 99775-7000, USA, Phone 907/474-2459, Fax 907/474-2459, fnmkr@uaf.edu
- 3. Institute of Arctic Biology, University of Alaska Fairbanks, PO Box 757000, Fairbanks, AK 99775-7000, USA, Phone 907/474-1540, Fax 907/474-6967, fnham@uaf.edu

Coupling of Carbon and Water in High-Arctic Ecosystems

Jeffrey M. Welker Colorado State University¹, Ronald S. Sletten University of Washington², Bernard Hallet University of Washington³, Joshua Schimel University of California-Santa Barbara⁴, Birgit Hagedorn University of Washington⁵, Heidi Steltzer Colorado State University⁶, Patrick Sullivan Colorado State University⁷, Jennifer L. Horwath University of Washington⁸

We are quantifying the coupling of the carbon and water cycles and the interacting physical, chemical, and biological (PCB) processes that control C exchange between cold, dry, terrestrial ecosystems and the atmosphere. We are focusing on cold, dry ecosystems because: 1) understanding of carbon and water interrelationships and net C exchange is only rudimentary for this extreme environment, making it impossible to predict the vulnerability of this ecosystem to the expected anthropogenically exacerbated warming; 2) these tundra systems are sufficiently simple, allowing the quantification of all key components and the development of a systembehavior conceptual model, and 3) the vital role of unfrozen water in this cold, dry environment underlies the importance of thresholds (e.g., 0° C is a distinct threshold for water availability) and highly nonlinear interactions between PCB processes. Our discoveries will contribute to the understanding and the quantification of global carbon and water cycling, as well as to the understanding of extreme habitats on Earth.

We are focusing on three levels of biocomplexity. First, we quantify the seasonal changes in the coupling of C and water at the leaf and ecosystem scales using in situ isotopic (d¹³C and d¹⁸O) approaches. Second, we evaluate and quantify how the seasonal patterns of physical (soil temperature and soil water), chemical (soil solution and weathering) and biological (microbial and vegetation) processes interact to regulate the dynamics of net C exchange. Third, we will use a biogeochemical model (TEM) to investigate net CO_2 exchange and the complex PCB interactions under current climates, and a range of likely future climate change scenarios, and integrate these with arctic and global carbon budget estimates. Our program will be based on articulating the complexities of carbon and water coupling under current conditions, but also on the responses of the biological, chemical, and physical processes and interactions in response to field manipulations of winter and summer precipitation (increases) and warming (+2 and +4° C). This experimental approach is the means by which we can evaluate the interactions and nonlinearities of carbon and water coupling, net carbon exchange, and PCB processes.

- Natural Resource Ecology Laboratory, Colorado State University, NESB Building, Fort Collins, CO 80525, USA, Phone 970/491-1796, Fax 970/491-1965, jwelker@nrel.colostate.edu
- Quaternary Research Center, University of Washington, Box 351360, Seattle, WA 98195-1360, USA, Phone 206/543-0571, Fax 206/543-3836, sletten@u.washington.edu
- Quaternary Research Center, University of Washington, Box 351360, Seattle, WA 98195-1360, USA, Phone 206/685-2409, Fax 206/543-3836, hallet@u.washington.edu
- 4. Biological Sciences, University of California-Santa Barbara, 507 Mesa Road, Santa Barbara, CA 93106, USA, Phone 805/893-7688, Fax 805/893-4724, Schimel@lifesci.lscf.ucsb.edu
- Quaternary Research Center, University of Washington, Box 351360, Seattle, WA 98195-1360, USA, Phone 206/543-4571, Fax 206/543-3836, hagedorn@u.washington.edu
- Natural Resource Ecology Laboratory, Colorado State University, Fort Collins, CO 80523-1499, USA, Phone 970/491-5724, Fax 970/491-1965, steltzer@lamar.colostate.edu
- Natural Resource Ecology Laboratory, Colorado State University, B218 NESB, Fort Collins, CO 80523, USA, Phone 970/491-5630, Fax 970/491-1965, paddy@nrel.colostate.edu
- Quaternary Research Center, University of Washington, Box 351360, Seattle, WA 98195-1360, USA, Phone 206/543-1166, Fax 206/543-3836, horwath@u.washington.edu

Groundwater Discharge and Periglacial Processes in the Foothills of the Brooks Range, North Slope, Alaska

Kenji Yoshikawa University of Alaska Fairbanks¹, **Larry Hinzman** University of Alaska Fairbanks², **Douglas L. Kane** University of Alaska Fairbanks³

More than 30,000 liters/sec. of spring water discharge along the eastern part of foothills of the Brooks Range, North Slope, Alaska. These springs flow year-round and cover wide areas with aufeis every winter. Aufeis is among the biggest temporary storage of freshwater during the winter period (more than eight months). This study examines the historical volume of the aufeis using aerial photographs and satellite imagery as well as MODIS Airborne Simulator (MAS).

The energy balance of the aufeis is an important parameter for estimating perennial aufeis formations. We estimate the Holocene ice volume of aufeis using CaCO₃ deposits in the soil. Carbonate material distributions and ¹³C isotope enrichment signals are indicative of the area occupied by aufeis. Thermal enrichment of the ¹³C spring water was around 0 to -2 permil at the Hulahula River aufeis area. The ¹³C isotope of the area immediately outside the aufeis field is around -25 permil and is also very low in carbonate content. The isotope distributions reveal the quaternary history of the springs' discharge and temperature. Some carbonate deposits indicate aufeis fields were much bigger in the past, caused by more limited sublimation and reduced thawing during the summer. Some of the aufeis would be able to survive during the last glacial maximum.

Questions about the spring water's ground residence time and infiltration processes are also examined in this study. We collected water from springs, wells, surface water, and precipitation samples for isotope (C, O, H, Sr) and chemical analyses. Preliminary results indicated most of the spring water might come from upper southfacing slopes of the Brooks Range (limestone areas). Infiltrated meteoric water percolates along the fault between Paleozoic sedimentary rocks and PermoTriassic sedimentary rocks. The Kuparuk aufeis (spring) may not follow the same path as other springs. A multiple-member mixing model was used to estimate the residence time of groundwater. A ¹³C model indicated the water flowing from the Saviukviayak River spring was about 2,000 years old.

- 1. Water and Environmental Research Center, University of Alaska Fairbanks, PO Box 755860, Fairbanks, AK 99775, USA, Phone 907/474-6090, Fax 907/474-7979, ffky@uaf.edu
- 2. Water and Environmental Research Center, University of Alaska Fairbanks, PO Box 755860, Fairbanks, AK 99775, USA, Phone 907/474-7331, Fax 907/474-7979, ffldh@uaf.edu
- 3. Water and Environmental Research Center, University of Alaska Fairbanks, PO Box 755860, Fairbanks, AK 99775, USA, Phone 907/474-7808, Fax 907/474-7979, ffdlk@uaf.edu

CHANGES IN THE SEA: PRESENTATIONS

Variability in the Arctic Ocean: 1948-1993

Knut Aagaard University of Washington¹, **James H. Swift** University of California San Diego², **Leonid Timokhov** Arctic and Antarctic Research Institute³, **Yvgeny G. Nikiforov** Arctic and Antarctic Research Institute⁴

We have developed a new statistical reduction of the Arctic Ocean data set that was released earlier under the Gore-Chernomyrdin environmental bilateral agreement, and which was in the form of decadal gridded fields. Our new reduction provides annual resolution of temperature and salinity in a set of thirteen boxes covering the Arctic Ocean during 1948– 93, as well as additional nutrient information.

In this study we examine interannual variability with respect to three issues: the salinity of the upper ocean, the temperature of the Atlantic layer, and, to a lesser degree, the extent of Pacific waters within the Arctic Ocean.

We find:

- Evidence for a long-term and basin-wide transition to more saline conditions in the upper Arctic Ocean about 1976;
- That the additional upper ocean salinity increase in the Eurasian Basin beginning about 1989 likely did not originate on the Kara and Laptev shelves;
- That the Atlantic layer warmed significantly in the 1950s and 60s, and cooled in the 1970s;
- That the phase propagation of these temperature anomalies is uncertain, contrary to that of the strong warming beginning in the late 1980s, which has been carried throughout much of the Arctic Ocean by the prevailing circulation;
- That the Pacific waters, as indicated by the silicate maximum in the halocline, disappeared abruptly from the Makarov Basin in the mid-1980s.

- Applied Physics Laboratory, University of Washington, 1013 N.E. 40th Street, Seattle, WA 98105-6698, USA, Phone 206/543-8942, Fax 206/616-3142, aagaard@apl.washington.edu
- Scripps Institution of Oceanography, University of California San Diego, 9500 Gilman Drive - MC 0214, La Jolla, CA 92093, USA, Phone 858/534-3387, Fax 858/534-7383, jswift@ucsd.edu
- 3. Department of Oceanology, Arctic and Antarctic Research Institute, 38 Bering Street, St. Petersburg, 199397, Russia, Phone +7-812-352-3179, Fax +7-812-352-2883, aaricoop@aari.nw.ru
- Department of Oceanology, Arctic and Antarctic Research Institute, 38 Bering Street, St. Petersburg, 199397, Russia, Phone +7-812-352-3179, Fax +7-812-352-2883

Polar Marine Mammal Habitat Use May Reflect Climate Change

John L. Bengtson NOAA

Meso-scale oceanic features such as the marginal sea ice zone, hydrographic frontal systems, and biological productivity often correspond to high densities of upper-trophic-level predators. In the Bering, Chukchi, and Beaufort Seas the distribution and foraging activity of marine mammals reflects the location of such zones. Water column-foraging mammals (e.g., ringed seals, beluga, and bowhead whales) are commonly associated with oceanographic fronts, such as those at the continental shelf-slope boundary and along the marginal ice zone. Benthic-foraging mammals (e.g., bearded seals and gray whales), on the other hand, are likely to be found in areas of high benthic productivity on the continental shelf, presumably related to carbon deposition rates.

Understanding the principal factors that influence the ecological partitioning of these various habitats by marine mammals will improve our ability to detect and predict potential changes in ecosystem dynamics due to climate change or other environmental impacts. In particular, the dramatic thinning of sea ice over the past twenty-five years suggests that large ecological changes can be anticipated in the future for populations associated with sea ice communities.

For example, the extent to which some pinniped species are tied to sea ice habitats throughout the year is known to vary (spotted seals haul out in coastal terrestrial habitats on the Bering Sea's Russian and Alaskan coasts during summer, but it is unknown where ribbon seals go when the Bering Sea is ice free). Similarly, seasonal shifts in sea ice and oceanographic conditions are likely to affect the distributions of both bearded seals, which favor productive benthic foraging zones, as well as ringed seals and beluga whales, which seek aggregations of prey in the water column and under ice. Because of the importance of sea ice in the life history and ecology of these species, they may be particularly vulnerable to climatic change due to warming over the next several decades. National Marine Mammal Laboratory, Alaska Fisheries Science Center, NOAA, 7600 Sand Point Way NE, Seattle, WA 98115, USA, Phone 206/526-4016, Fax 206/526-6615, john.bengtson@noaa.gov

Biological Implications of Arctic Change

Jacqueline M. Grebmeier The University of Tennessee

Studies in the northern Bering and Chukchi Seas over the last two decades provide many indications of ecosystem change. The tight pelagic-benthic coupling observed between seasonal water column carbon production processes and underlying short- and long-term benthic carbon transformation processes provide a "footprint" in the sediments of persistent ecosystem events and subsequent time series changes. Pelagic-benthic coupling can be studied via underlying sediment processes on various time scales. Sediment metabolism can be an indicator of weekly-to-seasonal carbon depositional processes, while benthic faunal populations can act as multi-year, long-term integrators of a variety of marine processes. This detection of biological changes in the marine environment coincides with recent observations of arctic environmental changes, including a seasonal reduction in the extent and duration of sea ice, increased seawater temperature, and changing hydrographic conditions. Thus, high-latitude ecosystems appear particularly sensitive to climate change, and the shallow, productive nature of the Bering Strait region in the North American Arctic may provide a sentinel indicator of global change effects.

For example, recent studies show that the northern Bering Sea is shifting toward an earlier spring transition between ice-covered and ice-free conditions. Coincident changes in the timing, extent, composition and location of annual production, both primary and secondary trophic levels, can lead to dramatic ramifications for higher-trophic-level fauna utilized by indigenous populations in the Arctic, such as benthic-feeding walrus, bearded seals, gray whales, and diving seaducks. Within the Bering Strait Longterm Observatory project, time series sites have been continued south of St. Lawrence Island, in the middle of Chirikov Basin south of Bering Strait, and just north of Bering Strait in the southern Chukchi Sea. An overall decline in both sediment oxygen uptake (an indicator of carbon supply to the sediments) and overall benthic standing stock from the 1980s to the

present has occurred in this region, with subsequent ramifications to higher trophic organisms that use benthic prey. Declining bivalve populations south of St. Lawrence Island indicate a decline in the bivalve prey source for the diving spectacled eider, with indications that a change in hydrographic forcing and nutrient supply is limiting primary production in the region. Recent studies of gray whale feeding areas and time series measurements at select stations in the Chirikov Basin north of St. Lawrence Island also indicate a decline in the benthic amphipod prey biomass in the region over the past decade, with indications that gray whales are dispersing north of Bering Strait into the Chukchi Sea, and also feeding in new areas along their migration path to obtain food.

Thus, biological systems are detecting ecosystem change on the shallow shelves of the northern Bering and Chukchi Seas, which are intimately connected to systems farther to the north. Current studies as part of the Western Arctic Shelf-Basin Interactions (SBI) global change project are investigating the production, transformation, and fate of carbon at the shelf-slope interface in the northern Chukchi and Beaufort Seas, downstream of these productive shallow western arctic shelves, as a prelude to understanding the impacts of a potential warming of the Arctic. As SEARCH moves into the implementation phase, it seems logical that international time series shelf-slope transects be maintained at key locations throughout the Arctic to detect change in this critical ecosystem.

Ecology and Evolutionary Biology, The University of Tennessee, 10515 Research Drive, Suite 100, Bldg A, Knoxville, TN 37932, USA, Phone 865/974-2592, Fax 865/974-7896, jgrebmei@utk.edu

Distribution, Growth, and Reproduction of Zooplankton in the Northern Barents Sea in Spring—Consequences for Global Change Scenarios

Hans-Jürgen Hirche Alfred Wegener Institute for Polar and Marine Research¹, Ksenia Kosobokova P.P. Shirshov Institute of Oceanology²

Reproduction and growth of the dominant copepods Calanus finmarchicus, C. glacialis, C. hyperboreus, and Pseudocalanus minutus were studied on transects across the sea ice zone of the northern Barents Sea in May and June, 1997. C. glacialis and C. finmarchicus were numerically dominant and also the largest component of the biomass. C. hyperboreus was rather rare. Moderate levels of phytoplankton, and eventually, high concentrations of ice algae, supported maximum egg production rates of 53.6 and 48.5 eggs female⁻¹ d⁻¹ of *C. glacialis* in May and June, respectively. Results of incubation experiments were supported by a tremendous abundance of C. glacialis eggs in the water column ranging from 7 x 103 to 4.4 x 104 m⁻² in May and from 9.8 x 103 to a maximum of 9.7 x 104 m⁻² in June. In contrast, C. finmarchicus spawned only in the vicinity of the ice edge at a maximum rate of 30 eggs female⁻¹ d⁻¹. Egg sacs of *P. minutus* were often observed in the preserved samples but contained only few eggs, which may be due to loss during sampling. The presence of considerable concentrations of young stages in May and June indicated successful recruitment of C. glacialis and P. minutus in early spring. Based on these observations we discuss potential responses of the zooplankton community of the Barents Sea to the expected warming due to climate change.

- 1. Alfred Wegener Institute for Polar and Marine Research, Columbusstrasse 1, Building D-2300, Bremerhaven, D-27568, Germany, Phone +49-471-4831-13, hhirche@awi-bremerhaven.de
- 2. P.P. Shirshov Institute of Oceanology, 36 Nakhimov Avenue, Moscow, Russia

Variability of Ice and Ocean Fluxes in the Arctic/Sub-Arctic Domain

Michael J. Karcher Alfred Wegener Institute for Polar and Marine Research¹, **Rüdiger Gerdes** Alfred Wegener Institute for Polar and Marine Research², **Frank Kauker** Alfred Wegener Institute for Polar and Marine Research³, **Cornelia Koeberle** Alfred Wegener Institute for Polar and Marine Research⁴, **Ursula Schauer** Alfred Wegener Institute for Polar and Marine Research⁵

Observations and results of coupled ice-ocean models reveal a large variability of fluxes exchanging heat, freshwater, and volume between the arctic/sub-arctic basins and with the North Atlantic Ocean.

The comparison of several decades of model simulations with long time series of hydrographic measurements at key locations and with satellite observations give some confidence in the model derived cause/effect relationships.

We will give an overview over some of the recent findings with respect to the evolution and spreading of heat and salt anomalies entering or leaving the Nordic Seas and the Arctic Ocean from more than five decades of coupled ice-ocean model simulations. We will also address the dominant modes of simulated and observed ice-cover variability. Both phenomena are influenced by local and far-field forcing and interact with each other.

The resulting effects on water formation and the dense water outflow from local to arctic/sub-arctic basin scale will be discussed.

1. Climate System, Alfred Wegener Institute for Polar and Marine Research, Postfach 12 01 61, Bremerhaven, D 27515, Germany, Phone +49-471-4831-182, Fax +49-471-4831-179, mkarcher@awi-bremerhaven.de

- 2. Climate System, Alfred Wegener Institute for Polar and Marine Research, Postfach 12 01 61, Bremerhaven, D 27515, Germany, Phone +49-471-4831-182, Fax +49-471-4831-179, rgerdes@awi-bremerhaven.de
- 3. Climate System, Alfred Wegener Institute for Polar and Marine Research, Postfach 12 01 61, Bremerhaven, D 27515, Germany, Phone +49-471-4831-182, Fax +49-471-4831-179, fkauker@awi-bremerhaven.de
- Climate System, Alfred Wegener Institute for Polar and Marine Research, Postfach 12 01 61, Bremerhaven, D 27515, Germany, Phone +49-471-4831-182, Fax +49-471-4831-179, ckoeberl@awi-bremerhaven.de
- 5. Climate System, Alfred Wegener Institute for Polar and Marine Research, Postfach 12 01 61, Bremerhaven, D 27515, Germany, Phone +49-471-4831-182, Fax +49-471-4831-179, uschauer@awi-bremerhaven.de

Spatial and Temporal Variability of Oceanic Heat Flux in the Arctic

Richard A. Krishfield Woods Hole Oceanographic Institution

Models indicate that the equilibrium mean thickness of the arctic ice pack may be sensitive to small changes in annual average oceanic heat flux (F_w), but the sparseness and variability of direct observations has made it difficult to produce credible regional estimates at annual and longer time scales. In order to obtain a better understanding of the large-scale structure and temporal variability of F_w in the Arctic, observations of heat in the mixed layer and ice dynamics are compared with parameterizations and climatologies.

First, long-term drifting platform observations of temperature and salinity (primarily from SALARGOS and IOEB buoys) are used to describe the annual cycle of temperature above freezing (T_{af}) in the mixed layer beneath arctic pack ice between 1975 and 1998, and estimate F_w by modulating the observed T_{af} s with ice-ocean friction velocities (u*) determined from the platform drifts. In the Transpolar Drift, T_{af} is not negligible in winter, which implies a positive F_w to the ice pack by means other than solar heating. In the Beaufort Gyre, variability of T_{af} (and F_w) between different years is apparent and sometimes not negligible in winter.

Next, a parameterization based solely on the solar zenith angle (with a one-month lag) is found to largely describe the observed $T_{ar}s$ (with root-mean-square error less than 0.05° C), despite the lack of an albedo or open-water term. Correlations between the observed annual $T_{ar}s$ and the parameterization are high (median $R^2 = 0.75$), compared to $T_{ar}s$ determined from a hydrographic dataset based on the US-Russian EWG Atlas (median $R^2 = 0.16$). Deviations of observed $T_{ar}s$ from the parameterization cannot consistently be explained by local open-water fraction anomalies (determined from satellite ice concentration data), but are likely due to heat advected horizontally, or entrained from below the halocline (such as from synoptic storms).

Finally, a monthly F_w "climatology" from 1979 to 2002 is produced by modulating parameterized T_{af} s with u* based on daily ice drift estimates from a composite AVHRR, SSMI, and IABP data set. Correlations are moderate between the derived climatology and Fw estimates from the drifting observations (median $R^2 = 0.52$). Although the interannual variations in T_{af} are fixed by the parameterization in the derived climatology, the dynamics cause an overall positive trend in arctic F_w after 1989, except in the southern Beaufort Sea.

Geology and Geophysics, Woods Hole Oceanographic Institution, Clark 128, MS 23, Woods Hole, MA 02543-1541, USA, Phone 508/289-2849, Fax 508/457-2175, rkrishfield@whoi.edu

Climate Impact on the Barents Sea Ecosystem

Harald Loeng Institute of Marine Research¹, **Geir Ottersen** Institute of Marine Research²

Physical factors that make arctic marine ecosystems unique are a very high proportion of shallow continental shelves, dramatic seasonal change, generally low insolation, low temperature, extensive permanent and seasonal ice-cover, and a large supply of freshwater from rivers and melting ice. Because of these conditions, many of which are challenging for marine biota, arctic marine ecosystems have a large number of specialists, many of which are not found elsewhere. These organisms have through time been able to adapt to the arctic environment, but they are still challenged by extreme inter-annual variations. A large legacy from past data collection in combination with present-day modeling shows that climate variability can influence population parameters of marine organisms. Without doubt, water temperature has impact on species composition in different areas, and recruitment, growth, distribution, and migration of different fish species. Most of the relationships between temperature and population variables, however, are qualitative; thus few relationships have been quantified.

Although the AO is defined circumpolarly and the NAO (North Atlantic Oscillation) only for the North Atlantic region, the two are highly correlated. The NAO may be regarded as the North Atlantic branch of the AO. In this presentation the role of the NAO/ AO in determining the ocean climate and ecology of the Barents Sea will be explored. Fish recruitment seems to be closely linked to climate variability, and feeding distribution of cod, haddock, and capelin depends on the climatic conditions, with more easterly and northerly distributions noted in warm years than in cold ones. The growth of fish also seems to depend on the environmental temperature, but the temperature-growth relationship is probably not simple. The climatic fluctuations also influence the plankton production and thereby the food conditions for all plankton feeders. Temperature effects linked to the variability of food may therefore be as important

as the direct effect of temperature on the biological conditions of fish.

- Department of Marine Environment, Institute of Marine Research, PO Box 1870 Nordnes, Bergen, 5817, Norway, Phone +47-5523-8466, Fax +47-5523-8584, harald. loeng@imr.no
- 2. Institute of Marine Research, PO Box 1870 Nordnes, Bergen, 5817, Norway

Sea Level Change in the Russian Sector of the Arctic Ocean

Andrey Proshutinsky Woods Hole Oceanographic Institution

Sea level is a natural integral indicator of climate variability. It reflects changes in practically all dynamic and thermodynamic processes of terrestrial, oceanic, atmospheric, and cryospheric origin. The use of estimates of eustatic sea level rise as an indicator of climate change therefore incurs the difficulty that the inferred sea level change is the net result of many individual effects of environmental forcing. Since some of these effects may offset others, the cause of the sea level response to climate change remains somewhat uncertain. This paper is focused on an attempt to provide first order answers to two questions, namely: What is the rate of sea level change in the Arctic Ocean? and furthermore, What is the role of each of the individual contributing factors to observed Arctic Ocean sea level change? In seeking answers to these questions we have discovered that the observed sea level is rising over the Arctic Ocean at a rate of approximately 0.123 cm/year and that after correction for the processes of the glacial isostatic adjustment this rate is approximately 0.185 cm/year. There are two major causes of this rise. The first is associated with the steric effect of ocean expansion. This effect is responsible for a contribution of approximately 0.064 cm/year to the total rate of rise (35%). The second most important factor is related to the ongoing decrease of sea level atmospheric pressure over the Arctic Ocean, which contributes 0.056 cm/year, or approximately 30% of the net positive sea level trend. A third contribution to the sea level increase involves wind action and the increase of cyclonic winds over the Arctic Ocean which leads to sea level rise at a rate of 0.018 cm/year or approximately 10% of the total. The cumulative effect of sea level rise due to increase of river runoff and a negative trend in precipitation minus evaporation over the ocean is close to 0. In this region it therefore appears that approximately 25% of the trend or 0.045 cm/year may be due to eustatic effect of increasing Arctic Ocean mass.

Physical Oceanography, Woods Hole Oceanographic Institution, MS 29, 360 Woods Hole Road, Woods Hole, MA 02543, USA, Phone 508/289-2796, Fax 508/457-2181, aproshutinsky@whoi.edu

Abrupt Change in Deep Water Formation in the Greenland Sea: Results from Hydrographic and Tracer Time Series

Peter Schlosser Columbia University¹, **Johannes Karstensen** Universitaet², **Douglas Wallace** Alfred Wegener Institute for Polar and Marine Research³, **John Bullister** National Oceanic and Atmospheric Administration⁴, **Johan Blindheim** Institute of Marine Research⁵

Long-term measurements of temperature, salinity, as well as the transient tracers tritium, ³He, CFC-11, and CFC-12 have been used to study the renewal rates of deep water in the Greenland Sea. Early evaluation of the data sets revealed an abrupt change in deep water formation around 1980 with a drop in the deep water formation rate from ca. 0.5 Sv to 0.1 Sv. Whereas the data before 1990 were compiled from cruises of opportunity, annual cruises were conducted during the 1990s. The resulting time series allows us to deduce information on the change in water mass properties throughout the water column. In this contribution we explore if and how the observed changes in the hydrographic and tracer properties of the Greenland Sea are related to the forcing at the atmosphere/ocean interface. Additionally, we derive average and single-event related deep water formation rates during the 1990s. Finally, we discuss the impact of the change in deep water formation on the hydrography and the exchange of deep water between the Nordic Seas and the Arctic Ocean.

- 1. Lamont-Doherty Earth Observatory, Columbia University, 61 Route 9W, Palisades, NY 10964, USA, Phone 845/365-8707, Fax 845/365-8176, peters@ldeo.columbia.edu
- 2. Institut fuer Meereskunde, Universitaet Kiel, Duesternbrooker Weg 20, Kiel, Germany
- 3. Institut fuer Meereskunde, Universitaet Kiel, Duesternbrooker Weg 20, Kiel, Germany
- Pacific Marine Environmental Laboratory, National Oceanic and Atmospheric Administration, Seattle, WA 98115, USA, bullister@pmel.noaa.gov

5. Institute of Marine Research, PO Box 1870 Nordnes, Bergen, 5817, Norway

The Impact of Climate Patterns on the Bering Sea Ecosystem

Phyllis J. Stabeno National Oceanic and Atmospheric Administration¹,
Nicholas A. Bond University of Washington², George L. Hunt University of California³, Carol Ladd University of Washington⁴, C. W.
Mordy University of Washington⁵

The sub-arctic seas are influenced by hemispherewide patterns of climate variability. Changes in the 1990s in the Arctic Oscillation (AO) have brought warmer temperatures and more southerly winds over the Barents Sea in winter, and warmer temperatures over the eastern Bering Sea shelf in spring. The southern Bering Sea is also influenced by changes in the Pacific Decadal Oscillation (PDO). Changes in these large-scale climate patterns cascade through the ecosystem, modifying physical forcing, timing, and extent of the phytoplankton bloom, and community composition of upper trophic levels. One of the defining characteristics of the Bering Sea is the sea ice cover. Changes in the AO and PDO are associated with changes in the timing of the arrival of sea ice, its duration, and its extent. Over the southeastern shelf, the timing of ice retreat plays a critical role in determining the timing of the spring phytoplankton bloom. The presence of ice after mid-March results in an early phytoplankton bloom associated with presence of sea ice. The timing of phytoplankton bloom impacts the availability of food for zooplankton. The Oscillating Control Hypothesis addresses how different regimes (cold versus warm) impact the ecosystem, and in particular, the fisheries. Changes in large-scale climate patterns also influence the flow of water through the Aleutian Passes which brings nutrient-rich, warm water into the Bering Sea, and modifies the transport through Bering Strait, which is the only oceanic connection between the North Pacific and Arctic Ocean. Research focused on understanding how climate variability affects the ecosystems of the Bering Sea is critical.

- 1. National Oceanic and Atmospheric Administration, 7600 Sand Point Way NE, Seattle, WA 98115, USA, Phone 206/526-6453, Fax 206/526-6815, stabeno@pmel.noaa. gov
- Joint Institute for the Study of Atmosphere and Ocean, University of Washington, Seattle, WA 98115, USA, bond@pmel.noaa.gov
- Department of Ecology and Evolutionary Biology, University of California, Irvine, CA 92697, USA, glhunt@uci.edu
- Joint Institute for the Study of Atmosphere and Ocean, University of Washington, Seattle, WA 98115, USA, carol.ladd@noaa.gov
- Joint Institute for the Study of Atmosphere and Ocean, University of Washington, Seattle, WA 98115, USA, Phone 206/526-6870, mordy@u.washington.edu

Toward the Next Generation of 3D Marine Ecosystem Models

Yasuhiro Yamanaka Hokkaido University¹, Taketo Hashioka Hokkaido University², Maki N. Aita Frontier Research System for Global Change³, Michio J. Kishi Hokkaido University⁴

To predict the effects of global warming on ecosystem dynamics and the effects of those changes in ecosystem dynamics on biogeochemical cycles, oceanic CO₂ uptake, and fishery resources, we need to develop 3D global models which explicitly represent the dynamics of oceanic circulation, ecosystems, and fishes.

We developed a 3D ecosystem model for the sub-arctic North Pacific, NEMURO (North Pacific Ecosystem Model Used for Regional Oceanography), as members of PICES (North Pacific Marine Science Organization) Model Task Team, which includes phytoplankton and zooplankton divided into two and three groups, respectively. NEMURO has also been coupled with fish bioenergetics and population models for two pelagic fishes, Pacific saury and Pacific herring. Using data sets of observed climatology and simulated fields (CCSR/NIES model) as boundary conditions for our ecosystem model, we conducted preliminary experiments for demonstrating the effects of global warming on ecosystems and pelagic fishes in the sub-arctic North Pacific. The model results show increased vertical stratification and a poleward shift of the sub-tropic-sub-arctic front associated with global warming, causing decreases in biological production and stock size of Pacific saury. This is a good example demonstrating the impacts of global warming on ecosystem and fishery resources. We are also planning to simulate decadal variability of ecosystems, for model validation and to test hypotheses about linkage between climate shift and decadal variability of fish catch.

1. Graduate School of Environmental Earth Science, Hokkaido University, N10W5, Sapporo, 060-0810, Japan, Phone +81-11-706-2363, Fax +81-11-706-4865, galapen@ees.hokudai.ac.jp

- 2. Graduate School of Environmental Earth Science, Hokkaido University, N10W5, Sapporo, 060-0810, Japan, hashioka@ees.hokudai.ac.jp
- Frontier Research System for Global Change, Yokohama, 236-0001, Japan, macky@jamstec.go.jp
- Graduate School of Fisheries Sciences, Hokkaido University, Hakodate, 041-8611, Japan, kishi@salmon.fish.hokudai.ac.jp

CHANGES IN THE SEA: POSTERS

Infaunal Community Composition and Biomass from the Gulf Of Alaska To the Canadian Archipelago: A Biodiversity Study

Arianne Balsom University of Tennessee¹, **Jacqueline M. Grebmeier** University of Tennessee², **Lee W. Cooper** University of Tennessee³

Recent studies show that high levels of biodiversity can stabilize ecosystems. One consequence of high biodiversity is that it could increase resistance to extinction events caused by fluctuating environmental conditions such as a regime shift or global warming. Low-diversity regions such as the Arctic may be more susceptible to ecosystem destabilization because there are fewer key players in each functional group. However, knowledge of pan-arctic trends, and patterns of benthic infaunal biomass and biodiversity, has been limited by lack of historical benthic measurements in portions of the Beaufort Sea and the Canadian Archipelago. Standardized sampling techniques for measuring benthic carbon biomass were used to examine benthic community composition variations in the northern Bering and Chukchi Seas and stations in the Beaufort Sea and Canadian Archipelago. Benthic sediment and water column samples were taken along the continental shelf from the Gulf of Alaska, the Bering, Chukchi, and Beaufort Seas, and within the Canadian Archipelago as far east as Spence Bay, Nunavut.

Stations were grouped utilizing a statistical numerical clustering program based on the similarity levels of species abundance. Dominant taxa (macroinfaunal abundances, total wet weights, and organic carbon weights) were assessed. The Shannon-Weaver diversity index (H') was used as a measure for biodiversity. In addition, sediment total organic carbon, modal grain size, chlorophyll *a* content, carbon to nitrogen ratios, and integrated water column chlorophyll *a* were measured.

Significant positive Spearman's rho correlations were observed between macroinfaunal diversity and macroinfaunal organic carbon biomass, and also between macroinfaunal diversity and sediment C/N ratios. Similarity cluster analysis indicates groupings of stations that may be related to current flow. The patterns of environmental variables (integrated water column chlorophyll *a* concentration, sediment chlorophyll *a* content, TOC, C/N, sediment modal grain size) ranged widely among the four study regions. The Gulf of Alaska possessed the highest mean macroinfaunal abundances, but low species diversity and organic carbon biomass. The Bering and Chukchi Seas exhibited the highest mean benthic species diversity and organic carbon biomass. The Beaufort Sea exhibited the lowest mean benthic biomass and diversity. A large variation in parameters was observed in the Canadian Archipelago, which is consistent with the previous descriptions of the Canadian Archipelago as a "mosaic" of environmental interactions. Infaunal hot spots, with high benthic biomass, were observed in the Canadian Archipelago at Hat Island and Whale Bluff, comparable in organic carbon biomass to many of the Bering Strait biomass measurements, which are widely considered the highest in the Arctic.

- Department of Ecology and Evolutionary Biology, University of Tennessee, Knoxville, TN 37996, USA, Phone 865/974-6160, Fax 865/974-7896, abalsom@utk.edu
- Department of Ecology and Evolutionary Biology, University of Tennessee, Knoxville, TN 37996, USA, Phone 865/974-2592, Fax 865/974-3067, jgrebmei@utk.edu
- Department of Ecology and Evolutionary Biology, University of Tennessee, Knoxville, TN 37996, USA, Phone 865/974-2990, Fax 865/974-7896, Icooper@utkux.utk.edu

Transport and Exchange Across the Fram Strait in 1997-2003—Preliminary Results from the Mooring Arrays

Agnieszka Beszczynska-Moeller

Alfred Wegener Institute for Polar and Marine Research¹, **Eberhard Fahrbach** Alfred Wegener Institute for Polar and Marine Research², **Gerd Rohardt** Alfred Wegener Institute for Polar and Marine Research³, **Ursula Schauer** Alfred Wegener Institute for Polar and Marine Research⁴

Since 1997 the volume, heat, and salt transports across the Fram Strait have been measured as a part of the VEINS and ASOF-N projects. Fourteen current meter moorings with additional TS sensors and bottom pressure recorders were deployed at 78°55′N/79°N. Significant interannual changes were found in the structure of the Atlantic water domain. In the eastern Fram Strait two branches of the West Spitsbergen Current were observed, with the main core of the Atlantic water flow over the upper continental slope and a weaker stream shifted offshore. Seasonal signal with maximum northward transport in winter was found in the eastern part of the Strait.

Farther to the west, a width and intensity of the Return Atlantic Current, recirculating Atlantic water in the central Fram Strait, revealed strong variations between analysed years. Volume and heat transports were calculated for the investigated period and values obtained from direct measurements and estimated with use of the linear regression model were compared. Correlations of the observed flows with different atmospheric forcings were also presented, with the highest values found in the eastern part of the Fram Strait.

1. Alfred Wegener Institute for Polar and Marine Research, Columbusstrasse, Bremerhaven, 27568, Germany, Phone +49-47-148-3118, Fax +49-47-148-3117, abeszczynska@awi-bremerhaven.de

- 2. Alfred Wegener Institute for Polar and Marine Research, Columbusstrasse, Bremerhaven, 27568, Germany, Phone +49-471-483-1820, Fax +49-471-483-1425, efahrbach@awi-bremerhaven.de
- Alfred Wegener Institute for Polar and Marine Research, Columbusstrasse, Bremerhaven, 27568, Germany, grohardt@awi-bremerhaven.de
- Alfred Wegener Institute for Polar and Marine Research, Columbusstrasse, Bremerhaven, 27568, Germany, Phone +49-714-831-1817, Fax +49-714-831-1425, uschauer@awi-bremerhaven.de

Using Airborne Remote Sensing, Coupled with Satellite and Shipboard Data, to Map Changes in Coupled Physical and Biological Processes in the Ocean

Evelyn D. Brown University of Alaska Fairbanks¹, **Martin A. Montes Hugo** University of Alaska Fairbanks², **James M. Churnside** NOAA³, **Richard L. Collins** University of Alaska Fairbanks⁴

From 2000 to 2002, multiple day and night aerial surveys were conducted using remote sensing tools including lidar, an IR radiometer, MicroSAS, and thermal and digital imagers. Measurements included ocean color, light penetration depth, sea-surface temperature, backscatter from plankton and nekton, and diurnal distributions of foraging sea birds, whales, and sea lions. The study area included fjords, inlets, continental shelves, and open ocean. Temporal variability in physical and biological spatial structure was determined and compared to satellite-derived imagery, bottom topography, and oceanographic results from the companion study.

Over the three-year period, we addressed effects of storms on spatial variability of prey fields for apex predators, spatial variability across the basin in biological standing stocks, effects of ship avoidance on prey fields for apex predators, and the association between surface features (derived from remote sensing) and sub-surface structure. Examples of these results will be shown at the meeting. Developmental progress and future needs for airborne remote sensing of marine ecological processes will also be discussed.

- 1. Institute of Marine Science, University of Alaska Fairbanks, PO Box 757220, Fairbanks, AK 99775-7220, USA, Phone 907/474-5801, Fax 907/474-1943, ebrown@ims.uaf.edu
- 2. Institute of Marine Science, University of Alaska Fairbanks, PO Box 757220, Fairbanks, AK 99775-7220, USA, Phone 907/474-5801, mmontes@ims.uaf.edu
- Environmental Technology Laboratory, R/E/ET1, NOAA, 325 Broadway, Boulder, CO 80303, USA, Phone 303/497-6744, Fax 303/497-3577, James.H.Churnside@noaa.gov

 Geophysical Institute, University of Alaska Fairbanks, PO Box 757320, Fairbanks, AK 99775-7320, USA, Phone 907/474-7607, Fax 907/474-7290, richard.collins@gi.alaska.edu

Airborne Thermal Remote Sensing Surveys of Pacific Walrus (Odobenus rosmarus divergens) in the Bering Sea

Douglas M. Burn U.S. Fish and Wildlife Service¹, **Marc A. Webber** U.S. Fish and Wildlife Service²

The life history of Pacific walrus is tied to the seasonal advance and retreat of sea ice in the Bering and Chukchi Seas. Pack ice floes serve as a resting substrate for walrus groups, and provide greater access to shallow-water feeding areas. Previous aerial surveys of Pacific walrus conducted from 1975–90 used observers to both detect and count walrus groups. The results of these surveys suffered from low precision, and experts have determined that additional visual surveys of this kind would be of little value in monitoring the walrus population.

In April 2002 and April 2003 we conducted field tests using an airborne thermal scanner to detect walrus groups in the pack ice of the Bering Sea. Walrus have considerable thermal contrast from their background environment, and thermal imagery represents one of the best means to locate groups hauled out on ice floes. After visually locating walrus, we first overflew each group at 457-792 m altitude to collect digital photography, and then at altitudes ranging from 792–3,200 m to collect thermal imagery at 1-4 m spatial resolutions. Survey swath widths at these altitudes ranged from 1.5–6 km. Walrus groups were visible in thermal imagery at all resolutions, and there is a significant relationship between the number of walrus in a group and the total amount of heat they produce.

In April 2003 we conducted a pilot survey during which we sampled approximately 30,000 km² of sea ice habitat in the Bering Sea. Results of this survey will be used to plan for a range-wide survey of the entire walrus population. Pacific walrus are an important subsistence resource for Native people in both the U.S. and Russia; it will be important to accurately monitor future population trends in relation to changes in sea ice conditions.

- Marine Mammals Management Office, U.S. Fish and Wildlife Service, 1011 East Tudor Road, Anchorage, AK 99503, USA, Phone 907/786-3807, Fax 907/786-3816, Douglas_Burn@fws.gov
- Marine Mammals Management Office, U.S. Fish and Wildlife Service, 1011 East Tudor Road, Anchorage, AK 99503, USA, Phone 907/786-3479, Fax 907/786-3816, Marc_Webber@fws.gov

Arctic Marine Ecosystems on Thin Ice: Climatic Influence on Energy Flow and Trophic Structure in the Norwegian Arctic

Michael L. Carroll Polar Environmental Center¹, **Else Nøst Hegseth** University of Tromsø², **Stig Falk-Petersen** Norwegian Polar Institute³, **Haakon Hop** Norwegian Polar Institute⁴

Measurements have shown that sea ice in the Arctic has substantially decreased in the past three decades, and models indicate continued trends toward further decreases are likely in the decades to come. Sea ice mediates many of the physical, chemical, and biological processes of arctic marine ecosystems, especially on the shelves where benthic and pelagic systems are extensively coupled. As a result, variations in sea ice can have profound impacts on trophic structure and energy flow.

In a field campaign focused on the northern Svalbard shelf that commenced in spring 2003, we aim to test the hypothesis that changing ice conditions associated with different climatic regimes drive primary production through different carbon sources (ice algae vs. phytoplankton). We propose that such variation in the dominant source pathways of primary production has concomitant effects to both the pelagic and benthic systems, as well as to coupled benthicpelagic trophic pathways.

The field campaign, combined with laboratory analyses, will test a series of working hypotheses related to the primary producers, zooplankton, and benthic components. We will compare systems influenced predominantly by different water masses, i.e., Atlantic water (warm scenario) vs. arctic water (cold scenario) and we will assess temporal aspects by sampling in different seasons and in different years. Ultimately, this study aims to provide insight into the energetic pathways and trophic structure of this ecosystem and its stability, versus sensitivity in the face of predicted future climate changes.

- 1. Akvaplan-niva, Polar Environmental Center, Tromsø, N-9296, Norway, Phone +477-775-0318, Fax +477-775-0301, mcarroll@akvaplan.niva.no
- Norwegian College of Fisheries Science, University of Tromsø, Breivika, Tromsø, Norway, Phone +477-764-4523, Fax +477-764-6020, elseh@nfh.uit.no
- Research Department, Norwegian Polar Institute, Polarmiljøsenteret, Tromsø, N-9296, Norway, Phone +477-775-0532, Fax +477-775-0501, stig@npolar.no
- Research Department, Norwegian Polar Institute, Polarmiljøsenteret, Tromsø, N-9296, Norway, Phone +477-775-0522, Fax +477-775-0501, haakon@npolar.no

North Atlantic Oscillation-Driven Changes to Wave Climate in the Northeast Atlantic and Their Implications for Ferry Services to the Western Isles of Scotland

John Coll UHI Millennium Institute/ Tyndall Centre for Climate Change¹, David K. Woolf University of Southampton², Stuart W. Gibb UHI Millennium Institute/Tyndall Centre for Climate Change³, Peter G. Challenor University of Southampton⁴, Michael Tsimplis University of Southampton⁵

Student Poster

The North Atlantic Oscillation (NAO) is the most prominent and recurrent pattern of atmospheric circulation variability over the middle and high latitudes of the Northern Hemisphere. It dictates climate variability from the eastern United States to Siberia and from the Arctic to the subtropical Atlantic. Coincident with a highly positive phase of the NAO Index (NAOI) more active westerlies over northwest Europe have characterized much of the 1980s and 1990s, particularly in winter. Situated on the seaward western edge of northwestern Europe, the Western Isles and northwest coast of Scotland are in close proximity to the westerly tracking, deep Atlantic depressions of the winter months. With most climate models simulating some increase in the winter NAOI in response to increasing concentrations of greenhouse gases, it is likely that the west coast of Scotland will continue to be impacted by North Atlantic cyclones on a regular basis.

The study region is contemporaneously marginal in socio-economic terms and here, more than elsewhere in the UK, ferry services between the mainland and within island groups form vital trade and communication networks linking communities. Associated with the storminess generated by westerly tracking depressions, the seas to the west and north of Scotland are among the roughest in the world during autumn and winter. Consequently, maintaining a reliable ferry service is both difficult and expensive, and while ferry routes avoid the open ocean, some waters are exposed to ocean waves. Here, the interannual variability of the ocean wave climate to the west is very high, primarily in response to the NAO, and this sensitivity extends to partially sheltered waters and ferry routes. A deterioration in wave climate in response to either natural variability of the NAO, or as a regional response to anthropogenic climate change is distinctly possible. By analyzing the contemporary response of the wave climate to shifts in the NAO, there is predicted to be a disproportionately large increase in ferry service disruption in response to any deterioration in wave climate. Some of the economic and social implications for this marginal region of the UK are discussed.

- 1. Environmental Research Institute, UHI Millennium Institute/Tyndall Centre for Climate Change, Castle Street, Thurso, Caithness, KW14 7JD, UK, Phone +44-018-4788, Fax +44-018-4789, John.Coll@thurso.uhi.ac.uk
- Southampton Oceanography Centre/Tyndall Centre For Climate Change, University of Southampton, European Way, Southampton, SO14 3ZH, UK, Phone +44-023-8059, Fax +44-023-8059, dkw@soc.soton.ac.uk
- Environmental Research Institute, UHI Millennium Institute/Tyndall Centre For Climate Change, Castle Street, Thurso, Caithness, KW14 7JD, UK, Phone +44-018-4788, Fax +44-018-4789, Stuart.Gibb@thurso.uhi.ac.uk
- Southampton Oceanography Centre/Tyndall Centre For Climate Change, University of Southampton, European Way, Southampton, SO14 3ZH, UK, Phone +44-238-059-6413, Fax +44-238-059-6400, P.Challenor@soc.soton.ac.uk
- Southampton Oceanography Centre/Tyndall Centre For Climate Change, University of Southampton, European Way, Southampton, SO14 3ZH, UK, Phone +44-238-059-6412, Fax +44-238-059-6204, mnt@soc.soton.ac.uk

Changes in Sea-Ice Microbial Community Composition During an Arctic Winter

Eric Collins University of Washington¹, **Jody Deming** University of Washington²

We hypothesize that microbial communities experiencing similar conditions of environmental extremes will react by altering the species composition of the community in a similar manner. This hypothesis can be tested in sea ice, where microbial communities encased in newly formed sections of the ice at different times during ice growth can be tracked through the winter as they respond to environmental changes. Over the winter, temperatures will decrease dramatically in the ice column (exhibiting a range between -2° and -30° C), causing consequent increases (from seawater salinity to 235 psu) of the brine inclusions—the inhabitable volume of the ice matrix. During the experiment, we expect to find a decrease in the number of common seawater species and an increase in the representation of psychrophilic (and possibly halophilic) species.

Specifically, we will use molecular techniques, including analysis by fluorescence in situ hybridization and terminal restriction fragment length polymorphism, to provide measures of microbial community composition and diversity in discrete sections of first-year sea ice as functions of time, temperature, and other variables. Measurements will be taken weekly at specific temperature horizons over the course of four months between December 2003 and March 2004. Sample collection and laboratory facilities will be aboard the *Amundsen*, the Canadian Coast Guard icebreaker newly renovated for science, while frozen into Franklin Bay, Northwest Territories, Canada.

We predict that temperature (as coupled to salinity) is the driving force behind wintertime changes in the microbial community composition of sea ice; not the availability of light, nutrients, or organic substrates. If confirmed, we can further predict that microbial diversity in sea ice will be affected greatly over the coming decades, as mean annual global temperatures continue to rise and arctic winters presumably grow warmer. Extremophiles that today might benefit from the selective forces of an arctic winter (and benefit society in return, as their genes and enzymes are harnessed for various applications) may be at a distinct disadvantage with only warm, thin ice in the future.

- 1. Oceanography, University of Washington, Box 357940, Seattle, WA 98195, USA, Phone 206/221-5755, rec3141@u.washington.edu
- Oceanography, University of Washington, Box 357940, Seattle, WA 98195, USA, Phone 206/543-0845, jdeming@u.washington.edu

Progress Toward Understanding Shelf-Basin Interactions: Seasonal Variability in the Oxygen Isotope Composition of Arctic Waters in Conjunction With Other Tracers

Lee W. Cooper University of Tennessee¹, Ron Benner University of South Carolina², Louis A. Codispoti University of Maryland Center for Environmental Science³, Vincent Kelly University of Maryland Center for Environmental Science⁴, James W. McClelland Marine Biological Laboratory⁵, Bruce J. Peterson Marine Biological Laboratory⁶, Robert M. Holmes Marine Biological Laboratory⁷, Jacqueline M. Grebmeier University of Tennessee⁸

The use of stable oxygen isotope variations in arctic water masses to study temporal mixing processes in surface waters is incompletely resolved because there has been only limited sampling outside of summer. We report here the results of several research sampling programs that are providing data on the isotopic composition of arctic rivers (PARTNERS), shelf and deep-basin regions of the Chukchi and Beaufort Seas (SBI), and flow through the northern Bering Sea and Bering Strait in late winter (Bering Strait Environmental Observatory). Combining these isotope ratio data with other variables, including terrestrial markers, nutrients, salinity, and denitrification indicators provides new insights on the timing and mechanisms of shelf-basin interaction.

Our observations include runoff-influenced waters that remain geographically separated over-winter from well-mixed, brine-influenced shelf and slope waters over the deep Canada Basin. These offshore waters have an apparently different source for persistent lignin in runoff components than waters flowing directly through Bering Strait in the summer. Also observed were sub-surface ventilation events as brine-injected shelf waters flowed down Barrow Canyon, while in the center of Bering Strait, an increasing sea ice melt signal was advected through Bering Strait in April 2003 as ice melt commenced to the south. These observations of seasonally variable water mixing processes should help inform the SEARCH research planning and provide insights for resolving temporal components of change within the arctic system.

- Ecology and Evolutionary Biology, University of Tennessee, 10515 Research Drive, Suite 100, Knoxville, TN 37932, USA, Phone 865/974-2990, Fax 865/974-7896, Icooper1@utk.edu
- Biological Sciences and Marine Science Program, University of South Carolina, 712 Main Street, Columbia, SC 29208, USA, Phone 803/777-9561, Fax 803/777-4002, benner@biol.sc.edu
- University of Maryland Center for Environmental Science, 2020 Horns Point Road, Cambridge, MD 21613-0775, USA, Phone 410/221-8479, Fax 410/221-8490, codispot@hpl.umces.edu
- University of Maryland Center for Environmental Science, 2020 Horns Point Road, Cambridge, MD 21613-0775, USA, Phone 410/221-8206, Fax 410/221-8490, vkelly@hpl.umces.edu
- Ecosystems Center, Marine Biological Laboratory, 7 MBL Street, Woods Hole, MA 02543, USA, Phone 508/289-7742, Fax 508/457-1548, jmcclelland@mbl.edu
- Ecosystems Center, Marine Biological Laboratory, 7 MBL Street, Woods Hole, MA 02543, USA, Phone 508/289-7484, Fax 508/457-1548, peterson@mbl.edu
- Ecosystems Center, Marine Biological Laboratory, 7 MBL Street, Woods Hole, MA 02543, USA, Phone 508/289-7772, Fax 508/457-1548, rholmes@mbl.edu
- Ecology and Evolutionary Biology, University of Tennessee, 10515 Research Drive, Suite 100, Knoxville, TN 37932, USA, Phone 865/974-2592, Fax 865/974-7896, jgrebmei@utk.edu

Change in Fresh Water Inflow from Glaciers and Rivers to the Arctic Ocean

Mark B. Dyurgerov University of Colorado¹, **Yelena L. Pichugina** National Oceanic and Atmospheric Administration²

We have studied the effect of freshwater inflow from the largest pan-arctic rivers and from subpolar glaciers to the Arctic Ocean from 1961 until the end of the 20th century. We have found that discharge data from major river basins do not provide an integrative measure of freshwater inflow to the Arctic Ocean, because only 8% of melt-water runoff from glaciers has been included in the discharge measurements of river runoff over the pan-arctic region. We have evaluated melt-water runoff and net contribution (mass balance) from glaciers to the Arctic Ocean and have compared this with the annual river runoff. River runoff has been calculated as the cumulative departure from the 1961–1990 reference period.

Compare to this reference period the largest contribution from rivers was observed at the end of 1970s, declined in 1980s and began increasing again since the mid-1990s. To the contrary of these the net glacier inflow has showed steadily increases since mid-1960s with the acceleration started at the end of 1980s. Increase in both, glacier melt-water production and net inflow show dominant sensitivity to the increases in air temperature. We attribute the change in river inflow to mostly change in annual precipitation over the 50–70°N latitude belt in North America and Eurasia.

- Institute of Arctic and Alpine Research, University of Colorado, 1560 30th Street, Boulder, CO 80309, USA, Phone 303/492-5800, Fax 303/492-6388, dyurg@tintin.colorado.edu
- Environmental Technology Laboratory, National Oceanic and Atmospheric Administration, 325 Broadway, Boulder, CO 80305, USA, Phone 303/497-6863

Hydrochemical Findings from the North Pole Environmental Observatory Program

Kelly K. Falkner Oregon State University

The North Pole Environmental Observatory time series began in 2000 to fill in an important gap in our observations of a highly variable and changing arctic ocean-ice-atmosphere system. The distributed components of that observatory are described in detail on the project website: http://psc.apl.washington. edu/northpole/index.html.

Seawater samples have been obtained annually in the spring along various sections in the vicinity of the North Pole for the analysis of a range of chemical tracers. Parameters typically analyzed include salinity, dissolved oxygen, nitrate, nitrite, ammonium, siliceous acid, phosphoric acid, dissolved barium, and oxygen isotopes of water. These samples have been collected from several depths using narrow Niskin bottles in conjunction with CTD profiling. The hydrocasts are conducted through holes drilled in the sea ice at sites reached either by Twin Otter or helicopter. In 2002 and 2003, the CTD also included an SBE-43 new generation dissolved oxygen sensor and high-resolution vertical profiles of this chemical tracer were produced. The chemical data to date can be found at: http://chemoc. coas.oregonstate.edu/users/kfalkner.

In this poster, innovations to assure viable sample collection in the field are outlined. Highlights of the chemical findings are also presented with particular focus on the promise of the dissolved-oxygen sensor. The Arctic Division of the Office of Polar Programs at NSF is thanked for their sponsorship of this hydrochemical program under grant number 9910335, to K. Falkner.

College of Oceanic and Atmospheric Sciences, Oregon State University, 104 Ocean Admin Bldg, Corvallis, OR 97331-5503, USA, Phone 541/737-3625, Fax 541/737-2064, kfalkner@coas.oregonstate.edu

Highlights of the HLY031 Expedition Hydrographic Program

Kelly K. Falkner Oregon State University¹, Humfrey Melling Institute of Ocean Sciences², Robie Macdonald Institute of Ocean Sciences³, Andreas Muenchow University of Delaware⁴

This summer marked the inaugural fieldwork of our Canadian Archipelago Throughflow Study entitled "Variability and Forcing of Fluxes through Nares Strait and Jones Sound: A Freshwater Emphasis." Aboard the USCGC *Healy*, our interdisciplinary group sailed from St. John's, Newfoundland, through Baffin Bay and up through Nares Strait to the Lincoln Sea. Along the way we conducted seventy-nine casts of the CTD rosette system to produce detailed hydrographic sections along east-west and north-south trending tracks in northern Baffin Bay, across Smith Sound, southern Kennedy Channel, and northern Robeson Channel.

Casts were made in the heretofore unsampled Petermann Glacier Fiord along its sill and in its deep channel (about 1,000 m) as well as in deep Hall Basin (800 m). Four piston cores that appear to extend to the last glacial were taken off the slope of Bylot Island and a gravity core was taken in deep Hall Basin. Eighteen moorings were deployed in southern Kennedy Channel to monitor current speed and direction as well as temperature, conductivity, and ice draft. Five shallow pressure-sensing moorings were deployed from a small boat with the assistance of divers at sites distributed along and across Nares Strait. Bivalves were also collected at all of these sites for a project aimed at using shell layers to reconstruct chemical conditions in the strait over the past few decades. Hull-mounted ADCP surveys were carried out at several locations including the coastal current near Thule, across Smith Sound, Kennedy Channel, and Robeson Channel.

In addition, the first swath mapping data for the region were collected via the ship's Seabeam system, and underway surface properties via the thermosalinograph system were acquired along the majority of the ship's track. Two teachers posted daily journal entries to our project web page throughout the cruise. A representative of the Nunavut community from Grise Fiord was an active participant in on-board activities. A free-lance professional photographer from Canada also joined us in documenting our science and the environment. The ADCP results are discussed by Muenchow et al. in a companion poster. Highlights from the hydrographic surveys are featured in this poster. To learn more about our project, please consult our website: http://newark.udel.cms.edu/~cats.

We thank the Arctic Division of the Office of Polar Programs at NSF for their sponsorship of this project under the Arctic Freshwater Initiative.

- College of Oceanic & Atmospheric Science, Oregon State University, 104 Ocean Admin Bldg, Corvallis, OR 97331-5503, USA, Phone 541/737-3625, Fax 541/737-2064, kfalkner@coas.oregonstate.edu
- Institute of Ocean Sciences, Department of Fisheries and Oceans, 9860 West Saanich Road, Sidney, BC V8L 4B2, Canada, MellingH@pac.dfo-mpo.gc.ca
- Institute of Ocean Sciences, Department of Fisheries and Oceans, 9860 W. Saanich Rd., Sidney, BC V8L 4B2, Phone 250/363-6409, macdonaldrob@pac.dfo-mpo.gc.ca
- College of Marine Studies, University of Delaware, Newark, DE 19716-3501, USA, Phone 302/831-0742, muenchow@newark.cms.udel.edu

Recent Arctic Ice Extent Minima Observed with the Sea Ice Index

Florence M. Fetterer CIRES¹, Ken Knowles University of Colorado², Julienne Stroeve University of Colorado³, Mark C. Serreze University of Colorado⁴, James A. Maslanik University of Colorado⁵, Ted Scambos University of Colorado⁶, Christoph Oelke University of Colorado⁷

In September of 2002, arctic sea ice extent reached a minimum unprecedented in twenty-four years of satellite passive microwave observations, and almost certainly unmatched in fifty years of charting arctic ice (Serreze et al., GRL, 2003). Again, in September 2003, ice retreated to an unusually low extent, almost reaching the previous year's minimum. The Sea Ice Index (http://nsidc.org/data/seaice_index/), a website developed in response to a need for a readily accessible, easy-to-use source of information on sea ice trends and anomalies, assisted in monitoring and diagnosing these extent minima. The NSIDC Near-Real-Time DMSP SSM/I Daily Polar Gridded Sea Ice Concentrations processing stream is used to generate monthly mean, trend, and anomaly images. A Web Image Spreadsheet Tool displays archived images back to 1987 in a tabular format for easy comparison of data from different years.

Sea ice extent anomaly images reveal the distinctive characteristics of the 2002 and 2003 summer minima: ice that has retreated well north of its median extent in the East Siberian and Beaufort sectors, as well as the strikingly anomalous lack of ice off east Greenland. We attribute the shape and position of these summer extent contours to persistent high spring temperatures, enhanced cyclonic conditions in July and August, and smaller than usual ice flux through Fram Strait due to larger than normal SLP differences across the strait. Possibly thinner ice cover preceding summer melt may be a factor as well, and is suggested by negative summertime ice concentration anomalies.

- 1. National Snow and Ice Data Center, CIRES, 449 UCB, Boulder, CO 80309, USA, Phone 303/492-4421, Fax 303/492-2468, fetterer@nsidc.org
- Cooperative Institute for Research in Environmental Sciences, University of Colorado, Campus Box 449, Boulder, CO 80309-0449, USA, Phone 303/492-0644, Kenneth.Knowles@colorado.edu
- Cooperative Institute for Research in Environmental Sciences, University of Colorado, Campus Box 449, Boulder, CO 80309-0449, USA, Phone 303/492-3584, Fax 303/492-2468, stroeve@kodiak.colorado.edu
- Cooperative Institute for Research in Environmental Sciences, University of Colorado, Campus Box 449, Boulder, CO 80309-0449, USA, Phone 303/492-2963, Fax 303/492-2468, serreze@kryos.colorado.edu
- Aerospace Engineering Sciences, University of Colorado, Campus Box 431 CCAR, Boulder, CO 80309-0449, USA, Phone 303/492-8974, Fax 303/492-2825, james.maslanik@colorado.edu
- Cooperative Institute for Research in Environmental Sciences, University of Colorado, Campus Box 449, Boulder, CO 80309-0449, USA, Phone 303/492-1113, Fax 303/492-2468, teds@icehouse.colorado.edu
- NSIDC/CIRES, University of Colorado, Campus Box 449, Boulder, CO 80303, USA, Phone 303/735-0213, Fax 303/492-2468, coelke@kryos.colorado.edu

An Energy Conserving Moored Oceanographic Profiler for Marginal Ice Zone Regions, ICYCLER

George Fowler Fisheries and Oceans Canada¹, **Simon J. Prinsenberg** Fisheries and Oceans Canada²

As part of the ASOF-West "Flux through the Arcipelago" project an, ocean water column profiler equipped with a conductivity, temperature, and depth profiler (CTD), fluorometer, buoyancy mechanisms, and internal winch was designed to profile surfacelayer water properties for one year under mobile ice cover. The system, called "ICYCLER," is made energy efficient by using the "elevator" concept but using buoyancy instead of gravity as the driving force. The main body (containing the winch and ten times as buoyant as the profiler) moves down 1/10 of the distance while the profiler moves up. Unlike hanging instruments from the ice, this configuration allows measurement to occur throughout the year no matter what the ice conditions are. On a preset schedule, the profiler that carries the CTD is "winched up" to a point just beneath the ice/surface that is defined by an on-board miniature sonar. Then it is immediately "winched down" to safety away from dangerous ice features. The first ICYCLER was deployed in August 2002 in Lancaster Sound in the Canadian Arctic Archipelago as part of the ASOF-West flux project of BIO. A second re-designed ICYCLER with an E-motor is being tested in the Gulf of St. Lawrence for arctic deployment in summer 2004.

- Bedford Institute of Oceanography, Fisheries and Oceans Canada, PO Box 1006, Dartmouth, Nova Scotia B2Y 4A2, Canada, Phone 902/426-5928, Fax 902/426-6927, fowlerg@mar.dfo-mpo.gc.ca
- Bedford Institute of Oceanography, Fisheries and Oceans Canada, PO Box 1006, Dartmouth Nova Scotia B2Y 4A2, Canada, Phone 902/426-5928, Fax 902/426-6927, prinsenbergs@mar.dfo-mpo.gc.ca

96

Seasonal, Interannual, and Decadal Variability of the Arctic Perennial Sea Ice

Jean-Claude Gascard Universite Pierre et Marie Curie

In situ observations of sea ice thickness distribution over a large domain of the Arctic Ocean have revealed quite a significant thinning from more than 3 m down to less than 2 m during the past twenty years. Ice extent has shrunk too, but this would correspond to a volume reduction of about 10% compared with 40% due to the thinning.

A second major result from these observations concerns the average thickness of arctic sea ice which would now be less than 2 m compared with an accepted value of about 3 m for the last century. The transition from 3 m to 2 m in the Arctic Ocean is very crucial since it corresponds to a well-defined limit between the perennial (MYI) and the young (FYI) sea ice. Consequently, this raises a very critical issue concerning the eventual disappearance of arctic MYI in the future. Recent observations from satellites equipped with passive and active microwave sensors provided controversial information concerning sea ice in particular for what concern MYI and FYI and there is a strong need for ground truth validation and calibration. Actually models are not really designed for discriminating sea ice types but they could be adapted. It seems the cornerstone concerning the perennial sea ice in the Arctic relies on our capability of measuring sea ice thickness directly from above (free board) and from below (draft) with great accuracy (a few centimeters) over a large domain (basinwide), for a long time (years) and with an ad hoc sampling rate. The 2007 International Polar Year (IPY) and SEARCH could be the right trigger for launching a pilot experiment dedicated to MYI variability observations in the high Arctic using ice-tethered platforms and underwater floats equipped with ULS, together with advanced satellite remote sensing and models educated for discriminating MYI and FYI.

Laboratoire d'Oceanographie Dynamique et de Climatologie, Universite Pierre et Marie Curie , Tour 14-15, 2nd floor, 4 Place Jussieu, Paris, France, Phone +331-442-7707, Fax +331-442-738 0,

Achievements and a Potential Role of Underwater Acoustics in Studying Large-Scale Changes in the Arctic Ocean

Alexander N. Gavrilov Curtin University of Technology¹, Peter N. Mikhalevsky Science Applications International Corporation², Valerii V. Goncharov Shirshov Institute of Oceanology³, Yuri A. Chepurin Shirshov Institute of Oceanology⁴

The Transarctic Acoustic Propagation experiment in 1994 revealed integral, basin-scale warming of the Atlantic intermediate water layer relative to climatology, which supported the earlier observations of warming in this layer in certain regions of the Arctic Ocean. Both experimental and modeling results have shown that the travel time of individual modes of a low-frequency acoustic signal is a precise indicator of changes in the integral Atlantic water temperature along cross-arctic sections.

The first long-term stationary system of arctic acoustic thermometry was experimentally tested for fourteen months in 1998 and 1999 in the framework of the Arctic Climate Observations Using Underwater Sound program. Remote acoustic observations on the cross-arctic path from Franz Josef Land to the Lincoln Sea detected substantial warming of Atlantic waters and a shoaling of the thermocline that occurred rapidly in the central Nansen Basin (83–84°N, 20–30°E) in the last quarter of 1999. Neither in-situ oceanographic measurements conducted in the adjacent regions in 1998 and later, nor the ocean circulation models, predicted such changes. The longterm acoustic transmissions in 1998-99 were also capable of detecting seasonal variations of the mean thickness of sea ice along the cross-arctic path.

At present, an extensive network of acoustic thermometry paths for multiyear observations in the Arctic Ocean is projected. The feasibility of acoustic halinometry, i.e., remote observations of salinity change in the upper layer, is also examined by numerical modeling.

- 1. Centre for Marine Science and Technology, Curtin University of Technology, GPO Box U1987, Perth, 6845, Australia, Phone +61-8-9266-4696, Fax +61-8-9266-4799, A.Gavrilov@cmst.curtin.edu.au
- Ocean Science and Technology, Science Applications International Corporation, 1710 SAIC Drive, McLean, VA 22102, USA, Phone 703/676-4784, Fax 703/243-0643, peter@osg.saic.com
- Acoustic Waves Propagation Laboratory, P.P. Shirshov Institute of Oceanology, 36 Nakhimovskii pr., Moscow, 117851, Russia, Phone +7-095-129-1936, Fax +7-095-124-8943, gvv@rav.sio.rssi.ru
- Acoustic Waves Propagation Laboratory, P.P. Shirshov Institute of Oceanology, 36 Nakhimovskii pr., Moscow, 117851, Russia, Phone +7-095-129-1936, Fax +7-095-124-8943, chep@rav.sio.rssi.ru

From the Shoreline Across the Arctic Shelves: Biological Properties of Sea Ice Ecosystems

Rolf R. Gradinger University of Alaska Fairbanks¹, **Bodil A. Bluhm** University of Alaska Fairbanks²

Sea ice is a crucial habitat in polar areas, both in nearshore and offshore waters, and is currently subject to dramatic change with regard to extent and thickness. Recent research has highlighted its significance as a habitat for diverse assemblages of bacteria, protists, and metazoa that drive the ice-associated food chain up to arctic cod and marine mammals. Our research efforts focused on regional characteristics in the abundance, biomass, and diversity of the ice flora and fauna along a gradient from the nearshore, shallow water close to Barrow, Alaska, crossing the shelves of the Chukchi and Beaufort Seas into the deep Canada Basin.

Algal concentration was significantly higher in the sea ice than in the water column both nearshore (max. 330 mg Chl a m⁻³ sea ice, max. 1.6 in 3 m water depth) and on the shelf (max. 1,426 mg Chl a m⁻² sea ice). Ice algae were characterized by their variable ¹³C signature (-9.8 to -25.5‰), which varied primarily as a function of biomass. The metazoan community in the coastal fast ice contained a significant fraction of larvae and juveniles of benthic organisms (mainly polychaetes), which were absent farther offshore. Meiofauna abundance in the coastal fast ice showed large seasonal variations, generally following the increase in available algal biomass: Abundances increased from 17,700 animals m⁻² in Feb 03 to 276,200 m⁻² in June 03.

At present, no seasonal data are available from the offshore locations, but summer abundances of ice meiofauna in the deep Canadian Basin were low (<11,500 m⁻²). In conclusion, our data demonstrate large regional variability in the biological characteristics of sea ice, which should be taken into account when discussing recent changes in the Arctic.

- School of Fisheries and Ocean Sciences, University of Alaska Fairbanks, PO Box 757220, Fairbanks, AK 99775-7220, USA, Phone 907/474-7407, Fax 907/474-7204, rgradinger@ims.uaf.edu
- School of Fisheries and Ocean Sciences, University of Alaska Fairbanks, PO Box 757220, Fairbanks, AK 99775-7220, USA, Phone 907/474-6332, bluhm@ims.uaf.edu

Overview of the Western Arctic Shelf-Basin Interactions (SBI) Project

Jacqueline M. Grebmeier The University of Tennessee

Funded through the NSF Arctic System Science (ARCSS) Program and the Office of Naval Research, the Western Arctic Shelf-Basin Interactions (SBI) project began in 1999 (see http://sbi.utk.edu). The goal of the SBI project is to investigate the production, transformation, and fate of carbon at the shelf-slope interface in the Arctic as a prelude to understanding the impacts of a potential warming of the Arctic. An accumulated body of research indicates that climate change will significantly impact the physical and biological linkages between the arctic shelves and adjacent ocean basins. Phase I of SBI used retrospective research and analyses, opportunistic sampling studies, and modeling to prepare for field work in the Chukchi and Beaufort Seas.

The second phase of the SBI project (2002-2006) involves forty Principal Investigators on fourteen integrated projects working in the Bering Strait region and over the outer shelf, shelf break, and upper slope of the Chukchi and Beaufort Seas. Four successful scientific missions to the Arctic in 2002 were completed using three vessels: the USCGC Healy for two intensive process cruises in spring and summer, the RV Alpha Helix for a mooring cruise in Bering Strait in June, and a July/August mooring deployment cruise on the USCGC Polar Star. This interdisciplinary scientific endeavor enlisted up to thirty-nine scientists from nineteen institutions in the U.S., Bermuda, Canada, and Europe during any single cruise, applying a broad array of physical, biogeochemical, and biological measurements.

The 2003 SBI field season included a late-winter helicopter survey (April), mooring turnaround in Bering Strait via the RV *Alpha Helix* (June) and the SBI moorings in the Chukchi and Beaufort Seas via the USCGC *Healy* (Sept–Oct), as well and an intensive hydrographic and sampling survey cruise of all SBI cruise transects using the RV *Nathaniel B. Palmer* (July–Aug). Plans are underway for the final 2004 field season including: a helicopter survey and field sampling project in April, a spring process cruise in May–June, a mooring cruise in June in the Bering Strait, a summer process cruise in July–August, and a mooring retrieval cruise in the Chukchi and Beaufort Seas in September. The four cruises in 2004 are similar to those undertaken in 2002 and will allow interannual comparisons of processes in the SBI sampling region. Phase II of SBI will continue through 2006 with data synthesis. The final chapter of SBI (Phase III, 2007–2009) will focus on using the new understanding of this productive arctic ecosystem to model and develop scenarios of the potential impacts of climate change on shelf-basin interactions.

SBI Project Office, The University of Tennessee, 10515 Research Drive, Bldg A, Suite 100, Knoxville, TN 37832, USA, Phone 865/974-2592, Fax 865/974-7896, jgrebmei@utk.edu

Reconstructing Marine Resource Usage and Trophic Dynamics at Mink Island Site (XMK-030)

Amy C. Hirons University of Alaska Fairbanks¹, **Maribeth S. Murray** University of Alaska Fairbanks², **Jeanne M. Schaaf** Lake Clark Katmai National Park and Preserve³

Student Poster

The stable isotope signatures of marine vertebrates and seabirds recovered from this archaeological site offer excellent data on past environmental and ecological conditions over a 7,000-year period. Alaska coastal sites contain well-preserved archaeofauna and abundant deposits of marine shellfish. Ocean productivity is recorded in the organic carbon content preserved in marine and freshwater sediments as well as in the organic matrix of marine vertebrate remains. Stable carbon and nitrogen isotopes (d¹³C and d¹⁵N) derived from bone collagen provide information about changes in food web dynamics, productivity levels, and thus, ecosystem changes. Any changes in the length of the marine food web induced by climate change or food web interactions will be exhibited in the d¹⁵N in the bone collagen of marine vertebrates. Changes in marine resource abundance are reconstructed from calculation of relative abundances of marine species in archaeological and other sedimentary deposits. The changes are, in turn, related to perturbations in the natural system.

- 1. Institute of Marine Science, University of Alaska Fairbanks, PO Box 757220, Fairbanks, AK 99775, USA, Phone 907/474-5926, Fax 907/474-7204, ftach@uaf.edu
- 2. Department of Anthropology, University of Alaska Fairbanks, PO Box 757720, Fairbanks, AK 99775, USA, Phone 907/474-6751, Fax 907/474-7453, ffmsm@uaf.edu
- 3. Lake Clark Katmai National Park and Preserve, 4230 University Drive, Suite 103, Anchorage, AK 99508, USA, Phone 907/271-1383, Fax 907/271-1382, jeanne_schaaf@nps.gov

Sea Ice Thickness Measurements by a Low-Frequency Wideband Penetrating Radar

Benjamin Holt California Institute of Technology¹, **Prasad Gogineni** RSL², **Vijay Ramasami** RSL³, **Pannir Kanagaratnam** RSL⁴, **Andrew Mahoney** University of Alaska Fairbanks⁵, **Kyle C. McDonald** California Institute of Technology⁶

The thickness of sea ice is an indicator of the state of ocean circulation and associated air-sea heat exchange within the polar regions, which can have profound impacts on global heat balance and ocean thermohaline circulation. Synoptic and direct measurements of sea ice thickness by remote sensing techniques have proved elusive, with limitations in measurable thickness range or spatial and temporal coverage.

A prototype low-frequency wideband penetrating radar for measuring sea ice thickness was designed and successfully tested at Barrow in May 2003. Electromagnetic modeling and simulations of the complex and lossy sea ice were performed to determine the appropriate radar frequencies needed to penetrate the entire sea ice volume. Based on the simulation results, a prototype radar system was built that included a VHF (50-250 MHz) radar system for measuring thick (1-8 m) arctic sea ice and a UHF (300-1300 MHz) radar system for measuring thin (0.5–2 m) ice in the Arctic and the Antarctic. The field test indicated that the VHF component was sensitive to ice thickness which ranged from 0.5–4 m. In situ measurements of thickness by an EMI and augers were obtained for validation. This study will present comparisons of the radar and in situ measurements and outline challenges associated with measuring ice thickness with VHF radar, with an emphasis on key properties of the snow-ice medium that impact the ability of a radar to characterize the ice thickness.

- Jet Propulsion Laboratory, California Institute of Technology, 4800 Oak Grove Drive, Pasadena, CA 91109, USA, Phone 818/354-5473, Fax 818/393-6720, ben@pacific.jpl.nasa.gov
- RSL, 2335 Irving Hill Road, Lawrence, KS 66045, USA, Phone 785/864-7734, Fax 785/864-7789, gogineni@rsl.ukans.edu
- RSL, 2335 Irving Hill Road, Lawrence, KS 66045, USA, Phone 785/864-7741, Fax 785/864-7789, rvc@ittc. ku.edu
- RSL, 2335 Irving Hill Road, Lawrence, KS 66045, USA, Phone 785/864-7742, Fax 785/864-7789, pkanagar@ittc.ku.edu
- Geophysical Institute, University of Alaska Fairbanks, 903 Koyukuk Drive, Fairbanks, AK 99775, USA, Phone 907/474-5648, Fax 907/474-7290, mahoney@gi.alaska.edu
- Jet Propulsion Laboratory, California Institute of Technology, 4800 Oak Grove Drive, Pasadena, CA 91109, USA, Phone 818/354-3263, Fax 818/354-9476, mcdonald@mail1.jpl.nasa.gov

A New Look At Arctic Polynyas with Multi-Sensor Satellite Data

Benjamin Holt California Institute of Technology¹, **Seelye Martin** University of Washington², **Ron Kwok** California Institute of Technology³, **Robert Drucker** University of Washington⁴

In this study we seek to examine the variability of Northern Hemisphere polynyas and their response to recent large-scale atmospheric patterns. Recent climate changes, starting with the large 1989 shift in the Arctic Oscillation (AO), have strongly affected the ice circulation and export in the Arctic Ocean. It appears likely that polynya activity, and thus their possible role in the variability in the arctic halocline, may be directly related to these significant shifts in atmospheric circulation. However, no recent large-scale remote sensing assessment of arctic polynya activity has been performed during this dynamic period. We have developed a unique approach to detect ice thickness and heat flux within polynyas using a combination of satellite sensors. We are beginning now to apply the technique to time series, first over the Alaskan coastal region and then to the greater Arctic.

This paper describes our multi-sensor approach which combines passive microwave data from SSM/I, AVHRR imagery, SAR imagery from RADARSAT, and scatterometer data from QuikScat. This initial suite of instruments captures the polynya opening and closing and permits tracking of the areas of thin ice formation over time. We start with a validated algorithm for thin ice thickness up to 20 cm and heat flux developed previously using AVHRR. We have found that SSM/I 37 GHz polarization ratio V/H is also sensitive to this same range of thickness, which enables a daily estimate of polynya activity. We will discuss time series results from the large polynya activity off the Alaskan coast with estimates of salt flux and compare these results to published model estimates and measured changes in the Arctic halocline.

- Jet Propulsion Laboratory, California Institute of Technology, 4800 Oak Grove Drive, Pasadena, CA 91109, USA, Phone 818/354-5473, Fax 818/393-6720, ben@pacific.jpl.nasa.gov
- School of Oceanography, University of Washington, PO Box 357940, Seattle, WA 98195, USA, Phone 206/543-6438, Fax 206/543-3354, seelye@ocean.washington.edu
- Radar Science and Engineering, Jet Propulsion Laboratory, California Institute of Technology, 4800 Oak Grove Drive, MS 300-235, Pasadena, CA 91109, USA, Phone 818/354-5614, Fax 818/393-3077, ronald.kwok@jpl.nasa.gov
- 4. School of Oceanography, University of Washington, Box 357940, Seattle, WA 98195, USA, Phone 206/543-8403, Fax 206/543-6073, robert@ocean.washington.edu

Bering Ecosystem Study Program (BEST)

George L. Hunt University of California¹, Phyllis J. Stabeno NOAA², Jeffery Napp NOAA³, Raymond Sambrotto Lamont-Doherty Earth Observatory of Columbia University⁴

We present information on a new research program being planned for the eastern Bering Sea, the Bering Ecosystem Study Program (BEST). In recent decades, components of eastern Bering Sea marine ecosystems have shown unexpected changes in abundance or distribution that, in many cases, correlate with climateassociated physical variability. Thus, the overarching question to be addressed in BEST is: How will climate change affect the ecosystems of the Bering Sea? It is important to resolve this question because the eastern Bering Sea supports stocks of commercial fish that generate more than 40% of all the United States' fish and shellfish landings, is directly or indirectly the source of over 25 million pounds of subsistence foods used by nearly 55,000 Alaska residents, and is home to vast numbers of marine birds and mammals. Understanding the underlying processes responsible for ecosystem responses to climate variability is essential for providing good stewardship and effective management of sustainable human exploitation of the Bering Sea's riches.

- Department of Ecology and Evolutionary Biology, University of California, Irvine, 321 Steinhaus Hall, Irvine, CA 92697-2525, USA, Phone 949/824-6322, Fax 949/824-2181, glhunt@uci.edu
- Pacific Marine Environmental Laboratory, NOAA, 7600 Sand Point Way NE Seattle, WA 98115, USA, Phone 206/526-6453, stabeno@pmel.noaa.gov
- Alaska Fisheries Science Center, NOAA, 7600 Sand Point Way NE, Seattle, WA 98115, USA, Phone 206/526-4148, Fax 206/526-6723, Jeff.Napp@noaa.gov
- Lamont-Doherty Earth Observatory of Columbia University, PO Box 1000, 61 Route 9W, Palisades, NY 10964-1000, USA, Phone 845/365-8402, Fax 845/365-8150, sambrott@ldeo.columbia.edu

Sub-diurnal Mesoscale Sea Ice Deformation in the Spring Beaufort Sea Seasonal Ice Zone and Its Influence on the Sea Ice Mass Balance

Jennifer K. Hutchings University of Alaska Fairbanks¹, Joe Lovick University of Alaska Fairbanks², William D. Hibler III University of Alaska Fairbanks³

We report the findings from a mesoscale ice deformation experiment performed at the ONR ICEX ice camp in the Beaufort Sea, 73°N 146°W, March 26 to April 27, 2003. The camp was at the edge of the multi-year pack north of Prudhoe Bay. On March 26 a lead opened close to the camp, and this lead was monitored continuously for three weeks. GPS receivers were placed in an array around the lead, and position recorded every ten seconds. The deformation and strain rate are calculated and compared to personal airborne observations of larger-scale deformation features in the coastal shear zone.

The sub-diurnal features of the lead scale deformation are investigated and analyzed in relation to synoptic scale forcing of the ice pack. The lead is found to have a twelve-hour and twenty-fourhour cycle in divergence and shear. The character of the deformation is remarkably different between periods of sustained high and low pressure weather systems (identified from NCAR/NCEP reanalysis and personal weather log). It is found that during low pressure the lead deformation is characterized by diurnal closing and opening, with a little shearing and periodic ridge building. In contrast, high pressure periods are characterized by diurnal opening and closing in concert with large shearing events. From analysis of SAR images we find the synoptic time scale deformation in the coastal shear zone follows that observed at the ICEX lead. The volume of new ice produced and ridged in the ICEX lead is estimated, indicating the magnitude of ice mass produced due to tidal and inertial forcing in the Beaufort Sea seasonal ice zone. The dependence of the new ice production on the regional scale wind forcing is investigated,

indicating greater ice production during atmospheric highs, predominately through inertial motion. Our results show that to simulate global sea ice mass it is important to use a constitutive relation and oriented thickness distribution that represents observed lead scale deformation, and that inertial and tidal forcing should be included. Toward this goal, more field data of mesoscale deformation are required.

- International Arctic Research Center (IARC), University of Alaska Fairbanks, PO Box 757320, Fairbanks, AK 99775-7320, USA, Phone 907/474-7569, Fax 907/474-2643, jenny@iarc.uaf.edu
- International Arctic Research Center (IARC), University of Alaska Fairbanks, PO Box 757320, Fairbanks, AK 99775-7320, USA, Phone 907/474-7569, Fax 907/474-2643, joh3@anatexis.com
- International Arctic Research Center (IARC), University of Alaska Fairbanks, PO Box 757320, Fairbanks, AK 99775-7320, USA, Phone 907/474-7569, Fax 907/474-2643, billh@iarc.uaf.edu

Spatial Variations in Sea Ice Habitats, Marine Mammals, and Food Resources

Chadwick V. Jay Alaska Science Center

Changes in sea ice conditions in the Bering and Chukchi Seas affect ice-inhabiting seals and walruses directly by altering the availability of suitable substrate used for resting, molting, and giving birth, and indirectly by altering pelagic and benthic production. Regional shifts in population density would be expected to vary among species because they are distributed variously among ice types and tend to partition food resources. In turn, food web dynamics may be regionally impacted by shifts in these population densities.

For example, the Pacific walrus (*Odobenus rosmarus divergens*) plays a prominent role in the arctic marine ecosystem. They modify the seafloor by tilling large quantities of surficial sediment while rooting for benthic invertebrates, each year resuspending more than nineteen times the annual sediment discharge of the Yukon River. While doing so, they remove as much as three million mt of biomass from the benthos each year, equivalent to 170 times the total annual goundfish landing in Alaska.

Walruses mainly occupy a narrow band of the ice edge in the Chukchi Sea in summer, and divergence zones and polynyas throughout the range of sea ice in the Bering Sea in winter and spring. During years of extreme northern retreat of the pack ice in the Chukchi Sea, toward deeper waters of the Arctic Basin, walruses lose access to their preferred foraging areas over the shallow continental shelf near the ice front and are forced to occupy land haulouts. Similarly, during years of minimal ice extent in the Bering Sea, they lose access to southern regions of the shelf. As a result, their influence on benthic processes from foraging are likely to shift over substantial areas.

Studies that examine the persistence of various ice habitats and their significance to pelagic and benthic production and marine mammal distributions, and interactions between marine mammals and their prey should enable better predictions of the potential impacts of global warming to arctic systems.

U.S. Geological Survey, Alaska Science Center, 1011 East Tudor Road, Anchorage, AK 99503, USA, Phone 907/786-3856, Fax 907/786-3636, chad_jay@usgs.gov

Distribution of the Convective Lower Halocline Water in the Eastern Arctic Ocean

Takashi Kikuchi Japan Marine Science and Technology Center¹, **Koji Shimada** Japan Marine Science and Technology Center², **Kiyoshi Hatakeyama** Japan Marine Science and Technology Center³, **James Morison** University of Washington⁴

We investigate distribution of Convective Lower Halocline water (CLHW) in the eastern Arctic Ocean using observational data. At first, results from icedrifting buoys showed differences of water mass characteristics in the upper ocean in the Amundsen Basin, over the Arctic Mid-Ocean Ridge, and in the Nansen Basin. The CLHW, which is represented as salty water with freezing temperature, covers the Arctic Mid-Ocean Ridge and the Nansen Basin, but the property of CLHW in the Amundsen Basin has been weakened in the early 2000s. The differences of water mass characteristics among these regions were caused by whether effective winter convection occurred in the basin or not.

Using the climatological data, we found that typical CLHW covers only the Nansen Basin. The advance/ retreat of CLHW since the 1990s in the eastern Arctic Ocean was investigated using historical observational data. In the early 1990s, the CLHW covered only the Nansen Basin, which is similar to the result from the climatology. The area of the CLHW extended to the northern side of the Arctic Mid-Ocean Ridge in the mid 1990s, and moreover, the CLHW covered the whole of the Amundsen Basin in the late 1990s. In the early 2000s, the area of CLHW shrank and moved back to the northern side of the Arctic Mid-Ocean Ridge. These results correspond to the results on the surface salinization in the eastern Arctic Ocean.

It should be concluded that the change of cold halocline was caused not only by a change of surface salinity but also by a frontal shift of the whole of the upper ocean in the eastern Arctic Ocean. Accurate ocean current measurement has been conducted using ice-drifting buoys. We found that topographiccontrolled current was dominant over the Lomonosov Ridge and the Arctic Mid-Ocean Ridge. In the Amundsen Basin, mean current direction was from the Lomonosov Ridge to the Arctic Mid-Ocean Ridge in the spring to early summer season. The mean speed is about 2.0 cm/sec. This result is different from the notion that was imaged from sea-ice drift, and suggested that there would be along-isobath difference of water properties within the Amundsen Basin.

- 1. Ocean Observation and Research Department, Japan Marine Science and Technology Center, 2-15, Natsushima-cho, Yokosuka, 237-0061, Japan, Phone +81-46-867-9486, Fax +81-46-867-9455, takashik@jamstec.go.jp
- Ocean Observation and Research Department, Japan Marine Science and Technology Center, 2-15, Natsushima-cho, Yokosuka, 237-0061, Japan, Phone +81-46-867-9485, Fax +81-46-867-9455, shimadak@jamstec.go.jp
- 3. Ocean Observation and Research Department, Japan Marine Science and Technology Center, 2-15, Natsushima-cho, Yokosuka, 237-0061, Japan, Phone +81-46-867-3876, Fax +81-46-867-9455, hatakeyamak@jamstec.go.jp
- PSC/APL, University of Washington, 1013 NE 40th Street, Seattle, WA 98105-6698, USA, Phone 206/543-1394, Fax 206/616-3142, morison@apl.washington.edu

Sub-Daily Sea Ice Motion and Deformation from RADARSAT Observations

Ron Kwok Jet Propulsion Laboratory

We find a persistent level of oscillatory sea ice motion and deformation, superimposed on the large-scale wind-driven field, in mid-winter (February 2003) and spring (May 2002) in the high Arctic over a 200km region centered ~(85°N, 135°W). At this latitude, the RADARSAT wide-swath SAR coverage provides 4–5 sequential observations every day at a sampling frequency near the orbital period of ~101 minutes. Ice motion is derived from the acquired SAR imagery. Periodic correlations in ice motion and deformation can be seen in length scales from 10 km and above, and suggest a twelve-hr oscillation that is more likely associated with the inertial rather than tidal frequencies. Divergence / convergence of $\sim 10-7/s$ or ~0.1–0.2% peak-to-peak is seen in both data sets, with the mid-winter data set having smaller values. These observations are remarkable in that short-period ice motion was previously believed to be inhibited by the strength of the ice pack in the high Arctic during winter. New ice production due to the recurrent openings and closings at these temporal scales, even though small, could be significant within the winter pack.

Polar Remote Sensing, Jet Propulsion Laboratory, MS 300-235, 4800 Oak Grove Drive, Pasadena, CA 91109, USA, Phone 818/952-8455, Fax 818/393-3077, ron.kwok@jpl.nasa.gov

Annual Cycles of Multi-year Sea Ice Coverage of the Arctic Ocean: 1999–2003

Ron Kwok Jet Propulsion Laboratory

For the years 1999–2003, we construct the annual cycles of multi-year (including second year) ice coverage within the Arctic Ocean using the fields of QuikSCAT and RADARSAT backscatter, and records of ice export from satellite passive microwave observations. Between December and May, the time series of multiyear (MY) coverage is derived from the active microwave datasets. For the balance of the year, the coverage is extended using a simple area balance procedure based on area export and deformation. The uncertainties in the estimates are higher in the latter case. Ice export reduces the MY ice coverage over the winter.

At the beginning of each calendar year, the coverage of MY ice is: $3,744 \pm 103 \text{ km}^2$ (2000), $3,834 \pm 103 \text{ km}^2$ (2001), $4,293 \pm 103 \text{ km}^2$ (2002), and $4,016 \pm 103 \text{ km}^2$ (2003). In the mean, MY sea ice covers ~60% of the Arctic Ocean. From the annual cycles, the first-year (FY) ice areas that survive the intervening summers are: $1,065 \pm 103 \text{ km}^2$ (2000), $1,295 \pm 103 \text{ km}^2$ (2001), and $396 \pm 103 \text{ km}^2$ (2002). The MY coverage in 2003 was not reduced significantly following the record minimum in arctic sea ice area in the summer of 2002; the effect is actually seen in the lowest area of surviving FY ice over the three summers. The estimated MY coverage compares reasonably well with the minimums in summer sea ice coverage from passive microwave observations. The discrepancies are discussed.

Polar Remote Sensing, Jet Propulsion Laboratory, MS 300-235, 4800 Oak Grove Drive, Pasadena, CA 91109, USA, Phone 818/354-5614, Fax 818/393-3077, ron.kwok@jpl.nasa.gov

Narwhal Pack-Ice Habitat: Increasing Threats?

Kristin L. Laidre University of Washington¹, **Mads Peter Heide-Jørgensen** Greenland Institute of Natural Resources²

Narwhals (Monodon monoceros) are among the most conspicuous of all cetaceans inhabiting dense arctic pack ice and offer a unique opportunity for examining responses to anthropogenic and global warming-induced impacts in offshore areas. Narwhals make extensive annual migrations from high-arctic summering grounds to wintering grounds occupied between November and April in central Baffin Bay and North Davis Strait. Intense feeding behavior has been documented during winter based on stomach content studies, reduced Greenland halibut (Reinhardtius hippoglossoides) densities, and skewed halibut length frequencies in areas with whales. This suggests a major portion of the annual energy intake for narwhals in high-arctic Canada and West Greenland is obtained in Baffin Bay in winter.

Imminent expansion of an offshore commercial fishery for Greenland halibut threatens narwhal feeding efficiency and overall fitness. Sea ice concentrations on wintering grounds average 97% and less than 3% open water is available between January 15 and April 15. Decreasing trends in the area of open water during the period of maximum month of ice cover have been found on wintering grounds, significantly so in northern Baffin Bay (-0.04% per year, SE 0.02). At the same time, inter-annual variability in the fraction of open water is significantly increasing at +0.03% per year (SE 0.006), leaving few options for narwhals to detect increasing ice trends in their habitat. Due to high site fidelity, complete coverage of the wintering grounds could lead to mass mortality of narwhals, as observed by ice entrapments in coastal areas. Understanding narwhal spatial habitat use patterns will lead to identifying regions that can be considered critical habitat, minimizing effects of anthropogenic factors, and predicting responses to climate change in the high Arctic.

- School of Aquatic and Fishery Sciences, University of Washington, PO Box 355020, Seattle, WA 98195, USA, Phone 206/526-6866, Fax 206/526-6615, Kristin.Laidre@noaa.gov
- Greenland Institute of Natural Resources, c/o National Marine Mammal Laboratory, 7600 Sand Point Way NE, Seattle, WA 98115, USA, Phone 206/526-6680, Fax 206/526-6615, madspeter.heide-joergensen@noaa.gov

Vertical Export of Particulate Organic Carbon and Calibration of Sediment Traps Using ²³⁴Th in the Barents Sea

Catherine Lalande University of Tennessee¹, **Jacqueline M. Grebmeier** University of Tennessee², **Paul Wassmann** University of Tromsø³, **S. B. Moran** University of Rhode Island⁴, **Lee W. Cooper** University of Tennessee⁵

Student Poster

²³⁴Thorium ($t_{1/2}$ = 24.1 days) is a key tracer for determining the vertical export of particulate organic carbon (POC), which can be calculated from the ²³⁴Th deficit and the POC/²³⁴Th ratio of sinking particulate matter. Samples for ²³⁴Th and POC measurements were collected at four stations during the CABANERA cruise from July 8–22, 2003, along a north-south transect in the Barents Sea. Dissolved ²³⁴Th in seawater was measured at five depths at each station (10, 20, 60, 90, 120 m), while particulate ²³⁴Th and POC were measured at three of these depths (20, 60, 120 m). Particulate ²³⁴Th and POC were measured at the same three depths in the drifting sediment traps for the calibration of the traps.

Total ²³⁴Th activities were close to ²³⁸U activity, which indicates that there is no major ²³⁴Th/²³⁸U disequilibrium. At 60 m, the ²³⁴Th fluxes varied from 410.4 to 495.4 dpm/m⁻²/day⁻¹, and are slightly lower in arctic water than in Atlantic water. Ongoing work (POC determinations) will lead to determination of the export fluxes of POC in both seawater and sediment traps.

- Ecology and Evolutionary Biology, University of Tennessee, 10515 Research Drive, Suite 100, Knoxville, TN 37932, USA, Phone 865/974-6160, Fax 865/974-7896, clalande@utk.edu
- Ecology and Evolutionary Biology, University of Tennessee, 10515 Research Drive, Suite 100, Knoxville, TN 37932, USA, Phone 865/974-2592, Fax 865/974-7896, jgrebmei@utk.edu

- Norwegian College of Fishery Science, University of Tromsø, Tromsø, N-9037, Norway, Phone +477-764-4459, Fax +477-764-6020, paulw@nfh.uit.no
- Graduate School of Oceanography, University of Rhode Island, Bay Campus, South Ferry Road, Narrangansett, RI 02882, USA, Phone 401/874-6530, Fax 401/874-6811, moran@gsosun1.gso.uri.edu
- Ecology and Evolutionary Biology, University of Tennessee, 10515 Research Drive, Suite 100, Knoxville, TN 37932, USA, Phone 865/974-2990, Fax 865/974-7896, Icooper1@utk.edu

Arctic Sea Ice Variations and Relations to Atmospheric Forcing

Jouko Launiainen Finnish Institute of Marine Research¹, Pekka Alenius Finnish Institute of Marine Research², Milla Johansson Finnish Institute of Marine Research³, Nick Rayner Hadley Centre for Climate Prediction and Research⁴, Petteri Uotila Courant Institute of Mathematical Sciences⁵

High-latitude atmospheric circulation and the interaction between the atmosphere, sea ice, and ocean are the key processes controlling the climate in the polar areas, and, extend reflections up to subpolar regions. In a project AICSEX (Arctic Ice Cover Simulation Experiment) by the EC we studied the time development of the sea ice variations in the Arctic and in the Baltic Sea, and their relations to large-scale atmospheric forcing.

The arctic sea ice extent and concentration over the last decades (1978 onwards) were studied using the HadISST1 (Hadley Centre, Met Office, UK) data especially. The decreasing trend of the summertime ice extent, reported in the literature, was not continued from 1996 to 2002, and in this light, the current development remains open. Additionally, comparisons of the ice extent and areas of low ice concentration with those of high concentration (compact, over 97%) indicate mutually different time development during the last decades. The large-scale atmospheric forcing, the Arctic Oscillation (AO), was found to correlate with the total sea ice extent and areas of low ice concentration, but also with the area of highconcentration sea ice. However, the correlation was negative with the former and positive with the latter. Trends toward high ice concentration were the most significant in the Greenland Sea, along the Canadian Coast and the Chukchi Sea, all coastal regions away from the central Arctic. This is consistent with the view, in which increased cyclonic atmospheric forcing causes divergence of the central arctic ice field further converging at the boundaries, thus affecting the freshwater balance of the basin.

In the Baltic Sea, the sea ice climate was found to be to a high degree dependent on the northern Atlantic forcing, in practice characterized in terms NAO. Accordingly, sea ice extent, length of the ice season, as well as the ice thickness, correlate and have a causal relationship with the wintertime NAO. After fifteen years of mild ice winters, the last ice winter, 2002–03 was moderate, or even severe from the point of view of winter navigation.

Unfortunately, CGCM models cannot predict AO or its discrete paradigm NAO, and neither, can they link AO and NAO undoubtedly with climate change. Therefore, one cannot justify how much sea ice variations found might come from the global warming and climate change.

Finally, a study in progress on comparison of the arctic sea ice variations and anomalies with those in the Antarctic indicate interesting counter-phase similarities, suggesting global meridional transconnections even up to both polar regions.

- Finnish Institute of Marine Research, PO Box 33, Helsinki, FIN-00931, Finland, Phone +35-896-139-4420, Fax +35-896-323-1025, jouko.launiainen@fimr.fi
- Finnish Institute of Marine Research, PO Box 33, Helsinki, FIN-00931, Finland, Phone +35-896-139-4439, Fax +35-89-323-1025, Pekka.Alenius@fimr.fi
- 3. Finnish Institute of Marine Research, PO Box 33, Helsinki, FIN-00931, Finland, Phone +35-896-139-4425, Fax +35-89-323-1025, Milla.Johansson@fimr.fi
- Hadley Centre for Climate Prediction and Research, Met. Office, Bracknell, Berkshire, RG12 2SY, UK, Phone +44-134-485-4063, Fax +44-134-485-4898, Nick.Rayner@metoffice.com
- Courant Institute of Mathematical Sciences, New York University, 251 Mercer Street, New York, NY 10038, USA, Phone 212/998-3234, Fax 212/995-4121, uotila@cims.nyu.edu

Modeling Ice Algae Growth and Decay in Seasonally Ice-Covered Regions of the Arctic Ocean

Diane Lavoie University of Victoria¹, **Ken Denman** University of Victoria²

Student Poster

Although ice algae are estimated to represent less than 25% of the total primary production in the Arctic Ocean they would be exported to depth more efficiently than pelagic phytoplankton. The timing of ice algae export from the surface layer, which lowers the CO_2 partial pressure of the ocean's surface, would also be important since it occurs just before the melting of the ice cover, thus reducing or suppressing CO_2 outgassing when the ocean's surface is first exposed to the atmosphere.

The importance of ice algae for carbon cycling could also increase with climate change since their abundance is higher in first-year ice, the extent of which could increase with the predicted decrease in multi-year ice. Snow thickness appears to control the onset and decline of the ice algae bloom through its control on the amount of solar radiation that reaches the algae. On the other hand, the rate of ice growth at the ice bottom plays an important role on the ice skeletal layer structure, where ice algae are found. We here explore the effects of these physical forcings on the onset, variability, and decline of an ice algae bloom, using a coupled snow-ice-ice algae model. The latter is part of a more complete ice-ocean ecosystem model that will be used to study carbon cycling on Arctic Ocean shelves, the relative importance of the solubility and biological pumps, and how these processes could be affected by climate change.

- School of Earth and Ocean Sciences, University of Victoria, PO Box 3055, Victoria, BC V8W 3P6, Canada, Phone 250/472-4014, Fax 250/472-4030, lavoied@uvic.ca
- Canadian Centre for Climate Modelling and Analysis, University of Victoria, PO Box 1700 STN CSC, Victoria, BC V8W 2Y2, Canada, Phone 250/363-8230, Fax 250/363-8247, ken.denman@ec.gc.ca

Variability of Sea Ice Thickness and Thickness Changes in the Arctic

Ron Lindsay University of Washington¹, **Jinlun Zhang** University of Washington²

Model calculations of pack ice mean thickness and estimates of its monthly changes due to advective and thermodynamic effects are presented. The model is a coupled ice/ocean model driven with NCEP/NCAR Reanalysis daily air pressure and air temperature fields. The model has ice thickness, enthalpy, and snow depth distributions and has a grid size of 40 km. It includes assimilation of ice extent and ice velocity measurements. The net change in the ice thickness is the sum of the changes due to advection and thermodynamic processes. Means, variability, trends, and principal components of the thickness and thickness changes are presented for each of the four seasons. The relationships of the thickness changes with the Arctic Oscillation and Pacific Decadal Oscillation are also presented.

- 1. Polar Science Center, Applied Physics Laboratory, University of Washington, 1014 NE 40th Street, Seattle, WA 98105, USA, Phone 206/543-5409, Fax 206/616-3142, lindsay@apl.washington.edu
- Polar Science Center, Applied Physics Laboratory, University of Washington, 1013 NE 40th Street, Seattle, WA 98105-6698, USA, Phone 206/543-5569, Fax 206/616-3142, zhang@apl.washington.edu

Palynological Evidence for Holocene Climate Variability in the Laptev and Kara Seas (Eurasian Arctic)

Jens Matthiessen Alfred Wegener Institute for Polar and Marine Research¹, Martina Kunz-Pirrung Alfred Wegener Institute for Polar and Marine Research², Matthias Kraus Alfred Wegener Institute for Polar and Marine Research³

Despite a growing interest in the paleoclimate evolution of the Holocene period in the Siberian sector of the Arctic Ocean, relatively few data are available from marine records of the shallow Siberian shelf seas. Within the frame of the joint Russian-German projects "Geosystem Laptev Sea" and "Siberian River Run-off (SIRRO)," high-resolution records from the Kara and Laptev Seas have been studied for their palynological contents in order to reconstruct sea-surface conditions and freshwater input from the large Siberian rivers during the Holocene.

Holocene dinoflagellate cyst assemblages from both the Kara and Laptev Seas indicate the presence of a marine thermal optimum in the early Holocene. The onset occurred in the Laptev Sea shortly after the transition to the Holocene, though sediment cores studied so far from the inner Kara Sea do not span this period. A long-term cooling in the mid and late Holocene is recognized in both shelf seas, but major steps obviously did not occur synchronously. The records are characterized by few sub-millennia oscillations, suggesting that conditions were relatively stable in the later part of the Holocene. Chlorococcalean algae reflect a variable freshwater input during the Holocene that was related to the post-glacial sea-level rise and retreat of the estuaries of the large rivers, the Ob, Yenisei, and Lena, to their present positions.

 Geosystems, Alfred Wegener Institute for Polar and Marine Research, Columbusstrasse, Bremerhaven, D-27568, Germany, Phone +4-947-148-3115, Fax +4-947-148-3115, jmatthiessen@awi-bremerhaven.de

- 2. Geosystems, Alfred Wegener Institute for Polar and Marine Research, Columbusstrasse, Bremerhaven, D-27568, Germany, Phone +4-947-148-3112, Fax +4-947-148-3111, mpirrung@awi-bremerhaven.de
- 3. Geosystems, Alfred Wegener Institute for Polar and Marine Research, Columbusstrasse, Bremerhaven, D-27568, Germany, Phone +4-947-148-3115, Fax +4-947-148-3115, mkraus@awi-bremerhaven.de

AOOS: The Alaska Ocean Observing System

Molly McCammon Alaska Ocean Observing System

The Alaska Ocean Observing System is part of a growing national network of integrated ocean observing systems that will improve our ability to rapidly detect changes in marine ecosystems and living resources, and predict future changes and their consequences for the public good.

When fully developed, AOOS will

- Serve as the Alaska connection for a national network of observing systems;
- Systematically deliver both real-time information and long-term trends about Alaska's ocean conditions;
- Provide to the public Internet access to cost-free data and information on coastal conditions;
- Be a valuable service for mariners, scientists, industry, resource managers, educators, and other users of marine resources.

Alaska Ocean Observing System, 1007 West Third Avenue, Suite 100, Anchorage, AK 99501, USA, Phone 907-770-6543, mccammon@aoos.org

Observations from the Canada Basin: 1997–2003

Fiona A. McLaughlin Fisheries and Oceans Canada¹, **Eddy C. Carmack** Fisheries and Oceans Canada², **Koji Shimada** Japan Marine Science and Technology Center³, **Motoyo Itoh** Japan Marine Science and Technology Center⁴, **Shigeto Nishino** Japan Marine Science and Technology Center⁵

Canada Basin waters are in transition, responding to the effects of upstream change in atmospheric and oceanic circulation. The Canada Basin is unique in that it receives inflow from the Pacific Ocean, via the Bering/Chukchi Sea, and the Atlantic Ocean, which enters from the Makarov Basin via Fram Strait and the Barents Sea and the Nansen and Amundsen Basins. Observations made during SHEBA/JOIS in 1997-98 and on cross-basin JWACS surveys in 2002 and 2003 showed that Canada Basin waters, and in particular the composition of the halocline, can no longer be viewed as laterally homogeneous and in steady state.

In 1997–98 the halocline was thinner over the Mendeleyev Abyssal Plain and northern Chukchi Plateau. Here, Pacific-origin upper and middle halocline waters occupied the upper 80 m of the water column and underlying Atlantic-origin lower halocline waters were fresher, colder, and much more ventilated than observed in the past. These new observations of a sub-surface oxygen maximum suggest that outflow from the East Siberian Sea now supplies the Canada Basin lower halocline. East of the Northwind Ridge the halocline was thicker and appeared relatively unchanged.

Comparisons will be made with data collected in 2002 and 2003. Nutrients, temperature, and oxygen are used to identify spreading pathways of Pacific and Atlantic-origin waters. Time series data follow the advance of warmer Atlantic-origin waters over the Chukchi Gap and into the southern Canada Basin, signaling the arrival of warm-anomaly Fram Strait Branch waters, first observed upstream in the Nansen Basin in 1990.

- Institute of Ocean Sciences, Fisheries and Oceans Canada, 9860 W. Saanich Road, Sidney, BC V8L 4B2, Canada, Phone 250/363-6527, Fax 250/363-6807, mclaughlinf@pac.dfo-mpo.gc.ca
- Institute of Ocean Sciences, Department of Fisheries and Oceans Canada, 9860 West Saanich Road, Sidney, BC V8L 4B2, Canada, Phone 250/363-6585, Fax 250/363-6746, carmacke@dfo-mpo.gc.ca
- 3. Japan Marine Science and Technology Center, 2-15 Natsushima, Yokosuka, Kanagawa, 237-0061, Japan, Phone +81-46-867-3891, Fax +81-46-865-3202, shimadak@jamstec.go.jp
- Ocean Research Department, Japan Marine Science and Technology Center, 2-15, Natsushima, Yokosuka, 237-0061, Japan, Phone +81-46-867-9488, Fax +81-42-867-9455, motoyo@jamstec.go.jp
- Ocean Research Department, Japan Marine Science and Technology Center, 2-15, Natsushima, Yokosuka, 237-0061, Japan, Phone +81-46-867-9487, Fax +81-46-867-9455, nishinos@jamstec.go.jp

Changes in Arctic Productivity: Is It Ice?

Peter McRoy University of Alaska Fairbanks¹, Rolf R. Gradinger University of Alaska Fairbanks², Alan Springer University of Alaska Fairbanks³, Bodil A. Bluhm University of Alaska Fairbanks⁴, Sara Iverson Dalhousie University⁵, Suzanne Budge Dalhousie University⁶

Has the carrying capacity of the western Arctic and Bering Sea declined? Using stable carbon isotope data from the baleen of bowhead whales as a proxy for food web productivity, Schell (2000) has argued that a drop of 30% to 40% has occurred over the past five decades. While this contention is not without challenge (e.g., Cullen et al., 2001) this remains as the accepted paradigm to account for ecological changes in the region. However, McRoy et al. (2001), using seasonal nutrient depletions on the Bering Sea shelf for the past twenty years, found no such trend in primary productivity. We measured the stable carbon isotope signatures of phytoplankton and sea ice algae in the Beaufort Sea to construct a food-web mixing model with these two primary sources of carbon. The model estimates the proportion of sea ice algal carbon in the diet of the whales. Estimates range from greater than 30% to about 10% since 1945. A strong relationship exists between this trend and the extent of summer sea ice, suggesting that the decline in the whale baleen isotope values is related to a shift from ice algal to phytoplankton carbon.

- Institute of Marine Science, University of Alaska Fairbanks, PO Box 757220, Fairbanks, AK 99775, USA, Phone 907/474-7783, Fax 907/479-2707, ffcpm@uaf.edu
- Institute of Marine Science, University of Alaska Fairbanks, PO Box 757220, Fairbanks, AK 99775, USA, Phone 907/474-7407, Fax 907/474-7204, rgradinger@ims.uaf.edu
- Institute of Marine Science, University of Alaska Fairbanks, PO Box 757220, Fairbanks, AK 99775, USA, Phone 907/474-6213, Fax 907/474-7204, ams@ims.uaf.edu

- 4. Institute of Marine Science, University of Alaska Fairbanks, PO Box 757220, Fairbanks, AK 99775, USA, Phone 907-474-6332, Fax 907-474-7204, bluhm@ims. uaf.edu
- Biology, Dalhousie University, Halifax, Nova Scotia, B3H 4J1, Canada, Phone 902/494-2566, Fax 902/494-3736, siverson@is.dal.ca
- Biology, Dalhousie University, Halifax, Nova Scotia, B3H 4J1, Canada, Phone 902/494-2566, Fax 902/494-3736, budges@is.dal.ca

Submarine Melting at Temperate Tidewater Glacier Termini: How Significant Is It?

Roman J. Motyka University of Alaska¹, Martin Truffer University of Alaska²

One of the most important unresolved questions concerning temperate tidewater glaciers is the role that submarine melting and proglacial convection play in controlling terminus stability. Little is known about ocean thermal forcing of temperate tidewater glaciers even though its seasonal and long-term variation may significantly influence calving speed, terminus dynamics, and ocean convection. Relationships developed from field, experimental, and analytical studies on icebergs' drifting and melting in seawater have been used to estimate submarine melting at calving termini. However, these calculations give estimates that are typically a small fraction of total calving rate.

Recently, Motyka et al. (2003) used heat and mass balance analysis based on glacier and fjord measurements at LeConte Glacier, a tidewater glacier in southeast Alaska that terminates in 250-m-deep water, to estimate submarine melting. They found that proglacial convection was substantial and that submarine melting contributed significantly to ice loss at the terminus during late summer. Melting was at least as significant as calving in controlling terminus position-if not more. In a similar study at Columbia Glacier, Walters et al. (1988) also found that melting there was seasonally significant, with melt being about half the iceberg calving flux during the summer. These field studies indicate that iceberg analogies do not accurately reflect the dynamic process of turbulent convective flow along the terminus face that is driven by discharge of buoyant subglacial and englacial water.

In our model we propose that turbulent upwelling of subglacial freshwater draws in warm ocean waters and that the mixture rises along the submarine face and melts ice. A consequence of this model is that submarine melt rates should vary as a function of ocean water temperature and subglacial discharge. We suggest that seasonal fluctuations in the terminus position of tidewater glaciers are directly related to seasonal changes in submarine melting, much as termini of land-terminating glaciers are affected by seasonal changes in surface ablation.

Submarine melting may also be involved in controlling the long-term stability of tidewater glacier termini through direct oceanic thermal forcing. Submarine melting could help explain the correlation between annual "calving speed" and water depth found for many well-grounded tidewater glaciers. This is because the percentage area of the terminus face exposed to submarine melting would increase as a function of water depth. It has also been noted that the calving speed-water depth correlation only holds when annually averaged values are used and breaks down for shorter time periods. Our model is consistent with this observation as seasonal changes in convective flow and seawater temperatures would significantly affect melt rates but annual melt rates should be approximately the same.

Buoyancy-driven submarine ablation and seawater temperatures could also help explain the order-ofmagnitude disparity in "calving speeds" between tidewater and lacustrine settings. The lack of a strong density contrast and the generally cooler water temperatures encountered at lacustrine calving glaciers would inhibit convection and melting at a sublacustrine face in contrast to submarine environments.

Lastly, there may be a spectrum of submarine melting regimes, from polar ice shelves with little subglacial discharge (e.g., Pine Island, Antarctica) to those with significant subglacial discharge (e.g., Jakobshavn, Greenland) to temperate tidewater glaciers with no floating tongue and strong seasonal subglacial discharge.

- 1. Geophysical Institute, University of Alaska, PO Box 757320, Fairbanks, AK 99775, USA, Phone 907/586-1994, Fax 907/586-5774, jfrjm@uas.alaska.edu
- Geophysical Institute, University of Alaska, 903 Koyukuk Drive, PO Box 757320, Fairbanks, AK 99775, USA, Phone 907/474-5359, martin.truffer@gi.alaska.edu

Basin-Scale Arctic Ocean Transient Tracer Data Sets

Robert Newton Lamont-Doherty Earth Observatory¹, **Peter Schlosser** Lamont-Doherty Earth Observatory², **Bill Smethie** Lamont-Doherty Earth Observatory³, **Brenda Ekwurzel** University of Arizona⁴, **Samar Khatiwala** Lamont-Doherty Earth Observatory⁵

Beginning in about 1987 an international effort has been mounted to gather a baseline of Arctic Ocean hydrography. The LDEO Environmental Tracers Laboratory has participated in the collection, measurement, and analysis of samples for measurement of the tracers ${}^{16}O/{}^{18}O, {}^{3}H/{}^{3}He, {}^{14}C,$ ${}^{39}Ar/{}^{40}Ar$, and CFCs. These tracers yield information on water mass transformations and transit times that cannot be derived from salinity and heat content by themselves. They have been very useful in documenting the changes that are the subject of the oceanic component of SEARCH. We have started to merge the tracer data from many cruises into a single, quality-controlled database.

In this poster, we exhibit some of the most interesting features of the basin-wide data, including: spreading rates for Atlantic-derived boundary currents from "age" tracers; laterally extensive lenses of relatively old water at the base of the halocline; apparent regions of upwelling on the southern flank of the Mendeleyev Ridge, and a sharp discontinuity in diapycnal mixing that correlates to bathymetry, but not to any apparent density structure.

- 1. Lamont-Doherty Earth Observatory, PO Box 1000, Palisades, NY 10964-8000, USA, Phone 845/365-8686, Fax 845/365-8155, bnewton@ldeo.columbia.edu
- Lamont-Doherty Earth Observatory, PO Box 1000, Palisades, NY 10964-8000, USA, Phone 845/365-8707, Fax 845/365-8155, peters@ldeo.columbia.edu
- 3. Lamont-Doherty Earth Observatory, PO Box 1000, Palisades, NY 10964-8000, USA, Phone 845/365-8566, Fax 845/365-8176, bsmeth@ldeo.columbia.edu

- 4. University of Arizona, 1133 East North Campus, Tucson, AZ 85721-0011, USA, Phone 520/626-5945, Fax 520/621-1422, ekwurzel@hwr.arizona.edu
- Lamont-Doherty Earth Observatory, PO Box 1000, Palisades, NY 10964-8000, USA, Phone 845/365-8756, spk@ldeo.columbia.edu

Arctic Changes Observed with Scatterometer Products

Son V. Nghiem California Institute of Technology¹, **Donald K. Perovich** Cold Regions Research and Engineering Laboratory², **David G. Barber** University of Manitoba³

Recent observations indicate that arctic regions are undergoing significant changes. In 2002, sea ice extent shows a record minimum, and surface-melt area over the Greenland ice sheet set a record maximum (Sturm et al., Meltdown in the North, *Sci. Amer.*, 2003; Perovich et al., Assessing, understanding, and conveying the state of the arctic sea ice cover, AGU Fall Meeting, 2003). To observe polar changes, we develop new and/or improved geophysical products from satellite scatterometer data with a frequent coverage (two times per day) over large scales.

Although new compared with other satellite data sets, scatterometer data have been collected by SeaWinds on the QuikSCAT Satellite into the fifth year since its launch in 1999. Together with the followon SeaWinds on the Midori-II Satellite launched last December, a decade of scatterometer data is expected. We have developed and implemented the concept of "satellite stations," at which time series satellite data are collected around special locations such as field experiment sites, weather network stations, data buoys, and instrumented sites. Combined with in situ measurements at these stations, satellite data can be appropriately interpreted to derive geophysical products, and conversely the satellite time series extend the observations over time at the stations. Geophysical products that we derive from scatterometer data include sea ice extent over all seasons, sea ice types including seasonal and perennial ice extent, polynya area, melt onset and freeze-up dates, numbers of melting and freezing days, melting and refreezing zones over ice, duration of melting and freezing seasons, and wind field up to the vicinity of the sea ice edge.

For the first time, our observations at Chuckchi Satellite Station (Perovich's field site) and C-ICE Satellite Station (Barber's field site) consistently reveal the longest melting season in 2002 followed by the shortest freezing season since the beginning of the QuikSCAT data set. Large-scale geophysical products obtained from QuikSCAT data extend the observation over the entire Arctic Basin. These results will help to understand the peculiar record of the cryospheric conditions in 2002. Such observations over long term are important to monitor changes in polar regions.

- 1. Jet Propulsion Laboratory, California Institute of Technology, 4800 Oak Grove Drive, MS 300-235, Pasadena, CA 91109, USA, Phone 818/354-2982, Fax 818/393-3077, Son.V.Nghiem@jpl.nasa.gov
- Cold Regions Research and Engineering Laboratory, U.S. Army, 72 Lyme Road, Hanover, MH 03755, USA, Phone 603/646-4255, Fax 603/646-4644, perovich@crrel.usace.army.mil
- Center for Earth Observation Science, University of Manitoba, University of Manitoba, Winnipeg, Manitoba R3T 2N2, Canada, Phone 204/474-6981, Fax 204/474-7699, dbarber@ms.umanitoba.ca

An Ecopath Model of the Arctic Ocean: The Time Is Ripe

Thomas A. Okey University of British Columbia

Student Poster

The latest generation of Ecopath models are nonsteady-state descriptions of the trophic flows throughout a defined ecosystem (and time period) using biomass, nutrient, or energy units. These models are constructed under mass-continuity constraints and are used to describe the structure and characteristics of a system's food web and to provide a framework and synthesis for learning about whole communities and their respective parts.

Dynamic routines within the (free) Ecopath with Ecosim software allow explorations of the direct and indirect effects of environmental changes, fisheries, pollution, or combinations thereof on the system's biological community and its various components. It now contains tools for distinguishing the relative strength of the various forces shaping these communities. Construction of an Ecopath model of the Arctic Ocean would provide an integrated ecological baseline, an accessible and transparent view of the biological community on a broad scale, and a useful framework for future research and policy planning.

Fisheries Centre, University of British Columbia, 6660 Marine Drive NW, Bldg. 022, Vancouver, BC V6T 1Z4, Canada, Phone 604/822-1636, Fax 604/822-8934, t.okey@fisheries.ubc.ca

Sunlight Removal of CDOM from the Mackenzie River: Implications for Ocean Color in the Beaufort Sea

Christopher Osburn U.S. Naval Research Laboratory¹, **Warwick F. Vincent** Université Laval²

As part of the CASES program (http://www.giroq. ulaval.ca/cases/), we are investigating the influence of the Mackenzie River plume on coastal ocean optical properties in the Beaufort Sea. In particular, we are investigating the transport of colored, or chromophoric, dissolved organic matter (CDOM), which strongly attenuates UV and PAR in natural waters.

In October through November 2002, several samples were collected from upriver, at the river mouth, and along a transect extending offshore, for the following optical measurements of CDOM: dissolved absorptivity (aCDOM), synchronous fluorescence (SF), excitation-emission matrix fluorescence (EEM), and dissolved organic carbon (DOC). These measurements quantitatively and qualitatively characterize DOM in natural waters.

In general, we observed a decrease in aCDOM from the riverine to offshore samples. Spectral slopes indicate a preferential loss of UV-A absorptivity that was supported by SF spectra, which showed a loss of humic and fulvic moieties and predominance of a onering aromatic peak indicative of aromatic amino acids.

In a three-day sunlight exposure experiment designed to simulate the photochemical degradation of CDOM, we observed very fast rates of decrease in aCDOM and SF. In fact, the SF spectra began to emulate offshore SF spectra of Beaufort Sea water. The aCDOM decreased by 13%, 9%, and 5% each day. DOC did not decrease significantly from the initial value until the third day of exposure where we observed a 5% loss of DOC, presumably as CO₂. We will also present results of spectral weighting function calculations used to compare the relative photoreactivity of riverine and marine waters in this region. Our findings suggest that photochemical degradation strongly affects the optical properties of Mackenzie River water entering the Beaufort Sea. We further suggest that the 5% conversion of DOC to CO_2 places an upper limit on the short-term sunlight removal of DOC from surface waters in the Western Canadian Arctic.

- 1. Marine Biogeochemistry Section, U.S. Naval Research Laboratory, Code 6114, 4555 Overlook Avenue SW, Washington, D.C. 20375, USA, Phone 202/767-1700, Fax 202/404-8515, cosburn@ccs.nrl.navy.mil
- Dépt de Biologie, Université Laval, Québec QC, G1K 7P4, Canada, Phone 418/656-5644, Fax 418/656-2043, warwick.vincent@bio.ulaval.ca

Changes in the Overflow Through the Faroe Bank Channel

Svein Østerhus University of Bergen

The Faroe Bank Channel (FBC) is the deepest passage across the Greenland-Scotland Ridge, which separates the Arctic Ocean and Nordic Seas from the North Atlantic. Through the depths of the channel there is a continuous flow of cold, dense water, which contributes about one third of the total dense overflow across the Ridge. Previous investigations have indicated a reduction in the FBC-overflow through the second half of the 20th century, with accelerated reduction toward the end of the period. Here, we present new results of ongoing measurements from the channel, including direct current measurements as well as measurements of water mass properties. From these, we discuss trends in volume flux of overflow waters with different characteristics.

Bjerknes Centre for Climate Research and Geophysical Institute, University of Bergen, Allegaten 70, 5007, Bergen, Norway, Phone +47 55 582607, svein@gfi.uib.no

Sea Ice Velocity in the Fram Strait Monitored by Moored Instruments

Svein Østerhus University of Bergen¹, Karolina Widell University of Bergen², Tor Gammelsrød University of Bergen³

The Fram Strait sea ice velocity was measured by means of a new method using moored Doppler Current Meters in the period 1996–2000. Almost three years of ice velocity observations near 79°N 5°W are analyzed. The average southward ice velocity was 0.16 m/s. The correlation between the ice velocity and the cross-strait sea level pressure (SLP) difference was R = 0.76 for daily means and R = 0.79 for monthly means. The same cross-strait SLP difference exhibits a positive trend since 1950 of 10% of the mean per decade. By a simple linear model, we compute mean sea ice area flux to 850,000 km²/year for the period 1950-2000. Ice thickness, monitored by means of Upward Looking Sonars since 1990, is also discussed. The combined data gave a monthly ice volume flux of 200 km³ during the last decade, with no significant trend.

- Bjerknes Centre for Climate Research, University of Bergen, Geophysical Institute, Allegt. 70, Bergen, N-5007, Norway, Phone +475-558-2607, Fax +475-558-9883, ngfso@uib.no
- Geophysical Institute, University of Bergen, Allegt. 70, Bergen, N-5007, Norway, Phone +475-558-2695, Fax +475-558-8983, karolina.widell@gfi.uib.no
- Geophysical Institute, University of Bergen, Allegt. 70, Bergen, N-5007, Norway, Phone +475-558-2695, Fax +475-558-8983, tor.gammelsrød@gfi.uib.no

Sea Ice Mass Balance Measurements: Insights and Inferences

Donald K. Perovich Cold Regions Research and Engineering Laboratory¹, **Jacqueline Richter-Menge** Cold Regions Research and Engineering Laboratory², **Ignatius Rigor** University of Washington³, **James E. Overland** NOAA - Pacific Marine Environmental Laboratory⁴, **Bruce Elder** Cold Regions Research and Engineering Laboratory⁵, **Thomas C. Grenfell** University of Washington⁶, **Hajo Eicken** University of Alaska⁷

General circulation models indicate that arctic sea ice may be a sensitive indicator of climate change. Accordingly, efforts are underway to improve and expand observing systems designed to monitor changes in the arctic sea ice cover. The mass balance of the ice cover is an important component of such observing systems, since it is an integrator of both the surface heat budget and the ocean heat flux. Satellites provide information on ice extent, as well as the onset of melt and freezeup, and submarine surveys furnish large-scale information on changes in ice thickness. However, neither method delineates potential sources of observed changes: e.g., differences in surface heat budget, variations in ocean heat flux, or modifications due to ice deformation. Ice mass balance data provide this critical insight.

In spite of the importance of the ice mass balance, there is a paucity of data. The available observations indicate that there is significant spatial and interannual variability in the mass balance. There are considerable differences in ice growth, as well as the relative amounts of surface and bottom ablation. Drifting and shore-based manned stations are valuable sources of mass balance data, but are logistically demanding and limited in areal and temporal extent. Station data can be supplemented with autonomous ice mass balance buoys to create a coordinated network of mass balance observing sites. Mass balance data from these sites can be assimilated with other direct and remote sensing data and sea ice models, to provide an estimate of large-scale ice mass balance.

- Cold Regions Research and Engineering Laboratory, 72 Lyme Road, Hanover, NH 03755, USA, Phone 603/646-4255, donald.k.perovich@usace.army.mil
- Cold Regions Research and Engineering Laboratory, 72 Lyme Road, Hanover, NH 03755, USA, Phone 603/646-4266, jacqueline.a.richter-menge@erdc.usace.army.mil
- 3. Polar Science Center APL, University of Washington, 1013 40th Ave NE, Seattle, WA 98105, USA, Phone 206/685-2571, ignatius@apl.washington.edu
- NOAA Pacific Marine Environmental Laboratory, 7600 Sand Point Way, Seattle, WA 98105, USA, Phone 206/526-6795, James.E.Overland@noaa.gov
- Cold Regions Research and Engineering Laboratory, 72 Lyme Road, Hanover, NH 03755, USA, Phone 603/646-4637, bruce.c.elder@erdc.usace.army.mil
- Department of Atmospheric Sciences, University of Washington, Box 351640, Seattle, WA 98195, USA, Phone 206/543-9411, tcg@atmos.washington.edu
- Geophysical Institute, University of Alaska, PO Box 757320, Fairbanks, AK 99775, USA, Phone 907/474-7280, Fax 907/474-7290, hajo.eicken@gi.alaska.edu

Quantitative Importance of Macrofauna: A Test of Sieve Mesh Size Biases on Sampling in a High Benthic Biomass Area

Rebecca Pirtle-Levy University of Tennessee¹, **Jacqueline M. Grebmeier** University of Tennessee², **Lee W. Cooper** University of Tennessee³

Student Poster

The effects of sieve mesh size on estimates of standing stocks of benthic populations was examined on the continental shelf of the Bering and Chukchi Seas, an area with high benthic biomass. Benthic grab samples were collected on a 1.0 mm mesh, and materials passing through that screen were collected on 0.5 mm mesh. Collections were made at 16 stations occupied on the CCGS *Sir Wilfrid Laurier* in July 2003 during an annual cruise associated with the Bering Strait Environmental Observatory in both the Bering and Chukchi Seas.

Results indicate that both mesh sizes retain similar percentage ranges of total individuals at each station, 30-80% for 0.5 mm mesh and 20-70% for 1.0 mm mesh, when compared with combined abundances of both mesh sizes. The total mass collected on the larger 1.0 mm screen ranged from 95% to 99% of all biomass collected on both screens; the remaining wet biomass collected on the 0.5 mm mesh ranged from 0.5% to 2.0% of total biomass on both screens. We are currently evaluating differences in benthic faunal diversity for the two screen sizes using the Shannon-Weaver diversity index. It appears, however, that sampling with a 1.0 mm mesh is a small enough sieve size to adequately estimate benthic biomass on the continental shelves of the Bering and Chukchi Seas and that the macrozoobenthos lost through this sieve size is a relatively small percentage of total biomass.

This is of significance for budgeting and modeling the food needs of benthic-feeding apex predators such as gray whales, walruses, bearded seals, and diving sea ducks that may be impacted by the arctic biological changes that will be one of the foci of the SEARCH research program. Future investigations will focus on the influence of environmental factors such as the cycling of chlorophyll within sediments over annual cycles. We will also investigate the validity of the 1.0 mm screen size in deeper waters where benthic macrofauna are quantitatively less important, such as on the outer continental shelf being studied in the Shelf-Basin Interaction program.

- Ecology and Evolutionary Biology, University of Tennessee, 10515 Research Drive, Suite 100, Knoxville, TN 37932, USA, Phone 865/974-6160, Fax 865/974-7896, rpirtlel@utk.edu
- Ecology and Evolutionary Biology, University of Tennessee, 10515 Research Drive, Suite 100, Knoxville, TN 37932, USA, Phone 865/974-2592, Fax 865/974-7896, jgrebmei@utk.edu
- Ecology and Evolutionary Biology, University of Tennessee, 10515 Research Drive, Suite 100, Knoxville, TN 37932, USA, Phone 865/974-2990, Fax 865/974-7896, Icooper1@utk.edu

Interannual Variability of the Distribution of the Types of the Halocline Within the Central Arctic Basin

Sergey V. Pisarev Russian Academy of Science¹, **David S. Darbinian** Moscow State University²

The shift in position of the frontal zone between the Atlantic- and Pacific-derived waters and the evolution of the cold halocline layer were the outstanding events which demonstrated the changes within the Central Arctic Basin during the 1990s. Similar events in the past were researched using the vast collection of observed temperature-salinity vertical profiles.

The profiles of the WOA-2001, MOODS, old Russian expeditions, and some recent measurements were examined for the search. The regions of the Arctic Basin between the Nansen Basin and the Alpha Ridge were under consideration. Every vertical profile that was deep enough to characterized temperature and salinity from the surface mixed layer up to Atlantic water was ascribed to one of the three types.

Profiles without cold halocline layer were attributed to the first type. Profiles with cold halocline layer were attributed to the second one. The second type of profile was also named as "Atlantic type of halocline." Profiles that included Pacific-derived waters were selected as third type, or "Pacific type of halocline". The primitive expert visual analysis of every profile was carried out to determine the type of profile. The "winter halocline" and "remnant halocline" layers were determined by expert analysis and were not under consideration.

It was established that the frontal zone between the Atlantic- and the Pacific-derived waters shifted from positions along the Lomonosov Ridge several times during the 20th century. At the same time, the disappearance of the cold halocline layer during the first half of the 1990s was the near unique event.

1. P.P. Shirshov Institute of Oceanology, Russian Academy of Science, Nachimovsky prosp., 36, Moscow, 117851, Russia, Phone +7-095-1246158, Fax +7-095-1245983, pisarev@ocean.ru 2. Oceanology Department of the Geographical Faculty, Moscow State University, Moscow, Russia

Observing Ocean Fluxes Through Lancaster Sound of the Canadian Arctic Archipelago

Simon J. Prinsenberg Fisheries and Oceans Canada

Since 1998 researchers from the Bedford Institute of Oceanography have been monitoring the volume, heat, and freshwater fluxes that pass through Lancaster Sound, one of the channels through the Canadian Arctic Archipelago. The aim of this ASOF-West project is to quantify the transports and realize their impact on the heat and freshwater budgets of the Arctic Ocean as well as their impact on the circulation and vertical ventilation of the North Atlantic and the global meridional overturning circulation (MOC).

Time series of salinity, temperature, and velocity, and the derived estimates of the volume, freshwater, and heat fluxes passing through Lancaster Sound show large seasonal and inter-annual variability. The 1998 to 2001 mooring data show that the annual mean fluxes are dominated by summer values. Heat fluxes are predominantly negative, which indicates that the arctic surface water cools the Atlantic. The freshwater ocean flux is generally 1/15 of the volume flux. Seasonal volume fluxes vary from fall/winter lows of 0.1 to 0.4 Sv to high summer values of 1.9 to 2.3 Sv, with the annual mean ranging from 0.5 to 1.2 Sv with a three-year mean of 1.0 Sv.

Bedford Institute of Oceanography, PO Box 1006, Dartmouth, Nova Scotia B2Y 4A2, Canada, Phone 902/426-5928, prinsenbergs@mar.dfo-mpo.gc.ca

Ice Seals as an Indicator of Change in the Arctic Marine Environment

Lori T. Quakenbush Alaska Department of Fish and Game¹, Gay Sheffield Alaska Department of Fish and Game²

Ringed, bearded, spotted, and ribbon seals are the species of Alaska's seals collectively called "ice seals" because of their association with sea ice and their dependence on it for feeding, molting, and pupping. Ice seals are important components of the Bering-Chukchi Sea ecosystem, and because they represent different trophic niches they may be good indicators of changes in the marine prey assemblage. Population estimates for ice seals are not available and not easily attainable due to their wide distribution and the problems related to marine mammal surveys in remote, ice-covered waters.

With no other methods currently available to evaluate population status and trends for these species, population indices such as age at first reproduction, reproductive rate, body condition, and growth are especially important. By collecting tissue samples from seals harvested by subsistence hunters at selected locations we can begin to assess the health and status of each species. Contaminant levels and diet can also be addressed with a sampling program. Changes in prey available to seals can be determined by comparing diet data collected now with that collected in the 1960s, 1970s, and 1980s. Similarly, changes in reproductive rate, growth, and body condition would also be detectable by comparison. Our program has begun to collect samples at five locations. Once we have accumulated large enough sample sizes (by 2006) we will conduct comparisons across decades.

- Arctic Marine Mammal Program, Alaska Department of Fish and Game, 1300 College Road, Fairbanks, AK 99701, USA, Phone 907/459-7214, Fax 907/452-6410, lori_quakenbush@fishgame.state.ak.us
- Arctic Marine Mammal Program, Alaska Department of Fish and Game, 1300 College Road, Fairbanks, AK 99701, USA, Phone 907/459-7248, Fax 907/452-6410, gay_sheffield@fishgame.state.ak.us

Variability of Volume, Heat, and Freshwater Transports Through Fram Strait

Bert Rudels Finnish Institute of Marine Research¹, **Marika Marnela** Department of Physical Oceanography², **Patrick Eriksson** Finnish Institute of Marine Research³, **Ursula Schauer** Alfred Wegener Institute for Polar and Marine Research⁴

The main exchanges of volume, heat, and freshwater between the Arctic Ocean and the world ocean take place through Fram Strait, the only deep connection between the Arctic Ocean and the Nordic Seas. Warm Atlantic water enters on the eastern side in the West Spitsbergen Current, while cold, low-salinity polar surface water and sea ice, as well as denser Arctic Ocean intermediate and deep waters, exit to the west in the East Greenland Current. Since 1980 hydrographic sections extending across the entire strait have been occupied, and after the initiation of the VEINS programme in 1997 hydrographic sections have been taken every year. Geostrophically computed transports of volume, heat, and freshwater for ten years between 1980 and 2001 are presented. A water mass classification is adopted and in addition to the total in- out- and net transports, transports carried by the different waters are also given. The inflow volumes range mostly between 5 and 8 Sv (1,106 m³s⁻¹) and the outflow volumes between 8 and 11 Sv with larger net outflow in recent years. The salinity of the inflow has decreased and a substantial amount of freshwater, possibly from the Barents Sea, has been added to the West Spitsbergen Current.

- Finnish Institute of Marine Research, Finnish Institute of Marine Research, Lyypekinkuja 3A, PO PL33, Helsinki, FIN-00931, Finland, Phone +35-896-139-4428, Fax +35-896-323-1025, rudels@fimr.fi
- 2. Department of Physical Oceanography, PL 33 -Lyypekinkuja 3 A, Helsinki, FIN-00931, Finland, Phone +35-86-139-4483
- 3. Finnish Institute of Marine Research, PO Box 33, Helsinki, FIN-00931, Finland, Phone +35-896-139-4433, Fax +35-896-323-1025, patrick.eriksson@fimr.fi

4. Alfred Wegener Institute for Polar and Marine Research, PO Box 120161 Columbusstrasse, Bremerhaven, D-27515, Germany, Phone +49-714-831-1817, Fax +49-714-831-1425, uschauer@awi-bremerhaven.de

Arctic Warming Through the Fram Strait in the Late 1990s

Ursula Schauer Alfred Wegner Institute¹, **Michael J. Karcher** Alfred Wegner Institute², **Svein Østerhus** University of Bergen³

We present estimates of volume and heat transport through the Fram Strait for the period 1997 to 2000 from data of moored instruments, and discuss them along simulations with a high-resolution ice-ocean model. The observed full-depth annual mean volume transports at 78° 55'N were in the order of 10 Sv both northward and southward with a net transport between 2 and 4 Sv to the south. The annual mean net heat transport across 78° 55'N increased from 16 to 41 TW. This resulted from a very strong increase in heat transport in the West Spitsbergen Current (from 28 to 46 TW) that was not compensated for by an equivalent signal in the southward flow. The heat transport to the south remained constant within error limitations. Only half of the heat flux increase in the West Spitsbergen Current was due to a higher temperature; half of it was due to a stronger flow. Model simulations explain the elevated temperatures in the WSC mainly by a reduced heat loss in the Norwegian Sea.

A similar increase as observed between 1997 and 2000 would have been sufficient to explain the warming of intermediate layers in the Eurasian Arctic observed in the early 1990s. Consequently, we suggest that the warming signal is presently spreading in the interior Arctic Ocean.

- 1. Polar and Marine Research, Alfred Wegner Institute, Postfach 12 01 61, Bremerhaven, 27515, Germany, Phone +49-47-148-3118, Fax +49-47-148-3114, uschauer@awi-bremerhaven.de
- 2. Polar and Marine Research, Alfred Wegner Institute, Postfach 12 01 61, Bremerhaven, 27515, Germany, Phone +49-47-148-3118, Fax +49-47-148-3117, mkarcher@awi-bremerhaven.de
- 3. Bjerknes Centre for Climate Research, University of Bergen, Allegata 70, Bergen, 5007, Norway

Recent Sedimentation Processes and Transport Pathways of Terrigenous Material in the Kara Sea and the Adjacent Arctic Ocean

Frank Schoster Alfred Wegener Institute of Polar and Marine Research¹, Masha V. Bourtman Russian Academy of Sciences², Klaus Dittmers Alfred Wegener Institute of Polar and Marine Research³, Mikhail A. Levitan Russian Academy of Sciences⁴, Tatjana Steinke Alfred Wegener Institute of Polar and Marine Research⁵, Rüdiger Stein Alfred Wegener Institute of Polar and Marine Research⁶

In the frame of the joint Russian-German project, "Siberian River Run-Off (SIRRO): The Nature of continental run-off from the Siberian rivers and its behavior in the adjacent Arctic Basin," the influence and importance of river supply for biological, geochemical, and geological processes in the Kara Sea are investigated. In order to understand the recent sedimentation processes in this region surface sediments in Ob and Yenisei rivers and estuaries as well as in the Kara Sea are investigated for sedimentological (grain-size distribution, clay minerals, heavy minerals) and geochemical (major and minor element concentrations) proxies.

The rivers Ob and Yenisei drain large amounts of water and particulate matter into the Kara Sea and farther into the adjacent Arctic Ocean. From the composition of the surface sediments, the rivers Ob and Yenisei differ from each other. In the sediments of the Yenisei River, black ore minerals and smectite contents and the concentrations of Fe, Ni, Ca, Mg, and Ti are enhanced, compared with the sediments of the Ob River. Among other areas, the Yenisei River drains the Triassic flood-basalt consisting of the Putoran Mountains, which also show higher contents in these parameters. Material from the other areas dilutes the weathered matter from the basalts, so the mentioned elemental contents are not as high as in the basalts, but higher than in the average continental crust.

In the "marginal filter" of the Ob and Yenisei estuaries fine-grained material with an enhanced smectite content dominates. Especially, Mn-, Fe-, Ni-, and Co- concentrations increase in these "marginal filter" zones due to an increasing salinity by decreasing water velocity. In Ob estuary the "marginal filter" zone is extended from approximately 70° to 72°N, and in Yenisei estuary between ca. 71° and 73°N.

Indicated by enhanced Fe- and Ni- concentrations as well as higher smectite contents, recent pathways of terrigenous material in the Kara Sea are determined from the Yenisei Mouth northward to the St. Anna Trough and northeastward to the Vilkitzky Strait.

- Geo System, Alfred Wegener Institute of Polar and Marine Research, Columbusstrasse, Bremerhaven, 27568, Germany, Phone +494-714-831-157, Fax +494-714-831-158, fschoster@awi-bremerhaven.de
- 2. Vernadsky Institute of Geochemistry and Analytical Chemistry, Russian Academy of Sciences, Moscow, Russia
- 3. Alfred Wegener Institute for Polar and Marine Research, Columbusstrasse, Bremerhaven, D-27568, Germany, Phone +494-714-831-157, Fax +494-714-831-158, kdittmers@awi-bremerhaven.de
- 4. Vernadsky Institute of Geochemistry and Analytical Chemistry, Russian Academy of Sciences, Moscow, Russia
- 5. Alfred Wegener Institute for Polar and Marine Research, Columbusstrasse, Bremerhaven, D-27568, Germany
- 6. Alfred Wegener Institute for Polar and Marine Research, Columbusstrasse, Bremerhaven, D-27568, Germany, Phone +494-714-831-157, Fax +494-714-831-158, rstein@awi-bremerhaven.de

New Data Products for the Study of the Climatic System of the Arctic Seas

Igor Smolyar National Oceanic and Atmospheric Administration (NOAA)¹, Sydney Levitus National Oceanic and Atmospheric Administration (NOAA)², Renee Tatusko National Oceanic and Atmospheric Administration (NOAA)³, Gennady G. Matishov Russian Academy of Sciences⁴, Aleksey Zuyev Murmansk Biological Institute⁵, Victor Berger Russian Academy of Sciences⁶, Elena Markhaseva Russian Academy of Sciences⁷

The World Data Center for Oceanography in Silver Spring, Maryland, is collaborating with the Murmansk Marine Biological Institute and the Zoological Institute in Russia to study climate changes in the Arctic and the impact on the development of marine life. This presentation will describe a database, which contains 430,000+ stations of physical and hydrochemical variables and 16,000+ plankton samples for the time period 1810-2001. A statistical analysis has been calculated for each month in order to develop criteria for quality control and to define the limits of variability within the data. Using this database, two time series have been created: 1) a seventy-year time series of temperature and salinity, at different depths, along the Kola section in the Barents Sea which quantitatively describes the variability of these two parameters; 2) a thirty-eight-year time series (from 1961–1998) of temperature, salinity, and zooplankton at a fixed point in the White Sea. This time series consists of three components: a) yearly variability of temperature and salinity anomalies at different depths for the period of time; b) climatological annual cycle of development for sixty-five zooplankton species; and c) the annual cycle of development for these species as a function of temperature and salinity. This time series allows one to describe in quantitative terms the impact of climate variability on the development of zooplankton.

- 1. NODC- E/OC5, National Oceanic and Atmospheric Administration (NOAA), 1315 East West Highway Room 4314, Silver Spring, MD 20910-3282, USA, Phone 301/713-3290 ext 188, Fax 301/713-3303, ismolyar@nodc.noaa.gov
- National Oceanographic Data Center (NODC) E/OC5, National Oceanic and Atmospheric Administration (NOAA), 1315 East West Highway Room 4362, Silver Spring, MD 20910-3282, USA, Phone 301/713-3294 ext 194, Fax 301/713-3303, slevitus@nodc.noaa.gov
- NESDIS Ocean Climate Laboratory (E/0C5), National Oceanic and Atmospheric Administration (NOAA), 1315 East-West Highway - Room 4147, Silver Spring, MD 20910-3282, USA, Phone 301/713-3295 ext 206, Fax 301/713-3303, renee.tatusko@noaa.gov
- Murmansk Marine Biological Institute Kola Science Center, Russian Academy of Sciences, 17 Vladimirskaya Street, Murmansk, 183010, Russia, Phone +7-815-256-5232, Fax +47-7891-0288, mmbi@online.ru
- 5. Murmansk Biological Institute, 17 Vladimirskaya Street, Murmansk, 183010, Russia, Phone +7-8152-565-232, azuyev@online.ru
- White Sea Biological Station, Zoological Institute, Russian Academy of Sciences, Laboratory of Marine Research, Universitetskaya nab 1, St. Petersburg, 199034, Russia, Phone +7-812-328-1311 ext 150, Fax +7-812-114-0444
- 7. Zoological Institute, Russian Academy of Sciences, Laboratory of Marine Research, Universitetskaya nab 1, St. Petersburg, 199034, Russia, Phone +7-812-328-1311 ext 150, Fax +7-812-114-0444, lena@markhaseva.zin.ras.spb.ru

Multi-Disciplinary Investigations at an Arctic Deep-Sea Long-Term Station

Thomas Soltwedel Alfred Wegener Institute for Polar and Marine Research¹, **Karen von Juterzenka** Alfred Wegener Institute for Polar and Marine Research², **Michael Klages** Alfred Wegener Institute for Polar and Marine Research³, **Jens Matthiessen** Alfred Wegener Institute for Polar and Marine Research⁴, **Eva-Maria Noethig** Alfred Wegener Institute for Polar and Marine Research⁵, **Eberhard Sauter** Alfred Wegener Institute for Polar and Marine Research⁶, **Ingo Schewe** Alfred Wegener Institute for Polar and Marine Research⁷

The deep sea represents the largest ecosystem on earth. Due to its enormous dimensions and inaccessibility, the deep-sea realm is the world's least known habitat. To understand ecological ties, the assessment of temporal variabilities is essential. Only long-term investigations at selected sites, describing seasonal and inter-annual variations, can help to identify changes in environmental settings determining the structure, the complexity, and the development of deep-sea communities. The opportunity to measure processes on sufficient time scales will also help to differentiate between natural variabilities and environmental changes due to anthropogenic impacts.

High latitudes are among the most sensitive environments in respect to climate change, a fact urgently demanding the assessment of time series, especially in polar regions. AWI- "Hausgarten" represents the first and only deep-sea long-term station at high latitudes. Following a pre-site study using the French ROV "VICTOR 6000," "Hausgarten" was established in summer 1999 in the eastern Fram Strait west of Spitsbergen. Beside a central experimental area at 2,500 m water depth, we defined nine stations along a depth transect between 1,000– 5,500 m, which are revisited yearly to analyze seasonal and inter-annual variations in biological, geochemical, and sedimentological parameters. In summer 2003, the number of permanent stations was increased to a total of fifteen stations by introducing additional sampling sites along a latitudinal transect following the 2,500 m water depth isobath.

To characterize and quantify organic matter fluxes to the seafloor, we use moorings carrying sedimentation traps. The exchange of solutes between the sediments and the overlaying waters as well as the bottom currents are studied to investigate major processes at the sediment-water interface. A freefalling device carrying respiration chambers, and a micro-profiler being positioned and activated by a ROV are used to assess the oxygen consumption by the benthic community. Gradients in oxygen are also measured from bottom water samples in order to quantify interfacial solute fluxes (including nutrients) and metabolic rates in the benthic boundary layer. These investigations are completed with the use of current meters, handled by the ROV.

A multiple corer is used to retrieve virtually undisturbed sediment samples. Vertical gradients of nutrients, Corg contents, C/N ratios, porosity, and other geochemical parameters are determined to characterize the geochemical milieu of the upper sediment layers. Near-surface sediments are also sampled with the giant box corer for sedimentological, mineralogical, and micropaleontological investigations, to assess source areas for the sediments.

Biogenic sediment compounds are analyzed to estimate activities (e.g., bacterial exo-enzymatic activity) and total biomass of the smallest sedimentinhabiting organisms. Results will help to describe the eco-status of the benthic system. The quantification of benthic organisms from bacteria to megafauna is a major goal in biological investigations.

A number of in situ experiments installed in 1999 and 2001 will help to identify factors controlling the high biodiversity in the deep sea.

 Deep-Sea Research, Alfred-Wegener-Institute for Polar and Marine Research, Columbusstraße, Bremerhaven, 27568, Germany, Phone +4-714-831-1775, Fax +4-714-831-1776, tsoltwedel@awi-bremerhaven.de

- Deep-Sea Research, Alfred Wegener Institute for Polar and Marine Research, Columbusstraße, Bremerhaven, 27568, Germany, Phone +4-714-831-1731, Fax +4-714-831-1776, kjuterzenka@awi-bremerhaven.de
- Deep-Sea Research, Alfred Wegener Institute for Polar and Marine Research, Columbusstraße, Bremerhaven, 27568, Germany, Phone +4-714-831-1349, Fax +4-714-831-1776, mklages@awi-bremerhaven.de
- Deep-Sea Research, Alfred Wegener Institute for Polar and Marine Research, Columbusstraße, Bremerhaven, 27568, Germany, Phone +4-714-831-1568, Fax +4-714-831-1776, jmatthiessen@awi-bremerhaven.de
- Deep-Sea Research, Alfred Wegener Institute for Polar and Marine Research, Columbusstraße, Bremerhaven, 27568, Germany, Phone +4-714-831-1473, Fax +4-714-831-1425, enoethig@awi-bremerhaven.de
- Deep-Sea Research, Alfred Wegener Institute for Polar and Marine Research, Columbusstraße, Bremerhaven, 27568, Germany, Phone +4-714-831-1517, Fax +4-714-831-1425, esauter@awi-bremerhaven.de
- Deep-Sea Research, Alfred Wegener Institute for Polar and Marine Research, Columbusstraße, Bremerhaven, 27568, Germany, Phone +4-714-831-1737, Fax +4-714-831-1776, ischewe@awi-bremerhaven.de

The Circulation of Summer Pacific Water in the Arctic Ocean

Michael Steele University of Washington¹, James Morison University of Washington², Wendy Ermold University of Washington³, Ignatius Rigor University of Washington⁴, Mark Ortmeyer University of Washington⁵, Koji Shimada Japan Marine Science and Technology Center⁶

We present an analysis of Arctic Ocean hydrographic and sea ice observations from the 1990s, with a focus on the circulation of water that originates in the North Pacific Ocean. Hydrographic data from icebreaker and submarine cruises, as well as aircraft-based operations, are discussed. We trace Pacific water throughout the western Arctic Ocean, including the area north of Ellesmere Island, Canada, where observations have recently been taken as part of the North Pole Environmental Observatory (NPEO). NPEO consists of air, sea, and ice studies performed each spring since 2000 in the vicinity of the North Pole, with a base of operations at Alert, Ellesmere Island.

Previous studies have shown the presence of two varieties of relatively warm "summer water" in the vicinity of the Chukchi Sea, i.e., the relatively fresh Alaskan Coastal Water (ACW) and the relatively saltier summer Bering Sea Water (sBSW). Here we extend these studies by tracing the circulation of these waters downstream into the Arctic Ocean. We find that ACW is generally most evident in the southern Beaufort Gyre, while sBSW is strongest in the northern portion of the Beaufort Gyre and along the Transpolar Drift Stream. We find that this separation is most extreme during the early-mid 1990s, when the Arctic Oscillation was at historically high index values. This leads us to speculate that the outflow to the North Atlantic Ocean (through the Canadian Archipelago and Fram Strait) may be similarly separated. Some of this outflow may be influenced by an eastwardflowing current along the continental slope that our limited data indicate may be mostly composed

of ACW, at least downstream of Alaska. As Arctic Oscillation index values fell during the later 1990s, ACW and sBSW began to overlap in their regions of influence. These changes are evident in the area north of Ellesmere Island, where the influence of sBSW is highly correlated, with a three-year lag, with the Arctic Oscillation index. We also note that winter Bering Sea Water (wBSW) seems to generally follow the circulation of sBSW in the Arctic Ocean. Altogether, this brings the number of distinct Pacific water types in our Arctic Ocean inventory to three: ACW, sBSW, and wBSW.

- 1. Polar Science Center, Applied Physics Laboratory, University of Washington, 1013 NE 40th Street, Seattle, WA 98105, USA, Phone 206/543-6586, Fax 206/616-3142, mas@apl.washington.edu
- Polar Science Center, Applied Physics Laboratory, University of Washington, 1013 NE 40th Street, Seattle, WA 98105, USA, Phone 206/543-1394, Fax 206/616-3142, morison@apl.washington.edu
- Polar Science Center, Applied Physics Laboratory, University of Washington, 1013 NE 40th Street, Seattle, WA 98105, USA, Phone 206/543-7112, Fax 206/616-3142, wermold@apl.washington.edu
- Polar Science Center, Applied Physics Laboratory, University of Washington, 1013 NE 40th Street, Seattle, WA 98105, USA, Phone 206/685-2571, Fax 206/616-3142, igr@apl.washington.edu
- Polar Science Center, Applied Physics Laboratory, University of Washington, 1013 NE 40th Street, Seattle, WA 98105, USA, Phone 206/543-1349, Fax 206/616-3142, morto@apl.washington.edu
- Ocean Observation and Research Department, Japan Marine Science and Technology Center, 2-15 Natsushima, Yokosuka, Kanagawa, 237-0061, Japan, Phone +8-146-867-3891, shimadak@jamstec.go.jp

Short-term Variability of River Discharge in the Kara Sea (Arctic Ocean) and Environmental Significance

Rüdiger Stein Alfred Wegener Institute for Polar and Marine Research¹, **Klaus Dittmers** Alfred Wegener Institute for Polar and Marine Research², **Frank Niessen** Alfred Wegener Institute for Polar and Marine Research³, **Jens Matthiessen** Alfred Wegener Institute for Polar and Marine Research⁴

The present state of the Arctic Ocean strongly depends on large river discharge. A significant increase in Siberian river discharge, associated with a warmer climate and enhanced precipitation in the river basins, has been observed during the past decades. The variability in river discharge seems to be related to a cyclic variation of the Northern Hemisphere/arctic atmospheric circulation pattern, i.e., the "Arctic Oscillation (AO)" and the "North Atlantic Oscillation (NAO)." With the importance of river discharge in mind, a Russian-German research project on "Siberian River Run-off (SIRRO)" was initiated to study in detail the freshwater discharge and its short-term variability in space and time (Stein et al., 2003 and further references therein).

Based on the investigation of surface sediments, magnetic susceptibility (MS) data can be used as proxy for Yenisei river discharge into the Kara Sea. The MS records of selected sediment cores from highsedimentation rate areas of the Yenisei estuary indicate a distinct short-term (decadal, centennial to millennial) variability through Holocene times. This variability may reflect natural cyclic climate and river-discharge variations, which might be seen in context with the inter-annual and inter-decadal environmental changes recorded in the high northern latitudes over the past decades, such as, for example, the NAO/AO pattern. Positive NAO/AO phases bringing warm and wet air to the Russian Arctic and causing increased surface temperatures, precipitation, and weathering, may have been the trigger for increased riverine input from the Putoran Massif throughout the Holocene. This

hypothesis, which is important within the ongoing debate about naturally versus anthropogenically driven future climate change, however, has to be proven by further high-resolution multi-proxy arctic climate records.

Reference:

- Stein, R., K. Fahl, D.K. Fütterer, E.M. Galimov, and O.V. Stepanets (Eds.), 2003. Siberian River Run-off in the Kara Sea: Characterisation, Quantification, Variability, and Environmental Significance, *Proceedings in Marine Sciences* Vol. 6, Elsevier, Amsterdam, 484 pp
- 1. Geosystems, Alfred Wegener Institute for Polar and Marine Research, Columbusstrasse, Bremerhaven, D-27568, Germany, Phone +4-947-148-3115, Fax +4-947-148-3115, rstein@awi-bremerhaven.de
- Geosystems, Alfred Wegener Institute for Polar and Marine Research, Columbusstrasse, Bremerhaven, D-27568, Germany, Phone +4-947-148-3115, Fax +4-947-148-3115, kdittmers@awi-bremerhaven.de
- 3. Geosystems, Alfred Wegener Institute for Polar and Marine Research, Columbusstrasse, Bremerhaven, D-27568, Germany, Phone +4-947-148-3112, Fax +4-947-148-3111, fniessen@awi-bremerhaven.de
- Geosystems, Alfred Wegener Institute for Polar and Marine Research, Columbusstrasse, Bremerhaven, D-27568, Germany, Phone +4-947-148-3115, Fax +4-947-148-3115, jmatthiessen@awi-bremerhaven.de

Effects of Variability in Hydrographic Structures on Biological Activity in Bering Strait Over Four Years, 2000– 2003

Terry E. Whitledge University of Alaska Fairbanks¹, **Sang H. Lee** University of Alaska Fairbanks²

The long-term monitoring of the inflow into the Arctic Ocean through the U.S. side of Bering Strait has been conducted over the last four years. The inter-annual variation of nitrate concentration and phytoplankton biomass in the strait were large as a result of different physical structures among the different seasons and years. For example, the physical structure observed in 2002 was unusual due to southward wind and current flows. As a result, low-salinity Alaska Coastal Water (ACW with salinity < 31.8 psu) spread westward on top of higher-nutrient and more saline Bering Shelf Water (BSW with 31.8 < 32.5 psu) extended eastward on the bottom. Eventually, more nitrate was available on the eastern side of Bering Strait and thus more phytoplankton activity was observed in 2002 than in any of the other years. In contrast to that, nitrate concentrations in 2000 were almost depleted when ACW occupied most of the strait and, as a result, the phytoplankton biomass was lowest for the four observation periods. From the limited spatial sampling it appears that the overall fertilization of BSW maintained enhanced biological conditions on the western side of Bering Strait, except in 2000, at least through early September each year.

- 1. Institute of Marine Science, University of Alaska Fairbanks, PO Box 757220, Fairbanks, AK 99775-7220, USA, Phone 907/474-7229, Fax 907/474-7204, terry@ims.uaf.edu
- 2. Institute of Marine Science, University of Alaska Fairbanks, PO Box 757220, Fairbanks, AK 99775-7220, USA, Phone 907/474-7502, Fax 907/474-7204, shlee@ims.uaf.edu

Arctic Oscillation and Interannual Variations of Heat Flux Associated with Oceanic Upwelling

Jiayan Yang Woods Hole Oceanographic Institution

The Arctic Oscillation (AO) is a leading mode of inter-annual and decadal variability in the Arctic. The surface wind stress associated with the AO forces surface oceanic circulation, shifting between a cyclonic and an anti-cyclonic state.

The convergence of the surface Ekman transport, and thus the upwelling rate, vary profoundly between these two states. The change of the oceanic heat flux associated with the upwelling in the difference phases of an AO cycle will be presented and compared with the magnitude of surface heat fluxes.

Physical Oceanography, Woods Hole Oceanographic Institution, Mail Stop 21, Woods Hole, MA 02543, USA, Phone 508/289-3297, Fax 508/457-2181, jyang@whoi.edu

Hydrographic Changes in Baffin Bay, 1916-1999

Melissa Zweng University of Delaware

Student Poster

Baffin Bay serves as a conduit for arctic water to enter the Labrador Sea, as well as for Atlantic water to enter the Arctic Ocean. The temperature and salinity in different regions of Baffin Bay have changed significantly in the period between 1916 and 1999. Most notably, the warm West Greenland Current has increased in temperature at a rate of up to 0.2° C per decade, and this warming appears to have affected the deepest waters of Baffin Bay as well. The water of the Baffin Island Current has also shown a freshening trend.

Physical Ocean Science and Engineering, University of Delaware, College of Marine Studies, 815 Leeds Lane, Newark, DE 19711, USA, Phone 302/367-4148, mzweng@udel.edu

CHANGES IN THE ATMOSPHERE: PRESENTATIONS

Polar Optimized WRF for Arctic System Reanalysis of Arctic Meteorology over Recent Decades

David H. Bromwich The Ohio State University¹, **Keith M. Hines** The Ohio State University²

To gain a better understanding of arctic climate change over recent decades, a high-resolution comprehensive Arctic System Reanalysis (ASR) of the atmosphere, ocean, and land surface is planned. To best understand the processes and feedbacks impacting climate change, we require high-quality representations over a long time series of temporally and dynamically consistent fields. Reanalyses combine a short-term model forecast with all available observations (from the ground, rawinsondes, aircraft, satellites, etc.) to provide optimum analyses of directly measured fields. Short-term forecasts also produce fields that are incompletely monitored or unmeasured (precipitation, evaporation, clouds, etc.) The planned ASR allows a synthesis of several arctic field programs (SHEBA, LAII/ATLAS, ARM) in a physically consistent framework. The high-resolution ASR benefits from the lessons learned during the earlier global reanalyses [National Centers for Environmental Prediction (NCEP)/National Center for Atmospheric Research (NCAR), and ECMWF]. The ASR will eventually encompass a highly detailed treatment of the coupled atmosphere-land-ocean system. The work toward this goal will begin with the atmosphere, with the land and ocean components to follow.

To begin the groundwork for the ASR, the Weather Research and Forecasting (WRF) model is being specially adapted for the polar regions. The WRF is currently in the later stages of development by NCAR and NCEP, and early versions of the model are already available. The WRF is the successor to the Penn State/NCAR Fifth Generation Mesoscale Model (MM5). The polar-optimized version of the new model is the natural choice as the algorithm for the upcoming Arctic Reanalysis. NCAR is developing a robust three-dimensional variational assimilation for WRF to best incorporate the modern arctic in situ and remote sensing data. Moreover, a high-latitude physics package has been previously developed for MM5 by the Polar Meteorology Group of the Byrd Polar Research Center. Based upon this earlier work, improvements to the simulation of cold cloud and the implementation of mixed sea ice and open water grid points are among the adaptations being applied in Polar WRF. The current model, Polar MM5, is used for a variety of applications including real-time Antarctic numerical weather prediction, climatic studies of the El Niño-Southern Oscillation (ENSO) linkage to Antarctica, and studies of the hydrology of arctic river basins. Verification of Polar MM5 versus observations indicates that the model performs well for the highlatitude regions of both hemispheres.

- 1. Byrd Polar Research Center, The Ohio State University, 108 Scott Hall, 1090 Carmack Road, Columbus, OH 43210-1002, USA, Phone 614/292-6692, Fax 614/292-4697, bromwich1@polarmet1.mps.ohio-state.edu
- Byrd Polar Research Center, The Ohio State University, 108 Scott Hall, 1090 Carmack Road, Columbus, OH 43210-1002, USA, Phone 614/292-1079, Fax 614/292-4697, hines.91@osu.edu

Pan-Arctic Contaminant Landscapes: Status and Change

Jesse Ford Oregon State University¹, Derek Muir Environment Canada², Hans Borg Stockholm University³, Maria Dam Food and Environmental Agency⁴, Frank Riget National Environmental Research Institute⁵, Natalia Ukraintseva Moscow University⁶

Assessing spatial patterns of contaminant distribution across the Arctic is a challenging task, but one that is of considerable importance to local subsistence harvests, the understanding of pan-arctic contaminant biogeochemistry, and international policy on contaminant controls. The primary substances of concern are semi-volatile elements and compounds that tend to bioaccumulate and have the potential to compromise immune function, reproduction, and neurobiology (including intellectual function) in higher vertebrates. These include, primarily, mercury (Hg) and persistent organic pollutants (POPs), an operationally defined group of halogenated (Cl, Br, F) compounds. Lead (Pb) and cadmium (Cd) have also been of some interest. The recent (2003) Arctic Monitoring and Assessment Programme (AMAP) reports on heavy metals and POPs, providing stateof-the-science perspectives on the pools, pathways, temporal trends, biological effects, and known information gaps. Briefly, identification of spatial patterns is hampered by insufficient well-documented, intercalibrated spatial information on appropriate matrices. For example, there may be a bull's eye of Hg accumulation among high-order marine predators in the eastern Canadian high Arctic and western Greenland. If true, this would be of substantial importance for subsistence users throughout the Arctic, among both affected and much less affected communities. However, the evidence underlying this pattern is not completely robust. Faunal studies are confounded by trophic interactions and migratory behavior that can and will change with changing climate. Evidence from lake sediment cores, which are thought to track atmospheric deposition, is

still controversial. Further, key elements of arctic biogeochemical cycles are still being revealed (e.g., Hg depletion events, differences in transport among a-, b-, and g-hexachlorocyclohexane, oceanic pathways for contaminant Pb), and the relationship of these to contaminant accumulation in inland vs. coastal vs. marine systems is as yet obscure. This paper will briefly summarize key issues and information gaps, and identify opportunities for cross-linkages with research on atmospheric, fluvial, and oceanic fate and transport, as well as subsistence issues and related effects on human communities.

- 1. Fisheries and Wildlife, Oregon State University, 104 Nash Hall, Corvallis, OR 97331-3803, USA, Phone 541/737-1960, Fax 541/737-1980, fordj@ucs.orst.edu
- National Water Research Institute, Environment Canada, PO Box 5050, Burlington, ON L7R 4A6, Canada, Phone 905/319-6921, Fax 905/336-6430, derek.muir@cciw.ca
- 3. Institute of Applied Environmental Research (ITM), Stockholm University, Stockholm, Sweden
- 4. Food and Environmental Agency, Torshavn, Denmark
- 5. Department of Arctic Environment, National Environmental Research Institute, Roskilde, Denmark
- 6. Department of Geography, Moscow University, Moscow, Russia

New Satellite Observations of Recent Change in the Arctic Climate

Jennifer A. Francis Rutgers University

Measurements of a wide variety of arctic parameters suggest that the region has experienced a rapid, largescale, and perhaps unprecedented change in the past two decades. Over much of the Arctic Ocean, however, surface and atmospheric data are sparse. This void contributes to our incomplete understanding of fundamental arctic variability, deficiencies in model representations of climate processes, and recently highlighted inaccuracies in reanalysis products. Retrievals from polar-orbiting satellites offer a partial solution for this predicament. In this presentation, observed basin-wide changes in several new products derived from twenty years of retrievals from the TIROS Operational Vertical Sounder (TOVS) will be discussed. These products will likely include upperlevel wind fields, advection of heat and moisture, net precipitation, surface longwave radiation, cloud parameters, and surface temperatures.

Marine and Coastal Sciences, Rutgers University, 74 Magruder Road, Highlands, NJ 07732, USA, Phone 732/708-1217, francis@imcs.rutgers.edu

Variability and Trends in the Arctic Climate as Simulated with the Bergen Climate Model

Tore Furevik University of Bergen¹, **Asgeir Sorteberg** Bjerknes Center for Climate Research², **Mats Bentsen** Nansen Environmental and Remote Sensing Center³, **Helge Drange** Nansen Environmental and Remote Sensing Center⁴, **Nils Gunnar Kvamstø** University of Bergen⁵

The Bergen Climate Model (BCM) has been applied to perform a five-member ensemble of 1% per year CO_2 -increase experiments. Initial conditions have been taken from a 300-year control integration with the BCM. Each experiment has been initialized at different strengths of the Atlantic Meridional Overturning Circulation (AMOC), and integrated for eighty years until doubled CO₂ is reached.

We will here present results from the control and perturbation simulations, with focus on the climate variability and trends of the Arctic. In the control integration, BCM realistically simulates the North Atlantic/Arctic Oscillation (NAO), and its observed impacts on sea surface temperature and sea ice distribution. In four out of five perturbation runs, NAO has a trend toward a more positive phase, while in the fifth experiment, extremely negative values during the last decades make the trend flat. Typically the NAO increase is in the order of one standard deviation during doubling of CO₂. At doubled CO_{γ} the annual ensemble mean shows 15% more precipitation in Arctic, and a warming of 3.5° C. Both the changes and the spread in response among the different members are largest in wintertime. In all perturbation runs, the sea ice area shows a steady decrease. After doubled CO_{γ} the winter ice maximum has retreated from the Barents Sea, and the entire Arctic is ice-free during summer. The strength of the AMOC has a negative trend in all members of the ensemble, with a typical decrease of 10% over the eighty years. A similar reduction is not found in the inflow of Atlantic Water to the Nordic Seas. The arctic climate response to the CO, increase is strong

compared with what is found in other models. This is due to the additive effects of a small reduction in the AMOC and maintenance of the oceanic energy transport into the Arctic, increased NAO that increases the atmospheric energy transport into the Arctic, and the general warming due to increased CO₂.

- Geophysical Institute, University of Bergen/Bjernes Centre, Allegt 70, Bergen, N-5007, Norway, Phone +47-55-58-2691, Fax +47-55-58-9883, tore@gfi.uib.no
- 2. Bjerknes Center for Climate Research, Allegt 70, Bergen, N-5007, Norway, Phone +47-55-58-2693, Fax +47-55-58-9883, asgeir.sorteberg@gfi.uib.no
- Nansen Environmental and Remote Sensing Center, Edvard Griegs vei 3a, Bergen, N-5059, Norway, Phone +47-55-20-5875, Fax +47-55-20-5801, mats.bentsen@nersc.no
- G.C. Rieber Climate Institute, Nansen Environmental and Remote Sensing Center, Edvard Greigs vei 3A, Bergen, N-5051, Norway, Phone +47-55-20-5875, Fax 47-55-20-5801, helge.drange@nrsc.no
- Geophysical Institute, University of Bergen, Allegt 70, Bergen, N-5007, Norway, Phone 47-55-58-2898, Fax 47-55-58-9883, nilsg@gfi.uib.no

Pan-Arctic Change over the Instrumental Record

James E. Overland National Oceanic and Atmospheric Administration¹, Muyin Wang University of Washington², Michael C. Spillane University of Washington³

We review recent changes in the Arctic over the last four decades through examination of eighty-six regionally dispersed time series representing seven physical and biological data types. These changes are put into a century-long context of surface air temperature (SAT) records beginning in 1886. The temporal pattern of recent change, as calculated from Principal Component Analysis, has a single regimelike shift near 1989 based on a large number of indices including stratospheric temperatures, the Arctic Oscillation (AO), sea ice declines in several regions, and selected mammal, bird, and fish populations. Almost all terrestrial variables and sub-arctic sea ice extents have a more linear trend. Central arctic variables show an inter-decadal variability, which can be traced back to the 1950s (Vinje 2001).

While there is a particularly strong wintertime decadal signal in the North Atlantic region historical SATs, long-term changes in the remainder of the Arctic are most evident in spring, with generally cool temperatures before 1920 and arctic-wide warming in the 1990s. There are regional/decadal warming events in winter and spring in the 1930s to 1950s, but meteorological analysis suggests that these are the result of intrinsic variability in regional flow patterns. These mid-century events contrast with an arctic-wide AO influence in the 1990s.

- Pacific Marine Environmental Laboratory/NOAA, National Oceanic and Atmospheric Administration, 7600 Sand Point Way NE, Seattle, WA 98115, USA, Phone 206/526-6795, Fax 206/526-6485, James.E.Overland@noaa.gov
- JISAO, University of Washington, Seattle, WA 98115, USA, muyin@pmel.noaa.gov
- 3. JISAO, Seattle, WA, USA

Variability of Arctic Cloudiness from Satellite and Surface Data Sets

Axel J. Schweiger University of Washington¹, Jeff Key NOAA/NESDIS², Xuanji Wang University of Wisconsin³, Jinlun Zhang University of Washington⁴, Ron Lindsay University of Washington⁵

Our knowledge about the variability of arctic cloudiness has been very limited. We basically know its annual cycle and have a rough climatological sense that some areas are cloudier than others.

This is changing. Satellite-derived data sets from the NASA Polar Pathfinder projects allow us to go beyond this and investigate the temporal and spatial variability of clouds in the polar regions.

In this paper we will present results from the TOVS Polar Pathfinder project. We will present changes over the period 1980-98 and compare those with data from other satellite data sets and surface observations. TOVS and AVHRR-based observations both show a significant 5% increase in cloud fraction over the Arctic Ocean during spring and a similar decrease in cloud fraction during winter. Regional changes are even larger. We will investigate the effect of these changes on the surface radiation balance and study the implications of cloud variability on sea ice through modeling experiments.

- 1. Applied Physics Laboratory/Polar Science Center, University of Washington, 1013 NE 40th Street, Seattle, WA 98105, USA, Phone 206/543-1312, Fax 206/616-3142, axel@apl.washington.edu
- NOAA/NESDIS, 1225 W Dayton Street, Madison, WI 53706, USA, jkey@ssec.wisc.edu
- Cooperative Institute for Meteorological Satellite Studies, University of Wisconsin, 1225 West Dayton Street, Madison, WI 53706, USA
- Applied Physics Laboratory/Polar Science Center, University of Washington, 1013 NE 40th Street, Seattle, WA 98105, USA, zhang@apl.washington.edu
- Applied Physics Laboratory/Polar Science Center, University of Washington, 1013 NE 40th Street, Seattle, WA 98105, USA, lindsay@apl.washington.edu

Governing Large-Scale Control in Arctic Modelling

Hans von Storch GKSS Research Center

Regional atmospheric modelling is a downscaling problem. Large-scale atmospheric states are determined by the sphericity of Earth, the meridional radiative contrast, the land-sea-sea ice distribution, the orography determine and the large-scale chaotic dynamics. The regional statistics are due to regional and local chaotic dynamics, conditioned by the large-scale state. In areas with efficient "flushing," as in Western Europe, the time scale for forming a broad range of equivalent but different regional states is generally too short. However, in the Arctic, which cannot be considered a through-flow region, considerable variability is emerging when several regional atmosphere simulations are run with identical boundary values but slightly different initial conditions. Thus, not surprisingly, the arctic circulation is not efficiently governed by lateral boundary values.

The spectral nudging, or large-scale control concept is a suitable approach to force the model to adopt prescribed (e.g., analyzed) large-scale states, while developing realistic, detailed, regional features consistent with the large scale and the physiographic detail.

The method is described, and examples for the performance shown.

Institute for Coastal Research, GKSS Research Center, Max Planck Strasse 1, Geesthacht, 21502, Germany, Phone +49 4152 87 183, Fax +49 4152 87 283, storch@gkss.de

CHANGES IN THE ATMOSPHERE: POSTERS

Modeling Atmospheric Transport of Trace Pollutants to the Arctic: Source-to-Receptor Air Transfer Coefficient Maps: A Tool to Show How Changes in Weather, Climate and Emissions Can Change Contaminant Source Pathways and Deposition Patterns

Paul W. Bartlett City University of New York¹, **Kimberly Couchot** City University of New York²

Air Transfer Coefficient (ATC) maps are in a very limited sense similar to back trajectories, but include much more information than a center line of air movement. The ATC maps represent the environmental fate of a particular contaminant between the source and the receptor: vertical and horizontal dispersion, atmospheric degradation, deposition en route, and the final result, the fraction of the pollutant originally emitted that deposits at the receptor, the air transfer coefficient. The ATC can be multiplied by a known or hypothetical source emission to yield the amount deposited to the receptor.

ATC maps are a product of a CBNS adaptation of NOAA's numerical atmospheric dispersion model HYSPLIT to simulate environmental fate of trace contaminants with meteorological data. CBNS ATC maps presented in this poster include monthly and annual average ATC maps showing how changing weather patterns affect the long distant atmospheric transport of dioxin from North America to selected arctic Nunavut communities and hunting grounds.

We propose to extend this work to other Northern Hemisphere source regions (Japan, Asia, and Europe); add geographical and ecological receptors in Alaska (hunting grounds, biodiversity, polynyas); model years with historical meteorological data to investigate climate change (e.g., arctic oscillation); apply new emission source inventories and future emission scenarios (e.g., growth in China, emission reduction in Canada and the U.S.); distinguish local sources from distant sources (e.g., use the new Alaskan dioxin emission inventory by NACEC); adapt the model for surface-air exchange (oceans, lakes, land surface, vegetation); and model additional trace contaminants measured in the arctic (e.g., PCB, PAH, pesticides).

- Center for the Biology of Natural Systems (CBNS), Queens College, City University of New York, Paul Bartlett, 184 Norfolk St 3C, New York, NY 10002, USA, Phone 212/477-0262, Fax 718/670-4189, paulwoodsbartlett@hotmail.com
- 2. CBNS, Queens College, CUNY, USA

Core Atmospheric Measurements at the Summit, Greenland, Environmental Observatory: GEOSummit

John F. Burkhart Greenland Environmental Observatory¹, Roger C. Bales University of California -Merced², Joseph R. McConnell Desert Research Institute³

A program was recently implemented for longterm measurements of the arctic atmosphere, snow, and other Earth-system components at the Summit, Greenland, Environmental Observatory (GEOSummit), located at an elevation of 3,100 m on the Greenland ice sheet. GEOSummit was the site of the Greenland Ice Sheet Project 2 (GISP2) ice core drilling, completed in 1993, and has been a site of atmospheric, snow, and other geophysical measurements since then. It is currently the only high-altitude site for continuous atmospheric and related measurements in the Arctic. Many of these measurements, previously made intermittently at GEOSummit, resumed on a continuous basis beginning in summer 2003 and will be publicly available.

There are three main science drivers for the measurement program. First, core atmospheric and snow measurements provide a baseline for the continued operation of GEOSummit as a longterm site for year-round measurements of climate change indices. Second, a number of processes that could amplify atmospheric change need consistent measurements and systematic study. For example, recent evidence indicates that important atmospheric chemical constituents undergo temperature-dependent exchange with ice/snow, and that some species are photochemically transformed and/or produced within the sunlit surface snowpack. The availability of the GEOSummit measurements encourages and facilitates multi-disciplinary research by providing a highquality core of baseline observations. Third, current investigations to determine the long-term cycling, seasonality, and preservation of key compounds in the surface snow, and their relation to paleoclimatic records preserved in ice cores, use the year-round

records made available through GEOSummit. Because changes in arctic atmospheric circulation are cyclic over periods of 4–5 years and greater, long-duration measurements are critical to place observed changes in a long-term perspective.

The current program continues and expands the core baseline measurements at GEOSummit for a fiveyear period, beginning in summer 2003. GEOSummit is currently a partnership between NSF-OPP, NOAA-CMDL, and investigators from Denmark, Germany, and Switzerland. Baseline measurements include meteorology, radiation, tropospheric and aerosol chemistry, snow properties, and snow chemistry as well as carbon cycle compounds, chlorofluorocarbons, radiation, and ozone. Average water accumulation at GEOSummit is $21 \text{ g/cm}^2 \text{ y}^{-1}$, with annual patterns varying significantly from year to year. The mean annual temperature is ~-30°C, varying between -70° and 0°C. Near-surface summertime ozone averages 55 ppbv. Aerosol fluxes and atmospheric gas concentrations (e.g., O_3 , CO, CO₂, CH₄) exhibit characteristic annual cycling.

- 1. Science Coordination Office, Greenland Environmental Observatory, PO 2039, Merced, CA 95344, USA, Phone 209/724-4347, Fax 520/621-1422, johnny@hwr.arizona.edu
- School of Engineering, University of California Merced, PO 2039, Merced, CA 95344, USA, Phone 209/724-4348, Fax 209/724-4356, roger@eng.ucmerced.edu
- Hydrologic Sciences Division, Desert Research Institute, 2215 Raggio Parkway, Reno, NV 89512, USA, Phone 775/673-7348, Fax 775/673-7363, jmcconn@dri.edu

The National Oceanic and Atmospheric Administration (NOAA) SEARCH Initiative

John Calder NOAA¹, Jacqueline Richter-Menge Cold Regions Research and Engineering Laboratory², Taneil Uttal NOAA³, James E. Overland NOAA⁴

NOAA is one of eight federal agencies participating in the implementation of the SEARCH science plan. With a mission to understand and predict changes in the Earth's environment, and conserve and manage coastal and marine resources to meet the Nation's economic, social, and environmental needs, NOAA has a particularly important role to play in SEARCH. Two of NOAA's strongest attributes are established observation and modeling capabilities. The observational component includes acquisition and archiving of both regional and global-scale environmental data sets. The modeling component includes ingestion of these data into forecast and climate models for forecasting, hindcasting, and nowcasting.

NOAA has initiated its SEARCH program with seed activities that address high-priority issues relating to the atmosphere and the cryosphere. The three primary foci of the current program include:

- Establishing long-term radiation, cloud, and aerosol Arctic Atmospheric Observatories to improve detection of environmental Arctic change in the lower and upper atmosphere.
- Initiation of a long-term international program to document and attribute changes in ice thickness through direct measurements and modeling.
- Reanalysis of NOAA satellite data (TOVS radiances), surface observations (data rescue, acquisition, development of interdisciplinary climate indices) and model outputs (NCEP and Arctic WRF) and development of a near real-time Arctic Change Detection System.
- 1. Arctic Research Office, NOAA, 1315 East West Highway, Silver Spring, MD 20910-3282, USA, Phone 301/713-2518, Fax 301/713-2519, John.Calder@noaa.gov

- Cold Regions Research and Engineering Laboratory, 72 Lyme Road, Hanover, NH 03755, USA, Phone 603/646-4266, Jacqueline.A.Richter-Menge@erdc.usace.army.mil
- 3. Environmental Technology Laboratory, NOAA, 325 Broadway, Boulder, CO 80305, USA, Phone 303/497-6409, Fax 303/497-6181, Taneil.Uttal@noaa,gov
- Pacific Marine Environmental Laboratory, NOAA, 7600 Sand Point Way NE, Seattle, WA 98115-6349, USA, Phone 206/526-6795, Fax 206/526-6485

FIRE.ACE Cloud Microphysical Observations and Their Parameterization: Emphases on Cloud Cover and Integration of Observations

Ismail Gultepe Meteorological Service of Canada¹, **George A. Isaac** Meteorological Service of Canada²

The purpose of this presentation is to summarize the arctic cloud microphysical observations collected during the First International (ISCCP) Regional Experiment-Arctic Cloud Experiment (FIRE.ACE) flights made over the Surface Heat Budget of the Arctic (SHEBA) and Beaufort Sea area in April 1998. The observations were collected with instruments mounted on the National Research Council (NRC) Convair-580 of Canada. The main observations were temperature, dewpoint, ice and liquid particle size, concentration, aerosol size and concentration, condensed water content, and 3-D wind measurements. The observations were analyzed along constant-altitude flight legs and used to generate profiles.

The results showed that in situ observations can be used for validating model results, verifying remote sensing observations, and studying turbulent fluxes over leads and polynyas, airmass effects on cloud formation, and cloud cover parameterizations. Integration of observations indicated that in situ observations were a vital part of comparisons. The conclusion is that ice nucleation processes need accurate measurements of ice particles at small sizes to better understand the arctic cloud physical processes, e.g., ice nucleation and particle growth, that were extensively used in radiative and moisture budget calculations. These results are directly related to the goals of the Studies of Environmental Arctic Change (SEARCH) program.

- Cloud Physics Research Division, Meteorological Service of Canada, 4905 Dufferin Street, Toronto, ON M3H 5T4, Canada, Phone 416/739-4607, Fax 416/739-4211, ismail.gultepe@ec.gc.ca
- Cloud Physics Research Division, Meteorological Service of Canada, 4905 Dufferin Street, Toronto, ON M3H 5T4, Canada, Phone 416/739-4605, Fax 416/739-4211, george.isaac@ec.gc.ca

The Urban Heat Island in Winter at Barrow, Alaska

Kenneth M. Hinkel University of Cincinnati¹, Frederick E. Nelson University of Delaware², Anna E. Klene University of Montana³, Julianne H. Bell University of Cincinnati⁴

The village of Barrow, Alaska, is the northernmost settlement in the United States and the largest native community in the Arctic. The population has grown from about 300 residents in 1900 to more than 4,600 in 2000. In recent decades, a general increase of mean annual and mean winter air temperature has been recorded near the center of the village, and a concurrent trend of progressively earlier snowmelt in the village has been documented. Satellite observations and data from a nearby climate observatory indicate a corresponding but much weaker snowmelt trend in the surrounding regions of relatively undisturbed tundra. Because the region is underlain by ice-rich permafrost, there is concern that early snowmelt will increase the thickness of the thawed layer in summer and threaten the structural stability of roads, buildings, and pipelines.

Here we demonstrate the existence of a strong urban heat island (UHI) during winter. Fifty-four data loggers were installed in the ~150 km² study area to monitor hourly air and soil temperature, and daily spatial averages were calculated using the 6-7 warmest and coldest sites. During winter (December 2001–March 2002), the urban area averaged 2.2° C warmer than the hinterland. The strength of the UHI increased as wind velocity decreased, reaching an average value of 3.2° C under calm (< 2 m s⁻¹) conditions and maximum single-day magnitude of 6° C. UHI magnitude generally increased with decreasing air temperature in winter, reflecting the input of anthropogenic heat to maintain interior building temperatures. On a daily basis, the UHI reached its peak intensity in the late evening and early morning. There was a strong positive relation between monthly UHI magnitude and natural gas production/ use. Integrated over the period September-May, there was a 9% reduction in accumulated freezing degree days in the urban area. The evidence suggests that

urbanization has contributed to early snowmelt in the village.

- 1. Department of Geography, University of Cincinnati, Cincinnati, OH 45221-0131, USA, Phone 513/556-3421, Fax 513/556-3370, Kenneth.Hinkel@uc.edu
- Department of Geography and Center for Climatic Research, University of Delaware, 216 Pearson Hall, Newark, DE 19716, USA, Phone 302/831-0852, Fax 302/831-6654, fnelson@udel.edu
- Department of Geography, University of Montana, 216 Pearson Hall, Missoula, MT 59812, USA, Phone 302/831-0789, Fax 302/831-6654, klene@udel.edu
- 4. Department of Geography, University of Cincinnati, Cincinnati, OH 45221, USA

Arctic Modes of Temperature Variability During the Past 500 Years: Relating Summer to Winter

Peter J. Huybers Massachusetts Institute of Technology¹, **Konrad A. Hughen** Woods Hole Oceanographic Institute², PARCS High-Resolution Working Group³

A circum-arctic array of paleoclimate records provides for the identification and reconstruction of warmseason (May through October) arctic modes of variability over the past 500 years. The paleoclimate array is composed of tree rings, varved lake sediments, and ice layers, most of which are annually resolved. The array's leading Empirical Orthogonal Functions (EOFs) are significantly correlated with the leading EOFs of warm-season temperature variability from the NCEP-NCAR reanalysis. These EOFs can be identified with 1) changes in mean temperature, 2) the Arctic Oscillation, and 3) a Urals Trough wave number three circulation pattern.

A major question is the relationship of these warmseason modes of variability with their cold-season counterparts. This relationship is explored in the context of 1) pressure and temperature variability in the NCEP-NCAR reanalysis over the past fifty years, and 2) temperature variability in the Climate Research Unit's gridded compilation over the past 140 years. Insights are used to interpret the warm-season paleoclimate reconstructions in the context of the fullannual variability of arctic temperatures. This aids in putting recent positive trends in the Arctic Oscillation and mean arctic temperature in perspective with the natural background variability of the arctic system.

- 1. Earth, Atmospheric, and Planetary Sciences, Massachusetts Institute of Technology, 77 Massachusetts Avenue, Room 54-1724, Cambridge, MA 02139, USA, Phone 617/233-3295, phuybers@mit.edu
- Marine Chemistry and Geochemistry, Woods Hole Oceanographic Institute, 360 Woods Hole Road, Woods Hole, MA 02543, USA, Phone 508/289-3353, Fax 508/457-2193, khughen@whoi.edu
- 3. www.ncdc.noaa.gov/paleo/parcs, USA

Structure of Surface Level Pressure (SLP) Variability Over the Arctic from 1948–2001 and Future Climate Change

Oleg Y. Korneev High Naval College by name of the Great Peter

The weather of the northern countries depends on the state of the atmosphere over the Arctic. We investigate the structure of variability of SLP over the Arctic, including the synoptic nature of its components and the temporal tendency associated with recent climate change. The daily SLP fields above the Arctic for 1948–2001 (NCEP/NCAR) are analyzed using Empirical Orthogonal Functions (EOFs). The basis of the investigations was a temporal variability of the factors of the decomposition of the daily SLP fields by annual EOF for 1948–2001.

The results of the study are:

- 1. The first six EOFs account for 88% and 80% of the total SLP variance in the Arctic during February and August, respectively. EOF 1 accounts for about 32% of this variance. EOF 2 accounts for 21%. EOF 3 accounts for 13%.
- 2. The melting of snow during spring along coasts in the latitude zone 50°–60°N is closely correlated with the monthly variability of EOF 1. This correlation between EOF 1 and snowmelt is larger than the correlation between EOF 1 and incident solar radiation.
- 3. The monthly variability of EOF 2 is closely correlated with the month anomalies of incoming solar radiation in the latitude band 57.5°–82.5°N.
- 4. The monthly variability of EOF 3 is closely correlated with the variability of the SLP anomaly over the Beaufort Sea, i.e., where the Arctic Anticyclone (AA) occurs in the climatology.
- 5. To study the synoptic core of each physical factor, we approximate the mean monthly SLP field as a linear combination of EOFs 1–6.
- 6. The time series of the annual indices for EOFs 1– 6 over 1948–2001 does not exhibit a pronounced, monotonic trend, such as one might expect in a hypothetical warming of climate.

- 7. The recent tendency of temporal variability of EOFs 1–6 may be interpreted as a relaxation of the AA and a deepening of the Climatic Cyclone over the Norwegian Sea. If continued, this tendency would have important consequences for the weather northern countries.
- 8. The penetration of blocking anticyclones from Europe and Eastern Siberia to the North Pole has a pronounced periodical character (3–4 years). At present, the intensity of the penetration and associated meridional air mass transfer is decreasing; hence, the intensity of zonal of air mass transfer is increasing.
- 9. Using the spatial scale of SLP variability over Arctic, we developed a quantitative classification of the daily SLP fields. From this we computed basic statistics and developed a New Modification (NM) of the Objective Analysis Method (OAM). The given method was successfully tested on cases of SLP pattern effects on the drift of position buoys in the Arctic Ocean. The NM is about 50% better than the existing OAM.

Thus, these results could be useful for understanding the nature of arctic SLP variability and for defining the future temporal tendency of the climate change.

Department of Meteorology, High Naval College by name of the Great Peter, 36, Str. Rosenstein, Saint-Petersburg, 198095, Russia, Phone +7-812-252-2112, Fax +7-812-252-4416, korneev@sevmorgeo.com

Long-Term Variability of Free Atmosphere in the Arctic

Alexander P. Makshtas University of Alaska Fairbanks¹, **Valentina V. Maistrova** Arctic and Antarctic Research Institute²

We provide a short description of a database created by IARC and AARI using unified modern techniques. The first version of the data set contains radio soundings executed north of 65°N on the Russian coastal and island polar stations (more than one million soundings). Together with existing archives, this new data set, after additional control and improvement, will make it possible to investigate seasonal and inter-annual variability of the main parameters of the troposphere, stratosphere, and atmospheric boundary layer. The data will also be used to obtain new estimates of energy and moisture fluxes across the 70th parallel. Additionally, the final version of the improved and extended data set from the "North Pole" drifting stations (up to 33,000 soundings) have been prepared and are now available for analysis.

Preliminary investigations of the free atmosphere above the Canadian Arctic Basin, based on the "North Pole" data, showed that in 70% of the winter soundings the inversion base was at the surface; boundary layer height did not exceed 200 m; and mean temperature gradient in the inversion layer was 0.5–1.0 C0/100 m. Low-level jets were found in 30% of the soundings. During the investigated period (1955– 1991) the boundary layer height and surface inversion depth tended to decrease; the vertical temperature difference through the inversion tended to increase in rough agreement with the index of atmospheric vorticity.

Long-term variations of the free atmosphere temperature and humidity in the North Polar Region (60–90 N) have been investigated using the original database, which combines the results of soundings on 116 aerological stations, ship observations and observations on the drifting stations "North Pole". The analysis of temperature trends for 1959–2000 shows that the mean air temperature in the North Polar Region increased in the low and middle troposphere (850–400 hPa) and decreased in the upper troposphere and in the stratosphere. At the same time, the total energy of the polar atmosphere attributed to the so-called "mean energetic level" does not show any identifiable trends but does show long-term variation. Preliminary estimations of temporal variability of mean specific humidity on 850, 700, 500, 400, and 300 hPa levels showed a pronounced increase from surface to 850 hPa, and decrease above 850 hPa.

Quite preliminary examination of the data from the polar station on the Dickson Island with the longest period of record showed that the warming in the Arctic during the 1930s was quite different from recent. During that time the temperature increased in the whole troposphere and low stratosphere, in comparison with the recent increase of air temperature in the low troposphere and its decrease in the upper troposphere and stratosphere.

Our future plans include creation of a complete historical data set of the soundings; comprehensive statistical analysis of spatial-temporal variability of the main characteristics of the free atmosphere; estimation of energy and water vapor exchange with middle latitudes under different types of atmospheric circulation; and comparison with NCEP-NCAR and ECMWF reanalysis.

- 1. International Arctic Research Center, University of Alaska Fairbanks, 930 Koyukuk Drive, PO Box 757335, Fairbanks, AK 99775-7335, USA, Phone 907/474-2678, Fax 907/474-2643, makshtas@iarc.uaf.edu
- Arctic and Antarctic Research Institute, 38 Bering Street, St. Petersburg, 199397, Russia

A Novel Analytical Approach Greatly Expands Ice Core Records of Climate Change and Industrial Pollution

Joseph R. McConnell University and Community College System of Nevada¹, P. Ross Edwards University and Community College System of Nevada², J. Ryan Banta University and Community College System of Nevada³, Diana Solter-Goss University and Community College System of Nevada⁴

Detailed records of biogeochemistry, atmospheric transport processes and pathways, volcanism, biomass burning, industrial pollution, and dust deposition are archived in glaciers and ice sheets. Although highresolution analytical methods were developed over the past decade for a few soluble chemical species and ions, traditional ice core chemical measurements were based on discrete sampling, thereby limiting depth resolution and the range of depths sampled. We recently developed a method for making continuous, very-high-resolution measurements of a broad spectrum of trace elements in ice cores. A continuous ice core melter is connected directly with a traditional continuous flow analysis system to a double focusing inductively couple plasma (ICP) mass spectrometer and ICP emission spectrometer. Longitudinal samples of an ice core are melted in sequence, with the meltwater from the uncontaminated inner region of the sample fed to the analytical instruments in real time.

We applied this new method to ice cores from Greenland to develop a continuous record of total (soluble and insoluble) Na, Mg, Al, S, Ca, Y, Cr, Mn, Fe, Co, Cu. Rb, Sr, and Pb concentrations. These highresolution measurements, which correspond to recent decades to centuries and have temporal resolutions of ~25 samples yr¹, provide important new insights about the sources of impurities found in Greenland and about atmospheric transport processes. For example, while previous studies of Pb deposition during recent decades assumed that leaded gasoline emissions were the dominant source of Pb in central Greenland, our continuous measurements show that ~50% of the increases in annual Pb flux and crustal enrichment from preindustrial levels to the 1970 maximum occurred from 1870 to 1890, more than fifty years before the introduction of leaded gasoline, thus suggesting that North American smelters and coal burning were likely sources.

The high temporal resolution and broad spectrum of analytes afforded by this new method provide unprecedented details of long-term changes in atmospheric chemistry and transport, leading to a better understanding of the impact of climate and human activities on the biogeochemistry of Greenland and the remote Arctic.

- Desert Research Institute, University & Community College System of Nevada, 2215 Raggio Parkway, Reno, NV 89512, USA, Phone 775/673-7348, Fax 775/673-7363, jmcconn@dri.edu
- Desert Research Institute, University & Community College System of Nevada, 2215 Raggio Parkway, Reno, NV 89512, USA, Fax 775/673-7363, redwards@dri.edu
- Desert Research Institute, University & Community College System of Nevada, 2215 Raggio Parkway, Reno, NV 89512, USA, Phone 775/673-7442, Fax 775/673-7363, Ryan.Banta@dri.edu
- Desert Research Institute, University & Community College System of Nevada, 2215 Raggio Parkway, Reno, NV 89512, USA, Phone 775/674-7069, Fax 775/673-7363, dsg@dri.edu

Model Estimates of Wind Stress in Nares Strait and Smith Sound

Roger M. Samelson Oregon State University¹, **Phil Barbour** Oregon State University²

As part of an observational program to estimate freshwater fluxes through the Canadian Archipelago, a multiply nested mesoscale model is used to estimate wind stress in the Nares Strait and Smith Sound channels west of Greenland. The high-resolution model fields will be compared, where possible, with other available model products and observations. Preliminary results are presented and discussed.

- COAS, Oregon State University, 104 Ocean Admin Bldg, Corvallis, OR 97331-5503, USA, Phone 541/737-4752, Fax 541/737-2064, rsamelson@coas.oregonstate.edu
- 2. Oregon State University, Corvallis, OR 97331-5503, USA

Simulated Changes in the North Atlantic Climate in an Ensemble of CO, Increase Experiments with the Bergen Climate Model

Asgeir Sorteberg University of Bergen¹, **Tore Furevik** University of Bergen², **Nils Gunnar Kvamstø** University of Bergen³, **Helge Drange** Nansen Environmental and Remote Sensing Center⁴

A coupled global climate model (Bergen Climate Model) has been applied to perform a five-member ensemble of 1% per year CO_2 increase experiments. Initial conditions have been taken from a 300-year control integration with the BCM. Each experiment has been initialized at different strengths of the Atlantic Meridional Overturning Circulation (AMOC), and integrated for eighty years until doubling of CO_2 was reached.

The response of the Arctic to increased CO₂ showed a large spread, with the difference related to the initial state and the fate of the AMOC. The differences were especially pronounced for wintertime where the simulations starting with low AMOC gave higher arctic temperature and precipitation changes (approx. 30–40% increase in change during wintertime). The increased warming in the low initial AMOC state simulations seems related to the additive effect of a small reduction in the AMOC, which maintains the oceanic energy transport into the Arctic and the warming due to increased CO₂.

The results emphasize the role of the initial state and fate of the AMOC in modelled arctic response to increased greenhouse gases, and might provide helpful in determining the uncertainties in climate change simulations related to oceanic energy transport and the feedback of the changes in oceanic energy transport on the atmospheric energy transport.

 Bjerknes Centre for Climate Research, University of Bergen, Allegaten 70, Bergen, 5007, Norway, Phone +475-558-2693, Fax +475-558-9883, asgeir.sorteberg@gfi.uib.no

- 2. Geophysical Institute, University of Bergen, Allegaten 70, Bergen, 5007, Norway, Phone +475-558-2691, Fax +475-558-9883
- Geophysical Institute, University of Bergen, Allegaten 70, Bergen, 5007, Norway, nilsg@gfi.uib.no
- Nansen Environmental and Remote Sensing Center, Edvard Griegs vei 3, Bergen, 5059, Norway, Phone +475-520-5800, Fax +475-520-0050, helge.drange@nersc.no

Preliminary Studies of Regional Variability in Arctic Cloud Properties

Taneil Uttal NOAA/Environmental Technology Laboratory

At present, the only continuous measurements of arctic surface radiation, clouds, aerosols, and chemistry sufficient for detailed evaluation of interactive climate change processes in the lower atmosphere (0–15 km) are made in Barrow, Alaska. The Barrow facilities include the National Weather Service (with records from the 1920s), the NOAA/ CMDL Baseline Observatory (in operation since 1972), and the DOE ARM North Slope of Alaska (NSA) site (in operation since 1998). It is the intention of the Atmospheric Observatory Element of the NOAA/ SEARCH program to mirror the intensive Barrow atmospheric measurements, first in northeastern Canada and at some later date in central Siberia.

The Canadian and Siberian regions have been selected based on the principal hypothesis of the SEARCH program that arctic climate change is related to the Arctic Oscillation (AO). There have been observations of large-scale spatial co-variability among a number of climatic variables (surface temperatures, hydrological balances, cloud cover, winds) with the primary modes of the Arctic Oscillation. Analyses suggest that one of the most significant AO-related trends over the past fifty years is warming in Eastern Siberia and cooling in the northeastern Canadawestern Greenland region. The Barrow site appears to be in a region of lower variability with respect to the AO, thus additional measurements in the regions where AO-related variability is expected to be the most pronounced are desirable. It is expected that instruments will be deployed in either Resolute or Eureka, Canada beginning in 2004.

In this presentation, a brief summary is made of the planning and goals for this new Atmospheric Observatory. In addition, surface observations, model results, and satellite data are used to make a preliminary analysis of the long-term regional variability of cloud properties in Barrow, Alaska; Resolute, Canada; and Tiksi, Russia. While previous studies have largely focused on cloud fraction, results will also be presented for cloud properties such as optical depth and phase since these variables have been shown to have a more direct effect on cloud radiative properties from studies conducted with SHEBA data.

Cloud, Radiation, and Surface Properties Division, NOAA/Environmental Technology Laboratory, R/E/ET6, 325 Broadway, Boulder, CO 80305-3337, USA, Phone 303/497-6409, Taneil.Uttal@noaa.gov

Using AVHRR Satellite Data to Investigate the Possible Effects of Dimethylsulfide Fluxes from a Coccolithophore Bloom on Regional Cloud Characteristics Over the SE Bering Sea

Bernard A. Walter NorthWest Research Associates

Recent changes in the Bering Sea ecosystem have included large blooms of coccolithophores. Coccolithophores are known to produce significant quantities of dimethyl sulfide (DMS) which is released to the atmosphere. Atmospheric DMS oxidation products increase the number of cloud condensation nuclei (CCN), which can modify the droplet distributions in clouds, resulting in larger numbers of smaller-sized droplets and changes in cloud reflectivity, cloud lifetime, and precipitation frequency. Increased DMS concentrations over the Bering Sea thus could have a significant impact on the ecosystem through changes in the cloud cover and radiative fluxes.

We use the Cloud and Surface Parameter Retrieval (CASPR) software package (Key, 2002) to process five km AVHRR Polar Pathfinder (APP) data over the SE Bering Sea for the period April through October for the years 1993–2000 (covering pre- and postcoccolithophore bloom time periods). CASPR-derived variables include cloud and surface characteristics as well as short- and long-wave radiative fluxes at the surface and top of the atmosphere. Time series of variables obtained from CASPR including cloud effective droplet radius, channel 3 (3.7 mm) reflectance, cloud optical depth, columnar droplet concentration, and albedo will be presented.

Preliminary analysis of plots of the trend in cloud effective droplet radius, R_e , shows a decrease in the mean effective cloud droplet of 0.325 mm per year. The F-test showed that this trend is significant at the 95% confidence level. The trend starts at the beginning of the period being considered here, however, not in 1997 when the coccolithophore bloom began. The mean value of R_o for 1993–96 is 16.41 mm and that for

1997–2000 is 15.21 mm, a decrease of 7.3%. A similar decrease in R_e was also seen in clouds that had cloud top temperatures greater than 273 K (low-level liquid water clouds), but the decrease was not as large as that reported above. If our hypothesis is correct we would expect a decrease in R_e from the increased number of CCN due to the large flux of DMS from the coccolithophore bloom.

A positive trend in the channel 3 reflectance is also observed. The increase over the period is about 3% but the F-test showed that the trend was not significant. The trend, though, from 1995 to 2000, is highly significant and much larger. Future work will also include investigating the trends in the radiative fluxes.

NorthWest Research Associates, PO Box 3027, Bellevue, WA 98009, USA, Phone 425/644-9660, Fax 425/644-8422, walter@nwra.com

Development of Bias-Corrected Precipitation Database and Climatology for the Arctic Regions

Daqing Yang University of Alaska Fairbanks¹, Douglas L. Kane University of Alaska Fairbanks², David Legates University of Delaware³, Barry Goodison Environment Canada⁴

Precipitation is one of the key components in hydrological modeling and process studies. It is also the most important variable in global change analyses, as change of precipitation will have a major impact on hydrology, climate, and ecosystems. It has been recognized that significant (up to 100%) systematic errors (biases) exist in the gaugemeasured precipitation records, and these biases must be documented and corrected in order to obtain a compatible, accurate data set for large-scale hydrological and climatic investigations.

The climate of the high latitudes is characterized by low temperature, generally low precipitation, and high winds. Because of the special condition in the high latitudes, the biases in precipitation gauge observations are enhanced and need special attention. This proposed research will directly address the problem of biases of precipitation measurements in the high-latitude regions. This work is based on the extensive research experiments, particularly on the WMO Solid Precipitation Measurement Intercomparison Project. We have evaluated and defined the accuracy of precipitation measurements, and implement the consistent bias-correction methodologies for the high latitude-regions (Alaska, northern Canada, Siberia, northern Europe, Greenland, and the Arctic Ocean). The goal of this research is to develop an unbiased and compatible precipitation database (including grid products) and climatology for the pan-Arctic.

This research is particularly relevant to studies of climate change and fresh water cycling in arctic regions, such as SEARCH and Arctic-CHAMP. It will collaborate with ongoing national and international efforts and develop value-added products. The results of this study will improve our understanding of the spatial and temporal variability of precipitation and its contribution to the freshwater balance of the high-latitude land and ocean systems. They will also be useful to analyses of global climate change and validation of the GCM/RCM.

- 1. Water and Environmental Research Center, University of Alaska Fairbanks, 457 Duckering Building, Fairbanks, AK 99775, USA, Phone 907/474-2468, Fax 907/474-7979, ffdy@uaf.edu
- 2. Water and Environmental Research Center, University of Alaska Fairbanks, 457 Duckering Building, Fairbanks, AK 99775, USA, Phone 907/474-7808, Fax 907/474-7979, ffdlk@uaf.edu
- Center for Climatic Research, University of Delaware, Department of Geography, Newark, DE 19716, USA, Phone 302/831-4920, Fax 302/831-6654, legates@UDel
- Meteorological Services of Canada, Environment Canada, 4905 Dufferin Street, Downsview, ON M3H 5T4, Canada, Phone 416/739-4345, Fax 416/739-5700, barry.goodison@ec.gc.ca

COASTAL PROCESSES: PRESENTATIONS

Missing Organic Carbon in the Coastal Kara Sea: Is Coastal Erosion a Significant Source?

Rainer M.W. Amon Texas A&M at Galveston¹, **Benedikt Meon** Alfred Wegener Institute for Polar and Marine Research²

Studies of growth and respiration of heterotrophic bacteria in the southern Kara Sea have revealed depthintegrated carbon demand values barely matched by primary production. At the same time we found that the riverine dissolved organic matter is largely refractory to bacterial uptake, making only a minor contribution to the bacterial carbon demand. Due to the extreme seasonality of river discharge and our limited understanding of biological processes in the area it is not possible to come up with reliable carbon budgets. One of the missing pieces of information is the amount and character of particulate and dissolved organic carbon introduced to the system by coastal erosion. Organic matter trapped in permafrost is expected to be bioavailable and could contribute a significant amount of labile dissolved organic carbon to the Kara Sea system during the summer season. A focused study looking at the chemical composition and bioavailability of dissolved and particulate organic matter trapped along the coast would evaluate the fate of eroded materials in coastal arctic systems.

- 1. Marine Science, Texas A&M at Galveston, 5007 Avenue U, Galveston, TX 77551, USA, Phone 409/740-4719, Fax 409/740-4787, amonr@tamug.edu
- 2. Biological Oceanography, Alfred Wegener Institute for Polar and Marine Research, Columbusstrasse, Bremerhaven, 27515, Germany, Phone +49-471-483-1146, bmeon@awi-bremerhaven.de

Storm Patterns in the Circumpolar Coastal Regime Derived from Observational Data, 1950–2000

David E. Atkinson Bedford Institute of Oceanography¹, **Steven M. Solomon** Bedford Institute of Oceanography²

The surface wind field climatology is an important component of many physical processes at the coastal margins, including wave and sea ice regimes. Knowing potential wind speed maxima and associated typical directions is a first stage in understanding and planning for contingency. Typically, the largest and most damaging winds are associated with storm events. We present results from analyses of fifty years of storm events extracted from wind speed data based on four-times-daily observational sources gathered by weather stations situated in the circumpolar coastal regions. Analysis is broken down into seven regional sectors as defined by the Arctic Coastal Dynamics (ACD) project steering committee.

General storminess patterns indicate winter intensities are greater than those in summer, in terms of wind speeds, event durations, and event counts. These general patterns exhibit regional variability. Delineation of trends in storm event variables is difficult because of the low signal-to-noise ratio inherent when the number of events per year is small yet highly variable from year to year. Such trends or patterns as are evident will be reviewed.

- Bedford Institute of Oceanography, Geological Survey of Canada (Atlantic), 1 Challenger Drive, PO Box 1006, Dartmouth, NS B2Y 4A2, Canada, Phone 902/426-0652, Fax 902/426-4104, datkinso@nrcan.gc.ca
- Geological Survey of Canada (Atlantic), Bedford Institute of Oceanography, PO Box 1006, Dartmouth, NS B2Y 4A2, Canada, Phone 902/426-8911, Fax 902/426-4104, solomon@agc.bio.ns.ca

Land-Shelf Interactions: An Update on Science Planning for Arctic Nearshore and Coastal Zone Research

Lee W. Cooper University of Tennessee

The Land-Shelf Interactions (LSI) science plan was developed with broad research community involvement over a three-year period with the goal of formally identifying critical research topics in arctic coastal regions (both nearshore and onshore) that need to be addressed in order to predict and respond to environmental change that is, or will be, significantly impacting human and biological communities. This science planning effort, sponsored by the National Science Foundation's Arctic System Science (ARCSS) program, has been largely completed, following a series of open workshops, on-line forums, comments on draft iterations of the science plan, and a collective editorial process that generated a "virtual" science plan that is available at http://arctic.bio.utk.edu/ RAISE/index.html.

Among the key research topics that have been identified as needing emphasis are such unresolved issues as the impacts of dynamic changes on arctic coasts, including erosion, and the intermediate and ultimate fates of biogeochemical constituents provided to the coastal zone by rivers and as a result of shoreline retreat. The human dimensions of environmental change have also been recognized as having importance, including changes in subsistence gathering activities that are likely with changes in climate, sea ice regimes, and biological communities.

Within the context of SEARCH and its programmatic ties to internationally coordinated research efforts, the LSI initiative has incorporated international information sharing and coordination. LSI is an outgrowth of the Russian-American Initiative for Land-Shelf Environments (RAISE) research framework, which is the only bi-national science program jointly supported by both the U.S. National Science Foundation (NSF) and the Russian Foundation for Basic Research. Information about the potential research topics that could be supported through LSI and linked to internationally coordinated efforts have also been shared with research programs such as Land-Ocean Interactions in the Russian Arctic (LOIRA) and Arctic Coastal Dynamics (ACD), as well as international coordinating groups such as the International Arctic Science Committee (IASC) through its International Science Initiative in the Russian Arctic (ISIRA) and the International Geosphere-Biosphere Programme (IGBP) through its Land-Ocean Interactions in the Coastal Zone (LOICZ) program.

Following presentations at ARCSS Committee meetings in October 2002 and March 2003, the LSI science priorities are being formally considered as components of a new science announcement of opportunity that is expected to be recommended to the Office of Polar Programs at NSF by the ARCSS Committee.

Ecology and Evolutionary Biology, University of Tennessee, 10515 Research Drive, Suite 100, Knoxville, TN 37932, USA, Phone 865/974-2990, Fax 865/974-7896, Icooper1@utk.edu

International Polar Year 2007– 08: The Coastal Component

Sheldon Drobot National Academy of Sciences¹, **Chris Elfring** National Academy of Sciences²

The year 2007–08 will mark the 125th anniversary of the First International Polar Year (1882-83), the 75th anniversary of the Second Polar Year (1932-33), and the 50th anniversary of the International Geophysical Year (1957–58). The IPYs and IGY were important initiatives that resulted in significant new insights into global processes and led to decades of invaluable polar research. But in spite of the substantial effort in polar exploration and research over the years, both by individual nations and through international programs, the relative inaccessibility and challenging environment have left these regions less explored and studied than other key regions of the planet. Earth system processes in the polar region remain significantly less understood relative to our understanding of processes in other, more accessible regions.

Planning is underway to hold an International Polar Year (IPY) in 2007-08. It is envisioned as an intense program of internationally coordinated polar observations, exploration, and analysis, with strong education and outreach components. To be successful, IPY should be visionary and more than a continuation of present efforts (although current and planned efforts and enabling technologies should be part of what is done). It must address both the Arctic and Antarctic, and look for linkages between the regions. It must be multi-disciplinary, including study of human dimensions, and truly international. Ideally, IPY will provide both specific short-term outcomes and lay a foundation for longer-term commitments. If done well, IPY could attract and develop a new generation of polar scientists.

The International Council on Science (ICSU) has endorsed the IPY concept and has encouraged nations to determine their priorities. An ICSU Planning Group is preparing a draft science plan for distribution in February 2004. Thus this is an important time for the science community to articulate its interests. This presentation will outline current ideas for the next IPY, with a specific emphasis on projects related to the coast. The objective is to inform participants of current plans and gather input on other ideas and programs that could be integrated into the next IPY.

- 1. Polar Research Board, National Academy of Sciences, 500 5th Street NW, Washington, D.C. 20001, USA, Phone 202/334-1942, Fax 202/334-1477, sdrobot@nas.edu
- 2. Polar Research Board, National Academy of Sciences, 500 5th Street NW , Washington, D.C. 20001, USA, Phone 202/334-3479, Fax 202/334-1477, celfring@nas. edu

The Role of Sea Ice in Arctic Coastal Dynamics and Nearshore Processes

Hajo Eicken University of Alaska
Fairbanks¹, Jerry Brown International
Permafrost Association², Lee W.
Cooper University of Tennessee³,
Thomas C. Grenfell University of
Washington⁴, Kenneth M. Hinkel
University of Cincinnati⁵, Andrew
Mahoney University of Alaska
Fairbanks⁶, James A. Maslanik
University of Colorado⁷, Donald K.
Perovich Cold Regions Research and
Engineering Laboratory⁸, Craig E.
Tweedie Michigan State University⁹

The arctic coastal zone is strongly affected by climate variability and environmental change, with important consequences for marine and terrestrial ecology, coastal infrastructure, and transfer of dissolved and particulate matter from the terrestrial permafrost regime into the marine system. Sea ice plays a key role in mediating and amplifying such environmental changes in the coastal regions. Relevant processes include but are not limited to 1) increased coastline exposure to wave action during summer and fall storms with a receding ice edge, 2) sea-ice entrainment and export of sediments in shallow water environments, 3) direct interaction between sea ice and the seafloor and coastline through gouging and ice push events, 4) impacts of bottom freezing on heat transfer into and out of the submarine permafrost layer, 5) larger-scale land-ocean heat and moisture exchange. While the importance of these processes is generally acknowledged, it is currently not at all clear how they quantitatively impact coastal dynamics and nearshore processes, either individually or in concert.

Here, we report on ongoing studies in northern Alaska that are of relevance in this context and could help in developing and refining future research on the role of sea ice for coastal and nearshore processes. On the regional scale, the northward retreat of the summer minimum ice edge in the Chukchi and Beaufort Seas and the lengthening of the open water season during the past decade have had a substantial impact on coastal processes, ranging from increased wave heights and exposure, to fall storms, to impacts on seabird colonies. These processes play an important role in the evolution of coastal lagoons such as Elson Lagoon at Barrow, which has experienced rapid coastal retreat on the order of 0.5 to 2.5 m/yr. Changes in the open-water season are correlated with variations in the large-scale atmospheric circulation patterns (e.g., as expressed in the AO index). In the coastal zone, however, sea ice changes are more complex and their impact on coastal processes is more difficult to evaluate. Analysis of satellite imagery and onshore studies at Barrow, Alaska, indicates that in addition to changes in the length of the ice season, intraannual variability in the stability and morphology of the fast-ice cover has substantially increased. In recent years, apart from a thinning of the ice cover, winter and spring landfast ice break-out events have increased, with substantial impacts on ocean-land heat transfer and local subsistence activities. Changes in sea ice cover are also impacting subsistence hunting activities in Bering Strait communities. Observations of substantial entrainment and export of sediment by sea ice further raise the question of whether icemediated removal of fine-grained sediments from the shallow shelf may be increasing in importance. For example, comparatively large inventories of ¹³⁷cesium, a bomb-fallout radionuclide associated with fine clay particles, and deposited over the past half-century on the continental shelf, are present in slope, submarine canyon, and deep basin sediments close to the continental slope. Changes in sea ice regimes are likely to have other consequences on biogeochemical cycling of biologically important materials in surface arctic waters, affecting productivity and the rates of transfer.

The characteristic time scales of these processes vary from days to decades, resulting in a complex response of this coupled coastal system to changes in the forcing. We will discuss how activities under the umbrella of SEARCH and other international projects could help in unraveling this puzzle.

- Geophysical Institute, University of Alaska Fairbanks, PO Box 757320, 903 Koyokuk Drive, Fairbanks, AK 99775, USA, Phone 907/474-7280, Fax 907/474-7290, hajo.eicken@gi.alaska.edu
- International Permafrost Association, PO Box 7, Woods Hole, MA 02543, USA, Phone 508/457-4982, Fax 508/457-4982, jerrybrown@igc.apc.org

- Department of Ecology and Evolutionary Biology, University of Tennessee, 10515 Research Drive, Suite 100, Knoxville, TN 37932, USA, Phone 865/974-2990, Fax 865/974-7896, Icooper1@utk.edu
- Department of Atmospheric Sciences, University of Washington, Box 351640, Seattle, WA 98135, USA, Phone 206/543-9411, Fax 206/543-0308, tcg@atmos.washington.edu
- 5. Department of Geography, University of Cincinnati, ML 131, Cincinnati, OH 45221, USA, Phone 513/556-3421, Fax 513/556-3370, kenneth.hinkel@uc.edu
- Geophysical Institute, University of Alaska Fairbanks, PO Box 757320, Fairbanks, AK 99775, USA, Phone 907/474-5648, Fax 907/474-7290, mahoney@gi.alaska.edu
- Cooperative Institute for Research in Environmental Sciences, University of Colorado, Campus Box 431 CCAR, Boulder, CO 80309, USA, Phone 303/492-8974, Fax 303/492-2825, james.maslanik@colorado.edu
- Cold Regions Research and Engineering Laboratory, 72 Lyme Road, Hanover, NH 03775, USA, Phone 603/646-4255, Fax 603/646-4644, perovich@crrel.usace.army.mil
- 9. Department of Botany and Plant Physiology, Michigan State University, 224 North Kedzie Hall, East Lansing, MI 48824, USA, Phone 517/355-1284, Fax 517/432-2150, tweedie@msu.edu

Coastal Erosion Along the Alaskan Beaufort Sea Coast and Regional Estimates of Carbon Yields

Torre Jorgenson ABR, Inc.¹, **Jerry Brown** International Permafrost Association²

The Arctic Coastal Dynamics program has established a methodology for estimating organic and sediment fluxes from coastal erosion of the circum-arctic seas. Rapid erosion of ice-rich permafrost is a major contributor to these fluxes. A regional classification of shoreline segments along the Alaskan Beaufort Sea Coast was developed as the basis for regional quantification of coastal morphology, lithology, and sediment characteristics.

We delineated forty-eight segments along the coast using the 1:250,000-scale World Vector Shoreline, which totaled 1,957 km of mainland coast and 1,334 km of spits and islands. We differentiated the mainland coasts into five broad classes: exposed bluffs (12 segments, 313 km), bays and inlets (6 segments, 235 km), lagoons with barrier islands (13 segments, 546 km), tapped basins (3 segments, 171 km), and deltas (14 segments, 691 km). Sediments of most segments are silts and sands, and uncommonly, gravel. Bank heights generally are 2-4 m high for most erosional areas and <1 m in depositional areas such as deltas. Mean annual erosion rates (MAER) by coastline type varied from 0.7 m/yr (maximum 10.4 m/yr at Elson Lagoon) for lagoons to 2.4 m/yr for segments along exposed bluffs (maximum 16.7 m/yr at Cape Halkett North Coast).

When considering dominant soil texture, MAER was much higher in silty soils (3.2/yr) than in sandy (1.2 m/yr) to gravelly (-0.3 m/yr) soils. Soil organic carbon stocks along eroding shorelines (excluding deltas) are estimated to range from 50 to 159 kg C/m² of bank surface down to the water line. When accounting for segregated and wedge ice, the mean annual carbon flux for eroding shorelines (1,265 km in 34 segments) is highly variable, ranging from 16 to 818 Mg (metric tons) C/km of shoreline. We assume carbon flux away from deltas is negligible because

they are mainly depositional environments. Across the entire Alaskan Beaufort Sea coast, mean annual carbon input from eroding shorelines is estimated to be 149 Mg C/km of shoreline and total 1.7×10^5 Mg C/yr. Mean annual mineral input from eroding shorelines (deltas excluded) is estimated to be 2,743 Mg/km of shoreline and total 3.1×10^6 Mg/yr.

- 1. ABR, Inc., PO Box 80410, Fairbanks, AK 99708, USA, Phone 907/455-6777, Fax 907/455-6781, tjorgenson@abrinc.com
- International Permafrost Association, Woods Hole, MA 02543, USA, jerrybrown@igc.org

Arctic Coastal Dynamics (ACD)—Status Report

Volker Rachold Alfred Wegener Institute for Polar and Marine Research

Coastal dynamics directly reflecting the complicated land-ocean interactions play an important role in the balance of sediments, organic carbon, and nutrients in the Arctic Basin. Recent studies indicate that sediment input to the arctic shelves resulting from erosion of ice-rich, permafrost-dominated coasts may be equal to or greater than input from rivers. Thus, the understanding and quantification of coastal processes is critical for interpreting the geological history of the arctic shelves. The predictions of future behavior of these coasts in response to climatic and sea level changes is an important issue because most of the human activity that occurs at high latitudes concentrates on the arctic coastlines.

Arctic Coastal Dynamics (ACD) is a multidisciplinary, multi-national project of the International Arctic Science Committee (IASC) and the International Permafrost Association (IPA). Its overall objective is to improve our understanding of circum-arctic coastal dynamics as a function of environmental forcing, coastal geology and cryology, and morphodynamic behavior. In particular, ACD aims to:

- establish the rates and magnitudes of erosion and accumulation of arctic coasts;
- develop a network of long-term monitoring sites;
- identify and undertake focused research on critical processes;
- estimate the amount of sediments and organic carbon derived from coastal erosion;
- refine and apply an arctic coastal classification (includes ground ice, permafrost, geology etc.) in digital form (GIS format);
- extract and utilize existing information on relevant environmental forcing parameters (e.g. wind speed, sea level, fetch, sea ice etc.);
- produce a series of thematic and derived maps (e.g., coastal classification, ground ice, sensitivity etc.);
- develop empirical models to assess the sensitivity of arctic coasts to environmental variability and human impacts.

At the present state, emphasis is on developing a reliable circum-arctic estimate of sediment and organic carbon input from coastal erosion to the inner shelf, which involves classifying and segmenting the entire circum-arctic coastline into common elements based primarily on morphology, ground-ice composition, and erosion rates. During the third IASC-sponsored ACD workshop, held in Oslo, Norway, on 2-5 Dec. 2002, regional working groups continued previous efforts for their sectors, and the final version of the segmentation and classification will be available at the next ACD workshop to be organized in St. Petersburg, Russia, in November 2003. Additionally, representative photographs of coastal sites for each sector for inclusion in a coastal photo library available at the ACD web site (http://www.awi-potsdam. de/www-pot/geo/acd.html) were selected during the Oslo meeting. Finally, two circum-arctic working groups focused on GIS development and extraction and presentation of environmental data, respectively.

Alfred Wegener Institute for Polar and Marine Research, Research Unit Potsdam, Telegrafenberg A43, Potsdam, D-14473, Germany, Phone +49-331-288-2174, Fax +49-331-288-2137, vrachold@awi-potsdam.de

Stable Carbon Isotopes in Sediments of the East Siberian Sea: Connection with the Long-Term Water Mass Transport

Igor P. Semiletov University Alaska Fairbanks¹, **Oleg V. Dudarev** Pacific Oceanological Institute², **Kyung-Hoon Shin** Seoul University³, **Nori Tanaka** International Arctic Research Center⁴

The Arctic Ocean accounts for 20% of the world's continental shelves. The amount of terrestrial organic carbon stored in the wide circum-arctic shelf and slope areas is certainly of importance for calculation of organic carbon budgets on a global scale (Aagaard et al., 1999; Codispoti et al., 1990; Gobeil et al., 2001; Macdonald et al., 1998). More than 90% of all organic carbon burial occurs in sediment deposition on deltas, continental shelves, and upper continental slopes (Hedges et al., 1999), and the significant portion of organic carbon withdrawal occurs over the Siberian shelf (Bauch et al., 2000, Fahl and Stein, 1999).

The arctic coastal zone plays a significant role in the regional budget of carbon transport, accumulation, transformation, and seaward export. Hydrochemical anomalies obtained over the shallow Siberian shelves demonstrate a significant role of coastal erosion in the formation of the biogeochemical regime in the arctic seas (Semiletov, 1999) that could affect a hydrochemical regime of the surface and halocline waters over the Arctic Basin.

Determining the magnitude of particulate and dissolved fluxes of old organic carbon and other terrestrial material from land is critical to constraining a range of issues in the arctic shelf-basin system, including carbon cycling, the health of the ecosystem, and interpretation of sediment records. Most of the eroded terrestrial organic matter accumulates in coastal zones; however, significant amounts of this material are transported farther offshore by different processes, such as sea ice, ocean currents, and turbidity currents. The role of the coastal zone in transport and fate of terrestrial organic carbon has not been discussed sufficiently. In this report we present new data about the distribution of organic carbon (¹³C) and nitrogen (¹⁵N) isotope ratios, OC/N, mineralogy, and size distribution of the surface sediment in the most unexplored area of the Arctic Ocean: the East Siberian Sea, the widest and most shallow shelf in the World Ocean.

- 1. International Arctic Research Center, University Alaska Fairbanks, 930 Koyukuk Drive, PO Box 757335, Fairbanks, AK 99775, USA, Phone 907/474-6286, Fax 907/474-2643, igorsm@iarc.uaf.edu
- 2. Lab of Geochemistry in Polar Regions, Pacific Oceanological Institute, 43 Baltic Street, Vladivostok, 690041, Russia, Phone +74-23-231-2342, arctic@online.marine.su
- 3. Geochemical Department, Seoul University, Seoul, South Korea, shinkh@iarc.uaf.edu
- Frontier Research System for Global Change, International Arctic Research Center, PO Box 757335, Fairbanks, AK 99775, USA, norit@iarc.uaf.edu

Coastal Processes and Climate Change Along the Canadian Beaufort Sea

Steven M. Solomon Natural Resources Canada¹, **Gavin Manson** Natural Resources Canada²

Coastal processes occur at the interface between ocean, atmosphere, and land. Oceanographic forcing in the form of waves, currents, and water levels interacts with seabed and terrestrial materials, modifying coastal morphology. Winds drive the waves and water levels, whereas air temperatures affect the cryological conditions both on land and in the sea. Coastal processes occurring at high latitudes differ fundamentally from those at temperate latitudes because of the presence of ice (both ground ice and sea ice) and permafrost. Sea ice mediates the interaction between atmosphere and ocean, affecting wave generation and storm surges and impacts nearshore sediment transport and coastal permafrost stability. The presence of ground ice and permafrost control the initial strength of coastal materials and ice content affects the nearshore sediment budget and local morphological conditions.

Over the past ten years, coastal research in the Canadian Beaufort Sea has focused on improving our understanding of the relations between the unique aspects of high-latitude environmental forcing and coastal impacts. Coastal processes in the region tend to be storm-dominated and occur during the short open-water season. Analysis of coastal meteorological and sea ice records have identified a high degree of inter-annual variability, but no apparent trends in storminess or open-water-season sea ice extent. However, there is an indication that open-water extent just prior to freezeup is increasing. Tide gauge records indicate that relative sea level is rising at rates of up to 3.5 mm per year as a result of the combination of subsidence and eustatic sea level rise. The relative importance of the former is critical in order to estimate impacts resulting from predicted acceleration of the latter. Co-located tide gauges and global positioning systems have been installed in several locations in the Canadian Arctic in order to determine absolute rates of sea level change, by direct measurement of vertical

motion and relative sea level.

Coastal change rates have been measured using a combination of ground surveys, marine surveys, and remote sensing methods. Mechanisms of subaerial coastal change (e.g., retrogressive thaw failure and thermal notching) affect retreat rate measurements by causing lag effects between storm events and removal of erosion products. The coastal change rates show a high degree of both temporal and spatial variability with differences of more than an order of magnitude in successive years and between adjacent coastal reaches. To date, no trends in rates of change have been observed. It is noteworthy that rates of coastal change do not appear to be substantially affected by sea ice conditions. This is because wind-generated waves and storm surges are limited as much or more by local morphological conditions (e.g., water depth and coastline shape and exposure) than by fetch limitations imposed by sea ice. Therefore, predicted changes in sea ice extent are likely to be less important than changes in the length of the open-water season. Extension of the open-water season into the fall will increase the probability of occurrence of highmagnitude storm events when the coast is vulnerable. Ground ice content is a locally important determinant of coastal change rates, especially where sediment supplies are already limited and ground ice is close to or below mean sea level.

- Geological Survey of Canada, Natural Resources Canada, PO Box 1006, Dartmouth, Nova Scotia B2Y 4A2, Canada, Phone 902/426-8911, Fax 902/426-4104, ssolomon@nrcan.gc.ca
- Geological Survey of Canada, Natural Resources Canada, PO Box 1006, Dartmouth, Nova Scotia, B2Y 4A2, Canada, Phone 902/426-3144, Fax 902/426-4104, gmanson@nrcan.gc.ca

Coastal Erosion and Nutrient Balance of the Arctic

Vladimir S. Stolbovoi International Institute for Applied Systems Analysis,

Siberian Russia belongs mainly to the Arctic Basin. Natural processes, including alterations in climate and vegetation disturbances, drive the environmental changes in this huge area. This territory is sparsely populated and sporadically used for mining minerals, oil, and gas. Most of the territory has a mean annual temperature that is below 4–6° C, which coincides with the zone of sporadic and continuous permafrost. In spite of the projected warming in the future, climate conditions in the region remain too severe for agriculture, and current land use is not expected to change.

Climate warming is thought to affect the permafrost and stimulate thermal abrasion of the coastal zone. It is reported that on a global average nearly 85% of marine organic carbon (C) originates from the photosynthetic activity of phytoplankton; the remaining 15% comes from the land (Artemyev, 1996). A lot of observations have been done on the riverine discharge in Russia (Vinogradov et al., 1998; Romankevitch and Vetrov, 2001). The latest investigations have found that due to intensive thermal abrasion, coastal sediment input into the Arctic is larger than globally observed and even exceeds that of rivers (MacDonald et al., 1998; Rachold et al., 2000). These observations contribute to understanding the marine biology of Russia's arctic seas, e.g., relatively low biological activity and limited fish resources. However, to assess the effect of thermal abrasion a better knowledge of the biogeochemical land-ocean interactions and coastal environment is needed.

The overall goal of the study is to describe the biogeochemical cycle of the coastal ecosystems along the Eurasian coastline and to estimate the possible nutrient flux in the Arctic from coastal erosion. The study is mainly based on data from the CD-ROM "Land Resources of Russia" (Stolbovoi and McCallum, 2002). Among numerous land characteristics the latter contains spatially explicit databases on soils and their chemical composition, vegetation, and C content in the phytomass fractions. Data on the nitrogen content in vegetation and hydrochemistry of river transport is derived from a literature search.

The length of Russia's segment of the arctic coastline is approximately 40,000 km. Various subzones of the tundra dominate along this line, e.g., polar (13%), arctic (24%), northern (14%), and southern (16%). However, bogs (6%), northern taiga (5%), and halophytic meadows (3%) are insignificant. The C density in phytomass of the coastal ecosystems varies from 0.65 kg m⁻² (average for the tundra) to 1.87 kg m⁻² (average for forest tundra and northern taiga). The most widespread soils (30%) are histosols (international FAO nomenclature) with shallow peat (about 0.3-0.5 m), and histosols with deep peat (more than 0.5 m) occupy about 6% of the coastal zone. Histic gleysols represent about 30% of the zone, whereas coarse textured podzols (15%), and histic fluvisols (10%) play a minor role. The share of calcaric soil units is considerably less than 1%. The effective soil depth is about 0.5 m and is limited by shallow groundwater, hard rock, and permafrost. The average organic C density for topsoil (0.3 m) of the tundra biome is about 12 kg m⁻²; the forest-tundra and northern taiga comprise about 13 kg m⁻² (Stolbovoi, 2002). The concentration of organic C in the topsoil of the coastal zone is much higher due to the dominance of histosols (21 kg m^2) and gleysols (18 kg m^2) . The organic content in the topsoil of excessively drained podzols is 6.7 kg m⁻². The formation of the histic horizon in the coastal zone soil is caused by cold climate, waterlogging, deteriorated decomposition rate and the quality of vegetation residues in recalcitrant compounds (moss, lichen, vascular plants, etc.). The total ecosystem C content (soil depth 0.5 m) in the coastal zone is approximately 10-12 kg m⁻² for welldrained and 35-40 kg m⁻² for poorly drained sites. The segments along the coastline have very different soilvegetation associations depending on the height above sea level, texture and mineralogy of parent materials, depth to ground water, permafrost, etc.

The littoral deposits contain some 3.8 million tons (about 1%) of organic and 4–5 million tons (about 1.5%) of inorganic C. These concentrations of C do not match the above-mentioned organic C pools of the coastal ecosystems that are subjected to degradation. Clearly, processes of coastal sea erosion are different from that of the terrain due to the excessive amount of water. The latter causes the separation of C substances on heavy and light weighted fractions. The heavy weighted fraction tends to deposit in the littoral zone, which comprises mainly minerals, including carbonates relatively accumulated in the sediments and some organo-mineral compounds. The latter are not common for permafrost-affected soils with a limited humification rate. This explains the relatively low concentration of organic C in the sediments. The light weighted fraction contains vegetation fresh tissues, raw undecomposed residues, peat, etc., and floats on the surface of the sea. This fraction comprises up to 99% of the C pool of coastal ecosystems and is transported out of the coastal zone.

The contribution of shore abrasion to the organic C flux from the Eurasian continent to the Arctic Basin comprises about 20-25% (4-5 x 106 t a⁻¹) of river transport (about 23 x 106 t a⁻¹, Vinogradov et al., 1999). These data illustrate a relatively higher contribution of the coastal zone to the C balance of the Arctic. However, this role would be considerably more significant if the transport of the other essential nutrients was considered. As noted above, the materials delivered by coastal erosion consist mostly of the products of destruction of terrestrial ecosystems of the onshore zone, e.g., living vegetation and its dead residues, underdercomposed peat, soil humus, etc. These products are highly biologically active. For example, the concentration of nitrogen in organic matter transported by rivers is 2-3 times less than that of soil organic horizons and vegetation. Taking this difference into account, we estimate that by contributing about 20-25% of C of the riverine discharge, the coastal erosion supplies nearly half of the organic nitrogen. Clearly, degradation of the huge amount of low molecular weighted fresh and undecomposed organic matter derived by coastal erosion requires a considerable amount of oxygen and seriously affects nutrient budgets by releasing dissolved ions of nitrogen and phosphorus. The input of undecomposed substances supports formation of anoxic water within the estuarine zone in which the bacterial activity and chemical processes drastically modify the speciation of some nutrients. All of the above-mentioned play a principal role in ocean biogeochemistry and biology, which is poorly understood at present.

Conclusions: 1) climate change is expected to accelerate the thermal abrasion of the Russian arctic coast and will increase the transportation of vegetation residues and underdecomposed organic matter of soils with a high nutrient content; 2) the scenario is that an intensification of the supply of undecomposed organic matter might increase the extent of anoxic water and deplete the biological activity in the ocean; and 3) the dynamics of the coast and associated ecosystems should be better understood so as to assess the magnitude of a possible change in the Arctic.

References:

- Artemyev, V.E. (1996). Geochemistry of organic matter in river-sea systems, Kluver Academic Publishers, Dordrecht, the Netherlands, 204.
- MacDonald, R.W., S.M. Solomon, R.E. Cranston, N.E. Welch, M.B. Yunker, C. Gobiel (1998). A sediment and organic carbon budget for the Canadian Beaufort Shelf. *Mar. Geol.* 144, 255-273.
- Rachold, V., M. Grigoriev, F. Are, S. Solomon, E. Reimnitz, H. Kassens, M. Antonov (2000). Coastal erosion vs. riverine sediment discharge in the Arctic Shelf seas. *Int. J. Earth Sciences* 89, 450-460.
- Romankevitch, E.A. and A.A., Vetrov (2001). *Cycle of Carbon in the Russian Arctic Seas.* Nauka, Moscow, 302 (in Russian).
- Stolbovoi, V. (2002). Carbon in Russian soils. *Climatic Change*. 55, Issue 1-2, Kluver Academic Publishers, the Netherlands, 131-156.
- Stolbovoi V. and I. McCallum (2002). *CD-ROM "Land Resources of Russia,"* International Institute for Applied Systems Analysis and the Russian Academy of Science, Laxenburg, Austria. Available at: http://www.iiasa.ac.at/Research/FOR/.
- Vinogradov, M.E., E.A. Romankevitch, A.A Vetrov, V.I. Vedernikov (1998). Carbon cycle in the arctic seas of Russia. *Carbon turnover on Russia territory* (ed. G.A. Zavarzin), Moscow branch of SSRC WGD Ministry of Education of Russia, (in Russian).

Forestry Project, International Institute for Applied Systems Analysis, Schlossplatz 1, A-2363 Laxenburg, Austria, Phone +43 2236 807 534, Fax +43 2236 807 599, stolbov@iiasa.ac.at

COASTAL PROCESSES: POSTERS

Hydrological and Morphological Processes in the Arctic River Deltas: The Yana and Indigirka Rivers, Russia

Dmitry Babich Moscow State University¹, **Vladislav Korotaev** Moscow State University²

Comprehensive analysis of hydrological regime and hydromorphological processes of the Lower Yana and Indigirka Rivers as well as their features in the far northern environment are described. Channel processes, conditions of forming and transformation of water runoff and sediment load in the subdelta section, their distribution amidst delta channels, processes of delta development, and penetration of sea water upstream river channels are the focus of the research. All results are based on long-term network observations and fieldwork. Problems concerning the ecological aspects of delta channel regulation and dredging of mouth bars are considered.

- Geographical Faculty, Moscow State University, 119992, Vorobiovy Gory, MSU, Moscow, Russia, Phone +7-095-939-5044, Fax +7-095-939-5044, dmbabich@mtu-net.ru
- 2. Laboratory of Fluvial and Channel Processes, Moscow State University, 119992 Vorobyovy, MSU, Moscow, Russia, Phone +7-095-939-5044, Fax +7-095-939-5044, river@river.geogr.msu.su

Contributions to Quaternary and Recent History of the Bering Sea Coast of Kamchatka, Russian Far East

Joanne Bourgeois University of Washington¹, Tatiana Pinegina Russian Academy of Sciences², Vera Ponomareva Russian Academy of Sciences³, Veronika Dirksen⁴, Natalia Zaretskaia Geological Institute⁵, Kevin Pedoja⁶

This cooperative interdisciplinary project is currently funded principally by NSF (EAR/INT), as well as by the Russian Foundation for Basic Research. Funded objectives include 1) Holocene volcanic history (tephra stratigraphy) of northern Kamchatka, both on its own scientific merit, and also as a tool for dating and correlation in other aspects of the project; 2) Holocene paleoseismology of eastern Kamchatka, especially history of earthquakes and tsunamis in this region; 3) Quaternary shoreline and sea level history of Kamchatka, including progradation (beach ridge history) and erosion, subsidence, and uplift (terrace history). Auxiliary work (currently minimally funded) includes Holocene palynology and peat macrofossil studies, and diatom studies. Potential applications range from natural hazard analysis to archaeology.

The southern Bering Sea coast of Kamchatka is tectonically active (undergoing uplift and deformation) and lies at a major plate boundarythe northern terminus of the Kuril-Kamchatka subduction zone. Volcanic ash layers from the very active Kamchatka volcanic chain permit widespread correlation and age control for the Holocene. Kamchatka probably has the best established Holocene tephra stratigraphy in the world, and we are working on a database for these tephra. Our key study sites are coastal peats; in this part of Kamchatka, we have found coastal peats as old as about 8,000 years which preserve a record of land-level changes, vegetation history, volcanic eruptions, tsunamis, and storms. Our methods also include measuring and description of coastal profiles and environments, so we are documenting current conditions at many sites

along the Kamchatka Bering Sea coast. These surveys give us a baseline for reconstructing the past and for projecting future change.

- 1. Earth and Space Sciences, University of Washington, Box 351310, Seattle, WA 98195-1310, USA, Phone 206/685-2443, Fax 206/543-0489, jbourgeo@u.washington.edu
- 2. Institute of Volcanic Geology and Geochemistry, Far East Division, Russian Academy of Sciences, Petropavlovsk-Kamchatskiy, Russia
- 3. Institute of Volcanic Geology and Geochemistry, Far East Division, Russian Academy of Sciences, Petropavlovsk-Kamchatskiy, Russia
- 4. St. Petersburg, Russia
- 5. Geological Institute, Moscow, Russia
- 6. France

Toward a Holocene Sediment Budget of the Central Kara Sea Shelf

Klaus Dittmers Alfred Wegener Institute for Polar and Marine Research¹, **Frank Niessen** Alfred Wegener Institute for Polar and Marine Research², **Rüdiger Stein** Alfred Wegener Institute for Polar and Marine Research³

High-resolution acoustic data and several sediment gravity cores taken in the Ob and Yenisei estuaries and the central Kara Sea shelf allow us to balance the Holocene sediment budget of the central Kara Sea shelf and to reconstruct the sedimentary history. Cores were radiocarbon dated and linked to acoustic profiles using whole-core physical properties.

The Ob and Yenisei estuaries, with their sea water/freshwater mixing zone, act as major sediment sinks for fluvial-derived terrigeneous material in Holocene times. Most of the suspended and large amounts of dissolved matter precipitate in this zone termed "marginal filter." High thickness of Holocene sediments occurs between 72°N and 73°30'N where a distinct decrease in thickness is observed to the north. Two major acoustic units could be differentiated, separated by a prominent reflector interpreted as the base of the Holocene. High-resolution echosound data suggest a fluvial-dominated depositional environment for the early Holocene, displaying lateral accretion as point bars and vertical accreted overbank deposits in a fluvial channel-levee complex. During the early Holocene sea-level rise the marginal filter migrated progressively southward (upstream) to its present position, forming a typical high-stand system tract in acoustic images. Estuarine sedimentation in a sedimentary environment similar to today's, started at approximately 5 cal. kyrs. B.P. An estimated total of 14.3 * 1010 t and 9.2 * 1010 t of fine-grained brackishmarine sediments, in the Ob and Yenisei estuaries, respectively, were accumulated during Holocene times. This is only about 75% and about 50% of Ob and Yenisei estuarine sediment budgets, respectively, estimated by extrapolation of recent river runoff data

over the past 7,500 years. Filled paleoriver channels indicate active river incision in the southern part of the Kara Sea shelf prior to the Holocene.

New Parasound data obtained during the recent (2003) cruise of RV *Boris Petrov* and the interpretation of the existing data allow a first estimate of Holocene sediment volume deposited on the Kara Sea shelf.

- Paleoenvironment from Marine Sediments, Alfred Wegener Institute for Polar and Marine Research, Bremerhaven, D-27568, Germany, Phone +494-714-8311, kdittmers@awi-bremerhaven.de
- Geosystems Department, Alfred Wegener Institute for Polar and Marine Research, PO Box 120161, Bremerhaven, D-27515, Germany, Phone +49-471-4831-121, Fax +49-471-4831-214, fniessen@awi-bremerhaven.de
- Department of Marine Geology, Alfred Wegener Institute for Polar and Marine Research, Columbusstrasse, Bremerhaven, D-27568, Germany, Phone +49-471-4831-157, Fax +49-471-4831-158, rstein@awi-bremerhaven.de

Advection of Carbon on the Western Arctic Shelf: Implications for Benthic-Pelagic Coupling

Kenneth H. Dunton University of Texas at Austin

Our recent work addresses the linkages between benthic community structure and biomass in the western Arctic to associated physical and biological processes. Patterns in benthic biomass reveal distinguishing features that are related to the northward flow of organically rich waters that pass through the Bering Strait and then split, with part of the water flowing northwest to the East Siberian Sea and the other part moving northeast through Barrow Canyon and to the Beaufort Sea. Evidence for the importance of rich Bering Sea waters on the Arctic Shelf is provided by carbon and nitrogen stable isotope signatures to trace carbon advected onto adjacent shelves and as indicators of trophic links between pelagic and benthic components of the shelf and slope. Our preliminary d13C measurements of POM reveal that d¹³C values are 2–5 ‰ lower (more negative) in late summer compared to spring, especially over the shelf and basin. Based on these results and the isotopic values of ice algae, we estimate that ice algal carbon potentially contributes up to 25% of the POC pool over the Chukchi Shelf during the spring bloom.

Overall, benthic organisms become more ¹³C depleted between the Chukchi Sea and western Beaufort, while ¹⁵N ratios remain relatively constant. These data support the hypothesis that carbon advected northeastward along the Alaskan arctic coast is assimilated by benthic consumers, but its relative importance begins to decline east of Point Barrow. We plan to better define the significance of carbon advected northward onto adjacent arctic shelves through the additional collection of POM and zooplankton along the Chukchi and Beaufort Sea coasts in summer 2003.

Marine Science Institute, University of Texas at Austin, 750 Channel View Drive, Port Aransas, TX 78373, USA, Phone 361/749-6744, Fax 361/749-6777, dunton@utmsi.utexas.edu

Barrow Alaska: A Focal Point for Ice-Albedo-Transmission Feedback Studies of Arctic Sea Ice

Thomas C. Grenfell University of Washington¹, **Donald K. Perovich** ERDC-Cold Regions Research and Engineering Laboratory², **Hajo Eicken** University of Alaska Fairbanks³

As detailed in the SEARCH science plan, the arctic sea ice cover has measurably decreased in thickness, extent, and seasonal duration over the past two decades. This has culminated in record or near-record fluctuations in 1998 and again in 2002 followed by a further strong melt season in 2003. Of central importance in this context are seasonal changes and short-term variability in the state of the ice cover and their effect on the interaction of solar radiation with the ice and underlying ocean. Positive feedback processes associated with decreases in albedo and increasing transmissivity act to accelerate these changes. The rates of spring warming and summer melt as well as the length of the melt season are strongly influenced by the albedo, which in turn decreases as the melt season progresses. At the same time, increased transmission provides more energy to the upper oceanic mixed layer further increasing the potential for melting at the bottom of the ice. This ice-albedo-transmission feedback plays a central role in modulating the heat and mass balance of the arctic sea ice cover, and its effects are strongest at the ice margins where albedo contrasts are greatest. Along the coastal contact zone, the feedback processes are particularly complex due to interactions with the adjacent land surfaces. Indeed, this zone is where the summer melt is initiated and is a focal point where the feedbacks are amplified.

To understand and model the processes involved, it is necessary to determine how shortwave radiation is distributed within the ice-ocean system and how this distribution affects heat and mass balance. Analysis of this system is complicated by spatial and temporal inhomogeneity of the spring/summer ice cover, with surface conditions varying from deep snow to bare ice to melt ponds to open leads, and with ice thickness ranging from zero (open water) to ridges tens of meters thick, all within an area that is often less than one square km. Each of these categories has a different set of physical and optical properties. Treatment of the surface as a locally homogeneous medium with effective bulk optical properties represents a serious oversimplification that will significantly limit the predictive power of regional and large-scale climate and dynamics models. Understanding the evolution of melt ponds and the absorption and transmission of shortwave radiation by a heterogeneous ice cover have been identified as central problems but are among the least well understood processes involved. Since these are sub-grid scale processes with respect to GCM modeling, the most efficient approach to dealing with them is to carry out surface-based, process-oriented observations to determine the detailed spatial and temporal variability associated with the various surface types and develop appropriate models to apply this information on larger scales.

The coastal zone in the vicinity of Barrow, Alaska, is critically situated for studies of the processes described above. Results from a recently completed three-year observational study of heat and mass balance of the ice cover in conjunction with the interaction of solar radiation with the ice and adjacent tundra and lakes shows large lateral gradients in solar energy absorbed by the surface. This information is needed to make an accurate determination of partitioning of solar heating in this zone and provides the basis for icealbedo feedback modeling. We will describe some modifications that will be important for generalizing to conditions attendant to increases in the length of the melt season. We propose that this type of study be continued as part of the SEARCH program and that Barrow is an area ideally suited for these types of measurements. It offers a key scientific location in combination with superior logistics support and extensive opportunities for K-12 outreach and support of higher education.

- 1. Atmospheric Sciences, University of Washington, MS 351640, Seattle, WA 98195, USA, Phone 206/543-9411, Fax 206/543-0308, tcg@atmos.washington.edu
- ERDC-Cold Regions Research and Engineering Laboratory, 72 Lyme Road, Hanover, NH 03755, USA, Phone 603/646-4255, Fax 603/646-4644, perovich@crrel.usace.army.mil
- Geophysical Institute, University of Alaska Fairbanks, PO Box 757320, 903 Koyukuk Drive, Fairbanks, AK 99775-7320, USA, Phone 907/474-7280, Fax 907/474-7290, hajo.eicken@gi.alaska.edu

Geological and Geophysical Research into the Impact of Earthquakes on Prehistoric Coastal Occupation: the Mid-Holocene Occupation and Abandonment of the Tanginak Spring Site

Elizabeth Mahrt University of Washington¹, **Bretwood Higman** University of Washington², **Joseph MacGregor** University of Washington³, **Joanne Bourgeois** University of Washington⁴, **Ben Fitzhugh** University of Washington⁵

Student Poster

Since their earliest arrival, humans living on the tectonically active subarctic coastal margins of the northern Pacific have had to adapt to both gradual and rapid environmental changes. The research reported here documents the effects of dynamic geological processes on the settlement history of an ancient archaeological site on the Kodiak Archipelago, Alaska. The Tanginak Spring Site on Sitkalidak Island was occupied from 7,500 B.P. until it was permanently abandoned about 6,000 B.P. We conducted geological and geophysical analyses of the surrounding area in order to elucidate environmental conditions which existed during the occupation and abandonment of this site. Volcanic ash layers permit correlation amongst the archaeological and geological sites. Our investigations suggest that during the period of occupation the area was experiencing gradual sea level rise, followed by an earthquake with associated uplift and tsunami at the time of abandonment.

The Tanginak Spring site is situated on an 8-m-tall bench above a salt marsh protected from the ocean by a series of beach ridges. We examined beach-ridge history with ground-penetrating radar as well as with some trenching. Near the salt marsh are hills bounding small peat bogs at varying elevations recording tephra and peat accumulations since deglaciation. We excavated, described, and sampled multiple excavations in the salt-marsh and freshwater peats in order to reconstruct environmental history before, during, and after Tanginak site occupation. Evidence for abrupt sea-level change (uplift) at or near the end of occupation includes: peat overlying beach deposits; sharp peat facies changes, and tsunami deposits implying co-seismic deformation.

The geology near the Tanginak Spring Site provides a basis for understanding why this site was occupied and abandoned. During occupation, sea level rise prevented a lagoon below the site from infilling and also rendered locations closer to sea level vulnerable to erosion and storms. The earthquake, that we postulate marked the end of occupation, was probably exceptionally damaging and followed within minutes by a large tsunami. Uplift associated with this earthquake permanently drained the harboring lagoon and left the new shoreline far from the site, leading to abandonment of the location.

- 1. Earth and Space Science, University of Washington, Seattle, WA 98195, USA, Phone 206/534-6686, bmahrt@u.washington.edu
- Earth and Space Science, University of Washington, Seattle, WA 98195, USA, Phone 206/526-5389, hig314@u.washington.edu
- Earth and Space Science, University of Washington, Seattle, WA 98195, USA, joemac@u.washington.edu
- Earth and Space Science, University of Washington, Seattle, WA 98195, USA, Phone 206/543-0489, jbourgeo@u.washington.edu
- Anthropology, University of Washington, PO Box 353100, Seattle, WA 98195, USA, Phone 206/543-9604, Fax 206/543-3285, fitzhugh@u.washington.edu

Long-Term Changes in Landfast Ice and Its Contribution to Shelf Freshwater

Yanling Yu University of Washington¹, Harry L. Stern University of Washington², Mark Ortmeyer University of Washington³

Landfast ice plays a unique role in the land-upper ocean freshwater cycle. Formed in the shallow water along the arctic coasts, landfast ice can lock up a significant amount of freshwater from river discharge and ice melt, but most of this freshwater will be returned back to the shelves during summer melting. The freshwater stored in landfast ice is comparable to the total annual runoff of the four largest arctic rivers.

The growth and melt of fast ice displays a large interannual variability. Of climatic significance are the year-to-year changes in the storage and the timing of the released fresh water. Recent observations indicate some substantial changes in the arctic climate. These changes may affect the freshwater exchange between the land and the upper ocean, partly through altering the growth and melting patterns of landfast ice.

Under the Arctic Freshwater Initiative funded by NSF, this research examines the long-term changes in landfast ice and its contribution to the arctic freshwater budget. By modeling fast ice thickness and integrating these results with a twenty-six-year record of landfast ice extent observation, this study analyzes the basin-wide changes in landfast ice cover, including ice extent, growth/melt, and freshwater storage. To relate the results to the arctic climate variability, the changes in fast ice will be compared with different arctic climate variables.

- 1. Polar Science Center, Applied Physics Laboratory, University of Washington, 1013 NE 40th Street, Seattle, WA 98105-6698, USA, Phone 206/543-1254, Fax 206/616-3142, yanling@apl.washington.edu
- Polar Science Center, Applied Physics Laboratory, University of Washington, 1013 NE 40th Street, Seattle, WA 98105-6698, USA, Phone 206/543-7253, Fax 206/616-3142, harry@apl.washington.edu

 Polar Science Center, Applied Physics Laboratory, University of Washington, 1013 NE 40th Street, Seattle, WA 98105-6698, USA, Phone 206/543-1349, Fax 206/616-3142, morto@apl.washington.edu

SOCIAL FEEDBACKS: PRESENTATIONS

ArcticNet: The Integrated Natural/Health/Social Study of the Changing Coastal Canadian Arctic

Louis Fortier Université Laval¹, Martin Fortier Université Laval²

With funding starting in 2003, ArcticNet is a new Canadian Network of Centres of Excellence that will build synergy among existing arctic Centres of excellence in the natural, medical, and social sciences. The central objective of the Network is to translate our growing understanding of the changing Arctic into impact assessments, national policies, and adaptation strategies. The Network is built around the new Canadian research icebreaker that will help solve the present want of observations and data for the Canadian Arctic by providing Canadian oceanographers, terrestrial ecologists, geologists, epidemiologists and their international partners with unprecedented access to their study area. Over the next four years and beyond, ArcticNet will conduct Integrated Regional Impact Studies (IRIS) of the coastal marine Canadian high Arctic (Theme 1); the terrestrial ecosystems of the eastern Arctic (Theme 2); and Hudson Bay (Theme 3). Each of these IRIS will contribute the knowledge needed to formulate policies and adaptation strategies for the Canadian coastal Arctic (Theme 4), that address the following concerns of users: the rate of change of the arctic environment; reducing human vulnerability to hazardous events; adapting the public health system to change; protecting key animal species; maritime transport in an ice-free Canadian Arctic; and the economic impacts of environmental change in the Arctic.

- Biology, Université Laval, Quebec City, QC G1K 7P4, Canada, Phone 418/656-5646, Fax 418/656-5917, louis.fortier@bio.ulaval.ca
- Biology, Université Laval, Quebec City, QC G1K 7P4, Canada, Phone 418/656-5233, Fax 418/656-2339, martin.fortier@giroq.ulaval.ca

Climate System-Social System Interactions in the Northern Atlantic

Lawrence C. Hamilton University of New Hampshire

Large-scale environmental changes involving the North Atlantic Oscillation (NAO) and arctic-origin Great Salinity Anomalies (GSAs) have affected fisheries-dependent societies across the northern Atlantic in recent decades. Recurrent themes appear in many of these stories.

- Time plots show spikes of overfishing followed by steep declines, sometimes becoming a multi-decade collapse.
- Declines commonly involve interactions between fishing pressure and environmental variations associated with the NAO and/or GSAs.
- Fisheries adapt to the loss of traditional resources, where possible, by shifting efforts to target a wider range of species, particularly crustaceans, which become more abundant as bony fish grow scarce.
- For ecological as well as economic reasons, the new fisheries tend to be more capital-intensive and less labor-intensive compared with the old.
- As ecosystems and fisheries change, there are winners and losers on land.
- Many small communities experience selective outmigration and demographic change.
- Social factors influence the differential outcomes among people and communities.

Illustrations of such ecosystem-society interactions are drawn from recent case studies of fisheriesdependent regions in Newfoundland, Greenland, Iceland, and the Faroe Islands. Common elements from these case studies suggest general patterns in the human dimensions of large-scale environmental change.

Sociology Department, 20 College Road, Durham, NH, 03824, USA, Phone 603/862-1859, Fax 603/862-3558, Lawrence.Hamilton@unh.edu

Detecting Change Through Community-Based Ecological Monitoring: Successful Examples of Systematic Local Knowledge Observation Systems

Gary P. Kofinas University of Alaska Fairbanks¹, **Joan Eamer** Environment Canada²

Local knowledge, documented through the systematic and ongoing contributions of community-based ecological monitoring, has enormous potential to contribute to the goals of SEARCH, and in particular, its Detecting Change component. As well, it offers a workable approach for involving local communities in this area of study.

This paper explores the potential contributions of local knowledge to SEARCH by presenting examples of several established and ongoing community-based observation systems of Alaska and the Canadian Arctic. Highlighted here is the Arctic Borderlands Ecological Knowledge Co-op, a low-cost collaborative alliance of indigenous communities, government agencies, co-management boards, and university researchers, asking the question "What is changing and why?"

Since its creation in 1996 as a part of Canada's EMAN program and expanding to include Alaska in 1998, the "Knowledge Co-op" has developed a new model for documenting local knowledge on change and effectively integrating it with the work of research science. Indicators are identified through a regional meeting involving players of a region. An instrument (questionnaire) is administered by locally hired residents of communities across a region. Qualitative, quantitative, and spatial data about weather conditions, berries, fish species, caribou, other animals, and changing community, social, and cultural conditions are documented annually through interviews with active subsistence harvesters. Data are compiled in a database that provides easy reporting of findings to communities and other interested parties. The Knowledge Co-op facilitates communication through use of the WWW for data access (www.

174

taiga.net/coop), an annual gathering for face-to-face discussions, and regularly published reports for review by the greater public. Community monitoring of this program complements other monitoring efforts of the region by addressing changes in the abundance and movement of animals, unusual sightings, short-term trends, societal responses and long-term changes at the local scale. Also part of the community monitoring program are explanations of change and traditional rules of thumb.

The Knowledge Co-op approach and other models of community monitoring have been highly successful in facilitating a conversation among community residents, resource managers, and researchers about change, in identifying data gaps and research questions, and in building trust among parties of a region. While various approaches to community based monitoring differ, all come with interesting challenges and opportunities for the SEARCH program.

- Institute of Arctic Biology, Univerity of Alaska Fairbanks, PO Box 757000, Fairbanks, AK 99709, USA, Phone 907/474-7078, Fax 907/474-6967, ffgpk@uaf.edu
- Canadian Wildlife Service, Environment Canada, Mile 91782 Alaska Highway, Whitehorse, YT Y1A 5B7, Canada, Phone 867/667-3949, Fax 867/667-7962, joan.eamer@ec.gc.ca

Shared Knowledge for Decision-Making on Environment and Health Issues in the Arctic

Nancy G. Maynard NASA Goddard Space Flight Center¹, **Boris S. Yurchak** NASA Goddard Space Flight Center²

This paper will describe a remote sensing and GIS-based system to bring indigenous traditional knowledge together with contemporary scientific knowledge to address impacts resulting from changes in climate, environment, weather, and pollution in the Arctic. As scientists and policy-makers from both indigenous and non-indigenous communities continue to build closer partnerships to address common sustainability issues such as the health impacts of climate change and anthropogenic activities, it becomes increasingly important to create shared information management systems which integrate all relevant factors for optimal information sharing and decision-making. This system is being designed to bring together remotely sensed, indigenous, and other data and observations for analysis, measuring, and monitoring parameters of interest (e.g., snow cover, rainfall, temperature, ice conditions, vegetation, infrastructure, fires). A description of the system and its components as well as a preliminary application of the system in the Arctic will be presented.

- 1. Earth Sciences, NASA Goddard Space Flight Center, NASA/GSFC/Code 900, Greenbelt, MD 20771, USA, Phone 301/614-6572, Fax 301/614-5620, nancy.g.maynard@nasa.gov
- Earth Sciences, NASA Goddard Space Flight Center, NASA/GSFC/Code 900, Greenbelt, MD 20771, USA, Phone 301/614-5898, Fax 301/614-5620, boris_yurchak@hotmail.com

The Influence of Environmental Conditions On the Success of Hunting Bowhead Whales Off Barrow, Alaska

Craig R. Nicolson University of Massachusetts¹, **Craig George** North Slope Borough², **Steve Braund** Stephen Braund and Associates³, **Harry Brower Jr.** North Slope Borough⁴

Analysis of the bowhead whale hunt at Barrow (1990–1997) suggests that hunting success is greatly influenced by wind direction and speed. During the spring hunt along the Chukchi Sea coast, hunters tell us that open leads, moderate to strong offshore winds (easterly component), and stable landfast ice are required to hunt and land whales successfully. This is mainly because easterly winds open lead systems at Barrow by pushing the pack ice offshore. Said another way, it is the presence or absence of sea ice in the nearshore lead that affects spring bowhead hunting success, and wind direction is a reliable indicator of lead conditions and ice cover within the lead. Bowhead whales are generally harvested in spring when winds are offshore (easterly) and are almost never taken when winds are onshore (westerly component). During the fall bowhead hunt offshore of Point Barrow (Beaufort and Chukchi Seas), calm to moderate winds and relatively ice free waters are required to hunt whales effectively. Wind direction, however, does not appear to affect fall hunting success, whereas wind speed has a significant effect. Selected seasons (i.e., spring 1992, 1993, and 1997 and fall 1997) were examined in detail to illustrate extremes in environmental conditions and to explore hunters' observations using quantitative Western scientific methods. This analysis does not formally include the various sociological aspects (e.g., numbers of active crews, cease-fire periods, festivals) of whale hunting which also affect success. Our findings suggest that the bowhead whale hunt at Barrow is highly affected by environmental conditions and that wind speed in the fall and wind direction and ice cover in the spring are the principal variables affecting whale-hunting success. Furthermore, our scientific findings all agree well with the hunters' predictions. Such variability in hunting conditions supports flexible hunting

regulations that allow for hunting failures (due to environmental factors) during some seasons.

- Department of Natural Resources Conservation, University of Massachusetts, 160 Holdsworth Way, Amherst, MA 01003-4210, USA, Phone 413/545-3154, Fax 413/545-4358, craign@forwild.umass.edu
- Department of Wildlife Management, North Slope Borough, PO Box 69, Barrow, AK 99723, USA, Phone 907/852-0350, Fax 907/852-9848, cgeorge@co.north-slope.ak.us
- Stephen Braund and Associates, PO Box 101480, Anchorage, AK 99510-1480, USA, Phone 907/276-8222, Fax 907/276-6117, srba@alaska.net
- 4. Department of Wildlife Management, North Slope Borough, PO Box 69, Barrow, AK 99723, USA

Community-Defined Climate Change Impacts and Adaptation Research Needs in the Canadian North

Aynslie E. Ogden Yukon College¹, Claire Eamer Yukon College², Jamal Shirley Nunavut Research Institute³, Steve Baryluk Aurora Research Institute⁴, Peter Johnson University of Ottawa⁵

Understanding and adapting to the impacts of climate change in the North will require much new information and research. However, time and resources to conduct climate research are very limited, so research priorities need to be chosen carefully. Northern communities will need information to support decision-making on adaptation. To encourage the generation of this information, northern communities will benefit from specifying what information they require to support decisions, and communicating these information needs to the research community. To facilitate this interaction, the northern offices of the Canadian Climate Impacts and Adaptation Research Network (C-CIARN North) undertook a survey to identify research needs in communities in the three northern Canadian territories as part of a process to assist researchers and research funding bodies to establish priorities for future climate change impacts and research in the various regions of the North. This research-needs survey attempted to engage communities in answering an important question: what information and research do communities need, to address climate change impacts? Survey design was based on the results of the Northern Climate ExChange Gap Analysis Project (2002), which summarized what is known about the potential impacts of climate change in northern Canada according to sixteen natural, economic, and community systems. For each system, this project reviewed scientific, local, and traditional knowledge sources, and ranked the state of knowledge as good, fair, or poor, according to a common standard. Survey respondents were asked to help decide where we need to focus our collective efforts in filling knowledge gaps or improving the state of knowledge for each

of these systems. It is hoped that the results of this survey will be used by researchers, research institutes, funding agencies, and other groups, to help design and promote research on climate change issues and themes that are important to Northerners and that will provide information useful to Northerners.

- Northern Climate ExChange, Northern Research Institute, Yukon College, 500 College Drive, PO Box 2799, Whitehorse, YT Y1A 5K4, Canada, Phone 867/668-8735, Fax 867/668-8734, aogden@yukoncollege.yk.ca
- Northern Climate ExChange, Northern Research Institute, Yukon College, PO Box 2799, 500 College Drive, Whitehorse, YT Y1A 5K4, Canada, Phone 867/668-8862, Fax 867/668-8734, ceamer@yukoncollege.yk.ca
- 3. Nunavut Research Institute, PO Box 1720, Iqaluit, NT X0A 0H0, Canada, Phone 867/979-4105, Fax 867/979-4681, jshirley@nac.nu.ca
- 4. Aurora Research Institute, Box 1450, Inuvik, NT X0E 0T0, Canada, Phone 867/777-4029, Fax 867/777-4264, Steven_Baryluk@gov.nt.ca
- Department of Geography, University of Ottawa, PO Box 450, Stn. A., Ottawa, ON K1N 6N5, Canada, Phone 613/562-5800, Fax 613/562-5145, peterj@uottawa.ca

Understanding Human and Ecosystem Dynamics in the Arctic: the Imandra Watershed Project (Kola, Russia)

Alexey A. Voinov University of Vermont¹, **Lars Bromley** American Association for the Advancement of Science², **Tatiana Moiseenko** Institute of Water Problems of Russian Academy of Sciences,³, **Vladimir Selin** Kola Science Center⁴

The Imandra Lake watershed is located in one of the most developed regions in the Arctic-the Kola Peninsula of Russia. There are approximately 300,000 people living on the roughly 27,000 square kilometer watershed, making it one of the most densely populated areas of the Arctic. Most of the people are involved in large-scale mineral extraction and processing and the infrastructure needed to support this industry. A US-Russian research effort has been started for the Imandra Lake watershed that has put human dynamics within the framework of ecosystem change to integrate available information. The observation period is one of both rapid economic growth and human expansion, and a period of overall economic decline in the past decade. We are applying the Participatory Integrated Assessment (PIA) approach to bridge the information gaps and link scientific findings to the decision making process. Incorporating information on the vastly perturbed ecosystem, we are observing an increasingly vulnerable human population in varying states of awareness about their local environment and fully cognizant of their economic troubles, with many determined to attempt maintenance of relatively high densities in the near future even as many residents of northern Russia migrate south. Based on this information, a set of likely development scenarios for further analysis has been derived. Thus far, a series of workshops have involved the citizens and local decision makers in an attempt to tap their knowledge of the region, and to increase their awareness about the linkages between the socio-economic and ecological components. A hierarchy of qualitative and quantitative models is under development for use in

understanding the complex integrated processes in the watershed, structuring the available data sets, and outlining potential scenarios.

- Gund Institute for Ecological Economics, University of Vermont, 590 Main Street, Burlington, VT 05446, USA, Phone 802/656-2985, Fax 802/656-8683, alexey.voinov@uvm.edu
- 2. International Office, American Association for the Advancement of Science, 1200 New York Avenue, NW, Washington, D.C. 20005, USA, Phone 202/326-6495, Fax 202/289-4958, Ibromley@aaas.org
- Institute of Water Problems of Russian Academy of Sciences, 3, Gubkin Street, GSP-1, Moscow, 119991, Russia, Phone +7-095-135-3320, Fax +7-095-135-5415, tatyana@aqua.laser.ru
- 4. Institute for Economic Problems, Kola Science Center, Fersman Street 24 A, Apatity, 184209, Russia, Phone +7-815-557-6472, Fax +7-815-557-4844, selin@iep.kolasc.net.ru

SOCIAL FEEDBACKS: POSTERS

Resilience to Hydrologic and Climate Change on Human Communities in the Arctic: Quantifying the Linkages Between Social and Ecological Systems

Lilian Alessa University of Alaska Anchorage¹, **Martin D. Robards** University of Alaska Anchorage², **Andrew Kliskey** University of Alaska Anchorage³

Arctic communities have always striven to adapt to changing physical, biological, social, and cultural environments. Accordingly, they offer guidance in understanding how human communities perceive, articulate and make operational their biophysical environment. We will investigate how community resilience is generated and winnowed by differing perceptions, and resultant responses to change in local social-ecological systems (SESs). To do so, we will identify components of resilience and metrics to quantify it.

Climate models at local scales lack enough data on human behavioral responses to change to accurately predict feedbacks, and hence consequences, between socio-cultural and biophysical systems. The inherent interaction between biotic and abiotic components of social-ecological systems through the flow of information suggests that some primary drivers of resilience may be found in the field of human cognition. We take an interdisciplinary approach that quantitatively assesses people's perceptions of their SES, and the mechanisms by which these perceptions create values and drive behaviors. We incorporate scale as a critical element, assessing spatial, temporal, and institutional elements. We then use modified components of ecological "optimal foraging theory " to provide a mathematical framework for articulating our quantitative data within a cogent scientific theory. This analysis will be the basis for the subsequent programming of intelligent agents in Boolean models (a collaborative project with Complex System mathematicians at the University of Alaska, Anchorage). This provides a means to incorporate

cognitive and realized elements of risk and reward over a broad suite of benefit categories. We can then use scenario testing and model outputs to better understand the epistemology of human responses to SES change, both optimal and sub-optimal. These data will enable more adaptive, encompassing, and precise models of human responses to climate change to be generated and applied to diverse SESs.

We work closely with a parallel CHAMP project (White, Alessa, Hinzman, and Schweitzer) to assess human perceptions of, dependences on, and responses to potential change in water resources. This project fully integrates community participation, education, and desired future-states into a transparent quantitative framework, which is both accessible and applicable.

- 1. Department of Biology, University of Alaska Anchorage, 3211 Providence Drive, Anchorage, AK 99508, USA, Phone 907/786-1507, Fax 907/786-4607, lil@uaa.alaska.edu
- Department of Biology, University of Alaska Anchorage, 3211 Providence Drive, Anchorage, AK 99508, USA, Phone 907/786-7749, Fax 907/786-4607, mro@uaa.alaska.edu
- Department of Biology, University of Alaska Anchorage, 3211 Providence Drive, Anchorage, AK 99508, USA, Phone 907/786-1507, Fax 907/786-4607, afadk@uaa.alaska.edu

Adaptation and Sustainability in a Small Arctic Community: Results of an Agent-Based Simulation Model

Matthew Berman University of Alaska Anchorage¹, Craig R. Nicolson University of Massachusetts², Gary P. Kofinas University of Alaska Fairbanks³, Stephanie Martin University of Alaska Anchorage⁴

Climate warming could affect abundance, distribution, and access to wildlife that arctic communities harvest for subsistence. Another set of global forces increasingly directs local cash economies that support the logistics of subsistence activities as well as providing market consumption goods. Agent-based computational models may contribute to an integrated assessment of community sustainability by simulating how people interact with each other and adapt to changing economic and environmental conditions.

Relying on local knowledge to provide qualitative rules for individual and collective decision-making and to estimate parameter values where other data are unavailable, the model generates hypothetical futures as adaptations to scenario-driven changes in environmental and economic conditions. The model projects wage employment, cash income, subsistence harvests, and demographic change over four decades based on a set of user-defined scenarios for climate change, development, and government spending. Simulated outcomes for one Canadian arctic community-Old Crow, Yukon Territory-assess how potential adverse economic events or a warmer climate (or both occurring at once) might affect the local economy, resources harvests, and the well-being of residents.

- 1. Institute of Social and Economic Research, University of Alaska Anchorage, 3211 Providence Drive, Anchorage, AK 99508, USA, Phone 907/786-7716, matt.berman@uaa.alaska.edu
- 2. Department of Natural Resources Conservation, University of Massachusetts, Amherst, 160 Holdsworth Way, Amherst, MA 01003-4210, Phone 413/545-3154, Fax 413/545-4358, craign@forwild.umass.edu

- 3. Institute of Arctic Biology, University of Alaska Fairbanks, PO Box 757000, Fairbanks, AK 99775-7000, Phone 907/474-7078, Fax 907/474-6967, ffgpk@uaf.edu
- Institute of Social and Economic Research, University of Alaska Anchorage, 3211 Providence Drive, Anchorage, AK 99508, Phone 907/345-8130, Fax 907/345-8130, anslm1@uaa.alaska.edu

Human Dimensions of Climate Change at the Bering Strait Environmental Observatory

Lee W. Cooper University of Tennessee¹, **Gay Sheffield** Alaska Department of Fish and Game²

The major goal of the Bering Strait Environmental Observatory is to improve environmental observation capabilities in the Bering Strait region. In this sparsely populated, remote area adjacent to the Russian-U.S. boundary, local residents are heavily dependent upon subsistence food resources, and they are keenly aware that changing weather, sea ice regimes, and biological cycles can have major impacts upon the viability of long-established human communities.

In particular, at Little Diomede Island, where we have been working to establish continuous water sampling capabilities and have cooperated with local hunters to obtain marine mammal tissues for scientific analyses from animals harvested for consumption, we could not successfully undertake any significant research without support from the local community and school. We provide information here on our research activities since 2000 that have benefited from the local community's interaction and the extent of the local community's interest in the results of our work.

- 1. Department of Ecology and Evolutionary Biology, University of Tennessee, 10515 Research Drive - Room 100, Knoxville, TN 37932, USA, Phone 865/974-2990, Fax 865/974-7896, Icooper@utkux.utk.edu
- Marine Mammals Department, Alaska Department of Fish and Game, 1300 College Road, Fairbanks, AK 99709, USA, Phone 907/459-7248, Fax 907/452-6410, gay_sheffield@fishgame.state.ak.us

Climate Change and Inuit Health: Impacts and Adaptation in the Canadian North

Christopher Furgal Université Laval¹, **Scot Nickels** Inuit Tapiriit Kanatami², The communities and regional Inuit organizations of Labrador, Nunavik, and the Inuvialuit Settlement Region

There is a growing concern among Canadian Inuit about the impacts on environment, health, and culture from global changes such as climate change. To date, the focus on this subject has been oriented toward biophysical changes and impacts in the environment and little attention had been given to the potential impacts on public health in northern communities. In response to interest by northern communities and organizations, a project and series of community workshops investigating climate change, potential impacts, and strategies for adaptation was initiated in Canadian Inuit regions. The projects reviewed scientific and traditional knowledge documentation, conducted focus group discussions and interviews with Inuit in three regions, and convened seven workshops involving residents of eleven Inuit communities. Through these activities, a number of direct and indirect climate related impacts on Inuit health were identified; Inuit observations on changes in the regions and their perspectives on the relationship between these changes and their health were gathered; and existing and potential community responses to changes resulting in adverse community impacts were documented. Climate change in Inuit regions poses health risks related to increased heat and cold stress, increased exposure to UV-B radiation, safety while traveling or pursuing hunting and fishing activities because of changes in weather and storm events or stability and safety of ice and snow, impacts to food security related to access and availability of important traditional food species, the potential introduction of new vector-borne or water-borne diseases, as well as impacts to critical health infrastructure related to altered permafrost stability in communities. In many cases, communities in the Canadian North have already started to cope and adapt to changes occurring in their local area.

Community workshops have identified communities where hunting and fishing patterns have been altered, significant investments in shoreline protection programs have taken place, where water consumption habits have changed, and in many cases, where further programs for adaptation are needed. This project has provided the impetus for further work in these communities and regions related to some specific climate impacts on health as well as the development of monitoring programs and community adaptation strategies.

We would like to thank the residents of the communities taking part in these studies to date, without whom this work would not have been possible. The participating and support of the Regional Inuit Organizations and Community organizations in Labrador, Nunavik and the Inuvialuit Settlement Region is greatly appreciated. We gratefully acknowledge the financial support provided for various aspects of this work by the Canadian Institutes for Health Research, Climate Change Action Fund, the Northern Ecosystem Initiative, Health Canada and the MSSS-Québec.

- 1. Unité de recherche en santé publique, CHUQ-Pavillon CHUL, Université Laval, Québec City, QC G1S 1S7 Canada, Phone 418/666-7000, Fax 418/666-2776, Christopher.Furgal@crchul.ulaval.ca
- 2. Environment Department, Inuit Tapiriit Kanatami, 170 Laurier Avenue West, Suite 510, Ottawa, ON K1P 5V5 Canada, Phone 613/238-8181, Fax 613/233-2116, Nickels@itk.ca

Increased Fall Storminess, Threats to Public Infrastructure, and the Effects on Fall Whaling in Barrow, Alaska

Anne M. Jensen UIC Science Center¹, Eugene Brower North Slope Borough², Craig George North Slope Borough³, Robert Suydam North Slope Borough⁴

There has been a recent increase in the frequency of fall storms in the Barrow, Alaska, area. It is particularly striking when one examines the period from 1970 to the present, roughly the period during which the North Slope Borough (NSB) has been in existence.

The fall storminess has led to coastal erosion and damage to public infrastructure, including coastal roads. The Barrow Utilidor and the Barrow landfill and wastewater lagoon are threatened by every major storm. Currently, the only option is to build gravel berms along the coast and keep rebuilding and replenishing them throughout a storm. This involves round-the clock operation of all available equipment, and often means that equipment operates in the surf. If this berm rebuilding process were to fail, the consequences for Barrow could be catastrophic.

NSB heavy equipment has been used in moving fall whales to butchering sites and the skeletons to a disposal site on Point Barrow. This year, there were several fall storms prior to whaling. There was concern about the condition of the heavy equipment, which led to concern about using and possibly damaging equipment during whaling, leaving the whole community vulnerable to storms.

The Barrow Whaling Captains Association (BWCA) decided to open the fall whaling season extremely late. This choice was to increase the chances of taking small rather than large whales and also to allow the sea to cool in hope of safer boating conditions. The BWCA suggested that small whales be taken, and even suggested a restriction be placed on the size of whales that NSB equipment would handle.

- UIC Real Estate Science Division, UIC Science Center, Post Office Box 577, Barrow, AK 99723, USA, Phone 907/852-3050, Fax 907/852-2632, anne.jensen@uicscience.org
- 2. Fire Department, North Slope Borough, PO Box 69, Barrow, AK 99723, USA, Phone 907/852-0234, Fax 907/852-0235, eugene.brower@north-slope.org
- Department of Wildlife Management, North Slope Borough, PO Box 69, Barrow, AK 99723, USA, Phone 907/852-0350, Fax 907/852-9848, cgeorge@co.north-slope.ak.us
- Department of Wildlife Management, North Slope Borough, PO Box 69, Barrow, AK 99723, USA, Phone 907/852-0350, Fax 907/852-0351, robert.suydam@north-slope.org

Late Holocene Environmental Change in SW Greenland and the Fate of the Norse

Naja Mikkelsen Geological Survey of Denmark and Greenland¹, Antoon Kuijpers Geological Survey of Denmark and Greenland²

Icelandic Sagas report that settlers from Iceland founded a Norse colony in South Greenland around AD 985. When the Norse arrived in Greenland they quickly established themselves as farmers in the deep and lush fjords of southwest Greenland and in a colony 500 km farther to the north. The Norse colonists brought with them the social and religious culture and structure of Western Europe, and only slowly adapted a few surviving strategies from the Inuit way of living.

The Norse arrived in Greenland close to the peak of the Medieval warming period. This climatic condition made it possible for the Norse to sustain a farming culture, where livestock was grazed in mountain pastures during the summer season while grass was harvested at the lower altitude around the farms for winter fodder. The Norse, however, lived their European way of life under harsh and marginal subarctic conditions and thus at the edge of sustainability and almost 500 years after their arrival they had vanished from Greenland by the end of the 14th century.

The northern Norse settlement was depopulated around AD 1350 according to Icelandic annals, whereas the Norse community in south Greenland survived another hundred years. The last historical document about the Norse in Greenland is an Icelandic account of a wedding taking place AD 1408. What subsequently happened to this northernmost outpost of western Christianity has not been recorded by any written sources.

The Medieval Warm Period in which the Norse arrived in Greenland was followed by a climatic deterioration in south Greenland around AD 1400 that culminated in the Little Ice Age. The impact, on the Norse, of these natural climate changes has been considerable. Medieval Icelandic documents report on expanding sea ice off southeast Greenland just after the Norse colonization that hampered the important shipping trade with Iceland and Europe. The climatic deterioration resulted in a disastrous shortening of the summer season and an intensification of the wind stress over southern Greenland, which enhanced soil erosion. Also, a relatively fast subsidence (3 m / 1,000 years) of this part of Greenland led to flooding of the lowlands that were important for the Norse farming culture. Climatic and hydrographic changes in the Norse settlement area were therefore significant during the period when the Norse vanished from Greenland and may have contributed to the loss of the Norse culture.

- 1. Department of Paleoclimate and Glaciology, Geological Survey of Denmark and Greenland (GEUS), Thoravej 8, Copenhagen, DK 1350, Denmark, Phone +45-3814-2000, Fax +45-3814-2050, nm@geus.dk
- 2. Geological Survey of Denmark and Greenland, Thoravej 8, Copenhagen NV, DK 1350, Denmark, Phone +45-3814-2367, Fax +45-3814-2050, aku@geus.dk

Arctic Climate Research and Traditional Ecological Knowledge: The Quantitative Aspect of TEK

Raphaela Stimmelmayr Tanana Chiefs Conference

The world is changing rapidly. Observations and climate modeling indicate that Alaska's climate and ecosystems are at the forefront of the predicted global climate change. Direct and indirect effects on traditional foods, on local weather, snow, and permafrost and ice conditions, characterize climate change currently experienced on a village level.

Many uncertainties remain in predicting climate scenarios and impacts, in particular, on local and regional scales. A still largely untouched source of information relevant to Alaska's ecosystem health and potential pollution-climate change interactions is local and Traditional Ecological Knowledge (TEK) held by Alaska Natives. The poster will describe and discuss methodological aspects of TEK, in particular; provide examples on the quantitative nature of TEK; and thoughts on how TEK measurement units can be integrated into arctic climate models.

Commuity and Natural Resources, Tanana Chiefs Conference, 122 First Avenue, Suite 600, Fairbanks, AK 99701-4897, USA, Phone 907/452-8251 ext 34, Fax 907/459-3852, rstimmelmayr@tananachiefs.org

Adjustment to Reality—Cases of Detached, Dependent, and Sustained Community Development in Greenland

Daniela Tommasini Roskilde University¹, **Rasmus O. Rasmussen** Roskilde University²

Student Poster

Greenland has experienced three major socioeconomic shifts during the 20th century, all of them induced by the interactions between the natural system of climate change, and the socio-economic and socio-technical system of resource exploitation.

The first was the shift from a sea mammal-based economy to fisheries during the 1910s through 1920s, and this was due to a marked increase in sea temperature, resulting in a decrease in the sea mammal stock, combined with a dwindling world market for blubber and sealskin. The cod became the dominating species, but the fisheries were characterized by a diverse use of locally available resources. The second was the shift from cod fisheries to a mono economy based on shrimp fisheries during the 1980s, due to a reduction in sea temperature, eliminating the spawning possibilities of the cod stock and giving way to a massive expansion of the shrimp fisheries, especially facilitated by a shift from inshore to offshore fisheries. Third is the ongoing shift toward a more diversified focus of fisheries, with shrimp as the backbone of the economy, but with Greenland halibut offering substantial contributions in the northern regions.

Even though the pattern of changes in resource base has been more or less similar all over Greenland, the socio-economic changes have been remarkably varied, and the poster illustrates three characteristic patterns. Sisimiut, presently the second-largest settlement in Greenland, has been characterized by its ability to adjust positively to the changes, showing initiative, innovativeness, and adequate social capital. The community shows all signs of a self-sustaining dynamic. Paamiut, on the other hand, was able to adjust to the first transformation process to fisheries, and was chosen by the authorities as a model for the modernized industrial processing of renewable resources. With the changes in resources the highly centralized decision structures were not able to adjust to the changes, eventually leading to a decay of society as well as economy. The case illustrates a typical example of a dependent development dynamics.

Tasiilaq, and East Greenland in general, shows a third approach to respond to changes. Several attempts have been made by the authorities to involve the community in the development process, but generally without any enduring success, partly due to some differences in resource characteristics between the east and west coasts of Greenland, and partly due to the long duration of semi-colonial relationships to both Denmark and West Greenland. This case illustrates the characteristics of a detached development dynamics.

- NORS -North Atlantic Regional Studies, Roskilde University, PO Box 260, DK-4000 Roskilde, Denmark, Via Missiano 28 (private), San Paolo /BZ, I-39050, Italy, Phone +39-348-451-1208, Fax +39-047-125-7822, dtommasini@iol.it
- NORS- North Atlantic Regional Studies, Roskilde University, PO Box 260, DK-4000 Roskilde, Denmark, Phone +454-674-2137, Fax +454-674-3031, rasmus@ruc.dk

HUMAN/ENVIRONMENT INTERACTIONS: POSTERS

Modeling Impacts of Hydrologic and Climatic Change on Humans in the Arctic

Lilian Alessa University of Alaska¹, **Daniel White** University of Alaska Fairbanks², **Larry Hinzman** University of Alaska Fairbanks³, **Peter Schweitzer** University of Alaska Fairbanks⁴

Freshwater is critical to the sustainability of humans and their activities in the Arctic. The availability and status of water resources may promote good health or propagate disease, support the distribution and quality of plants and animals used for subsistence, and promote or impede access and development. Water has always been and will always be integral to the culture of humans in the Arctic. In the past thirty years, the climate in the Arctic has warmed appreciably and there is evidence for a significant polar amplification of global warming in the future. Recent studies suggest that climate change will have a significant impact on arctic hydrology. Changes in the hydrologic cycle will affect both the presence of surface water and the thermal balance in soil. While preliminary evidence suggests a changing climate will have a significant impact on the hydrologic cycle in arctic regions, very little evidence is available to predict how the quality and quantity of freshwater available to humans is likely to change. Coupled with regional-scale environmental dynamics are local-scale human behaviors and resulting activities in response to perceived change, available technologies, and existing policy infrastructures.

The overall objective of this research is to understand how humans interact with freshwater on local scales in selected parts of the Arctic, how these interactions have changed in the recent past, and how they are likely to change in the future. We seek to develop a model that will allow better prediction of climate-induced changes in the hydrologic cycle, particularly at local scales. This will be accomplished by incorporating an understanding of both the sociocognitive and biophysical drivers and feedbacks mediated by human systems. This study will take place on the Seward Peninsula where clear climate-induced changes in the hydrologic cycle are already being observed. We will utilize community collaboration, historical documentation, field observations, laboratory experimentation, and agent-driven Boolean modeling to achieve the project goals. This project will work closely with another OPP project "Social-Ecological Resilience and the Future of Remote Resource-Dependent Communities" to crosslink data, optimize methodology sharing, and test theory.

- Biological Sciences, University of Alaska, 3211
 Providence Drive, Anchorage, AK 99508, USA, Phone
 907/786-1507, Fax 907/786-4607, afla@uaa.alaska.edu
- Water and Environmental Research Center, University of Alaska Fairbanks, PO Box 755860, Fairbanks, AK 99775, USA, Phone 907/474-6222, Fax 907/474-7979, ffdmw@uaf.edu
- Water and Environmental Research Center, University of Alaska Fairbanks, PO Box 755860, Fairbanks, AK 99775, USA, Phone 907/474-7331, Fax 907/474-7979, ffldh@uaf.edu
- Anthropology, University of Alaska Fairbanks, PO Box 757720, Fairbanks, AK 99775, USA, Phone 907/474-5015, Fax 907/474-7453, ffpps@uaf.edu

The Common Raven (Corvus corax) on the North Slope of Alaska: Wildlife Management and the Human Dimension

Stacia A. Backensto University of Alaska Fairbanks¹

Student Poster

As we begin to identify the linkages and feedbacks among social and ecological systems within the context of global change, the need for collaborative and integrated research among natural scientists and social scientists becomes increasingly more apparent. Avian conservation efforts are directly shaped and influenced by social processes. Interdisciplinary research in this area can bring unique and comprehensive approaches to designing and implementing effective conservation strategies. Here, I propose an interdisciplinary research framework to address the relationships between the ecology of the Common Raven (Corvus corax), impact of the raven on tundra nesting birds, oil development on the North Slope of Alaska, and local knowledge of ravens. This research will provide a model for integrating ecological and social information for proposed raven management.

1. RR&A IGERT/Biology and Wildlife, Univeristy of Alaska Fairbanks, PO Box 757000, Fairbanks, AK 99775, USA, Phone 907/474-7603, ftsab@uaf.edu

Shaking up the Neighborhood: Historic Perspective on Resilience and Vulnerability in the Gulf of Alaska

Jennie N. Deo University of Washington¹, Catherine W. Foster University of Washington², Margaret R. Berger University of Washington³, Ben Fitzhugh University of Washington⁴

Student Poster

Around the North Pacific Rim of southern Alaska, human mobility and subsistence strategies have been heavily influenced by punctuated events such as earthquakes, tsunamis, and volcanic ash fall, and by more-or-less gradual fluctuations in climate and sea level. Recent geological and geophysical research projects have identified such phenomena, which impacted prehistoric human occupation throughout the Kodiak Archipelago. In spite of the intermittent recurrence of these dramatic and unpredictable events, human populations and dominant cultural strategies in this region have persisted, and even flourished. This is in part because of regional diversity that provided opportunities for settlement relocation and maintenance of traditional resources. It may also relate to the early development of social coping mechanisms, as some scholars have proposed.

Evidence from the Tanginak Anchorage on Sitkalidak Island is used to suggest 7,500 years of continuous habitation, despite indications that occupants experienced major changes in the physical character of the landscape and probable disruptions in resource acquisition. We explore evidence for occupation and abandonment at the Tanginak Spring Site and other sites along this ecologically productive stretch of coastline, and assess the various human responses that catastrophic events and landscape change may have elicited.

1. Anthropology, University of Washington, Box 353100, Seattle, WA 98195-3100, USA, Phone 206/685-6650, jdeo@u.washington.edu

- 2. Anthropology, University of Washington, Box 353100, Seattle, WA 98195-3100, USA, Phone 206/685-6650, cwfoster@u.washington.edu
- Anthropology, University of Washington, Box 353100, Seattle, WA 98195-3100, USA, Phone 206/685-6650, jdeo@u.washington.edu
- Anthropology, University of Washington, Box 353100, Seattle, WA 98195-3100, USA, Phone 206/543-3285, fitzhugh@u.washington.edu

Human Impacts to Fire Regime The Archeology of Glaciers in Interior Alaska

La'ona DeWilde University of Alaska Fairbanks

Student Poster

A thorough analysis of human impacts on interior Alaska's fire regime demonstrates that human activities have a large effect on fire regime. The Fairbanks region, which has a large human population with road influences, differs from two other regions with low human populations and no roads.

Alaska's land is separated into four classes designated for different levels of protection: critical, full, modified and limited, listed from high- to lowlevel protection. In the Fairbanks region, humans have impacted fire regime by causing more fires in certain fuel types and doubling the length of the fire season. Despite the increased number of fires in the Fairbanks region, more of the Fairbanks region is designated to receive a high level of suppression. Therefore, less area of land burns in the Fairbanks region, even with fuel type controlled for.

For Alaska as a whole, human ignitions and suppression have only a minor effect on fire regime, and climate strongly influences the total area burned. However, in areas where people live, human ignitions account for most of the area burned, and climate has no significant effect on area burned. In the Fairbanks region, the reduction in area burned, due to fire suppression, will, over the long term, increase the proportion of flammable vegetation on the landscape and therefore increase future fire risk to people. In summary, the net effect of people on Alaskan fire regime has been to reduce area burned, reduce its sensitivity to climate variation, and increase the future risk of fires that threaten human life and property.

Biology Department, University of Alaska Fairbanks, PO Box 82175, Fairbanks, AK 99708, USA, Phone 907/347-9677, Fax 907/474-6967, ftld1@uaf.edu

and Snow Patches: A New **Research Frontier**

E. James Dixon University of Colorado, Boulder¹, William F. Manley University of Colorado, Boulder², Craig M. Lee University of Colorado, Boulder³

Approximately 10% of the earth's land surface is covered by ice. Global warming is rapidly melting ice and exposing rare archeological remains. These sites are important to understanding the role of high latitude and high altitude environments in human adaptation and cultural development. GIS modeling is being used to identify areas exhibiting high potential for the preservation and discovery of frozen archeological remains. Areas holding the highest potential for archeological site discovery are: 1) icecovered passes used as transportation corridors, and 2) glaciers and areas of persistent snow cover used by animals that attracted human predators. The primary goals of this research are to first predict site potential throughout Alaska's Wrangell St. Elias National Park and Preserve, and then to make the model applicable to other glaciated regions of Beringia and other highaltitude and high-latitude environments.

In 2001 and 2003 numerous archaeological and/or paleontological sites were discovered on melting glaciers and perennial snow patches. Historic artifacts included horse hoof rinds and horseshoe nails, cans, tools, historic debris, and even the remains of an entire building. Historic artifacts are most commonly discovered below the equilibrium line altitudes (ELA's) of large valley glaciers at an elevation of approximately 3,400 feet (~1036 m) that were used as trails and passes over mountain ranges. Prehistoric artifacts include antler projectile points, wooden arrow and atlatl shafts, a birchbark container, and an atlatl foreshaft with a hafted stone projectile point. Prehistoric finds are most commonly associated with relatively small, perennially frozen snow patches and cirque glaciers where people hunted caribou and sheep. Numerous paleontological specimens including mammalian hair and fecal material, the remains of sheep, caribou, carnivores, and other mediumsized mammals, rodents, birds, and fish have been

discovered.

Glaciers and perennial ice patches most probably used by humans in the past can be detected using GIS modeling using three types of data layers, or coverages: 1) social/cultural, 2) biological, and 3) physical. The areas of highest archeological potential were presumed to be those geographic locales where the three data sets overlapped spatially. Influential layers included biologic and geologic factors such as mineral licks, lithic sources, transportation corridors, and large-mammal species ranges (caribou, sheep, goats, moose and bears). The social/cultural coverages were compiled from historic, ethnographic, and archival sources as well as through interviews with knowledgeable individuals. In addition to historically documented trails, proximity and accessibility to known archeological and historic sites are important variables. Large-mammal species distribution data were developed through analysis of the biological literature, studies conducted by the Alaska Department of Fish and Game and the National Park Service, and informant interviews. The physical data layers are derived from the geologic literature, low-level color aerial photography, satellite imagery, USGS maps, and open file reports, and in consultation with knowledgeable researchers and resource managers. When used in conjunction with data on elevation, aspect, and slope, the statistical analysis of hyperspectral imagery and thermal bands are important variables for predicting potential site locales on relatively small perennial snow and ice patches. These data layers, along with factor proximity weighting using exponential decay with distance from ice and multiple regression analyses, are used to further analyze and predict potential site locales. Field survey is then used to test and refine the site potential model.

Global warming presents an unprecedented opportunity to identify glaciers, ice fields, and similar environments that hold high potential for the exposure and discovery of frozen archeological remains. This is an exciting new archeological frontier from which rare, unique, and important artifacts made from organic materials are being discovered across the globe. These discoveries hold great potential to revolutionize anthropological theories ranging from high-altitude and high-latitude adaptations to human colonization. Global warming has created an urgent need to develop scientific methods to locate and preserve frozen organic remains because these depositional environments are ephemeral and exposed organic materials soon decompose or are destroyed.

- Institute of Arctic and Alpine Research, University of Colorado, Boulder, CO 80309-0450, USA, Phone 303/735-7802, Fax 303/492-6388, jdixon@colorado.edu
- Institute of Arctic and Alpine Research, University of Colorado, Boulder, CO 80309-0450, USA, Phone 303/735-1300, Fax 303/492-6388, William.Manley@colorado.edu
- Institute of Arctic and Alpine Research, University of Colorado, Boulder, CO 80309-0450, USA, Phone 303/735-7807, craig.lee@colorado.edu

Analyzing the Implications of Climate Change Risks for Human Communities in the Arctic: A Vulnerability Based Approach

James D. Ford University of Guelph¹, Barry Smit University of Guelph²

Student Poster

In the Arctic, climate change and its effects are expected to be felt early and most keenly. Important changes in key climatic parameters are already evident and climate models indicate that greater changes are forthcoming. As a consequence, climatic risks including geophysical hazards, alteration in marine and terrestrial ecosystems, and increased unpredictability of environmental conditions, are expected to increase in frequency, intensity, and geographic distribution.

It is not, however, the impacts of climate change per se that are problematic for human communities. Communities can cope with climatic risks to a certain extent. The key issue is that of vulnerability. Vulnerability concerns the susceptibility for harm in a system relative to a stimulus, and recognizes that the implications of climate change for communities depend not only on the impacts of climate change but also the ability to cope. In doing so, it helps us understand those circumstances that put people and places at risk, and conditions that reduce the ability of people and places to respond. This paper outlines how a vulnerability-based approach can be used to analyze the implications of climate change for human communities.

- 1. Department of Geography, University of Guelph, Guelph, ON N1G 2W1, Canada, Phone 519/827-0261, Fax 519/837-2940, jford01@uoguleph.ca
- 2. Department of Geography, University of Guelph, Guelph, ON N1G 2W1, Canada, bsmit@uogeulph.ca

BIOLOGICAL FEEDBACKS: Multi-Decadal Response PRESENTATIONS

of a Seabird to the Arctic Oscillation

George Divoky University of Alaska Fairbanks

Unlike the abundant evidence of biota responding to lower-latitude atmospheric oscillations, the Arctic Oscillation's (AO) effect on biological populations is sparse, primarily due to the paucity of longterm studies in the region. A population of Black Guillemots, an arctic seabird resident in the Arctic for the entire year, was monitored near Point Barrow from 1975–2002 and found to show phenological and demographic sensitivity to the winter AO. While major changes were associated with the 1989 shift from a cold- to a warm-phase AO, the population also demonstrated sensitivity to interannual AO variation throughout the study. A positive winter AO was associated with an earlier spring snowmelt that facilitated access to nesting cavities and allowed earlier egg laying. The majority of annual variation in timing of egg laying was explained by the previous winter AO, occurring twelve months earlier, revealing a previously unreported lag in local cryospheric response. The positive winter AO in the 1990s was also correlated with an almost 50% decline in the breeding population, apparently due to the accelerated melting of pack ice, the preferred guillemot foraging habitat in all seasons.

Institute of Arctic Biology, University of Alaska Fairbanks, Fairbanks, AK 99775, USA, Phone 206/365-6009, fngjd@uaf.edu

A Critical Review of the "Regime Shift/Junk Food" Hypothesis for the Steller Sea Lion Decline

Lowell W. Fritz National Marine Fisheries Service¹, **Sarah Hinckley** National Marine Fisheries Service²

It has been hypothesized that periodic changes in the climate of the North Pacific caused the decline of the Steller sea lion population observed in the 1980s, by causing large increases in consumption of gadid (e.g., pollock) fishes with low nutritional value, and decreases in consumption of osmerid and clupeid fishes (e.g., capelin and herring) with high nutritional value. According to this regime shift-junk food hypothesis, changes in food habits of Steller sea lions stemmed from climate-induced restructuring of fish communities associated with a regime shift in 1976–77. The consequences for sea lions, associated with greater and lesser consumption of gadids and forage fish, respectively, are thought to have included decreased reproductive success or survival due to nutritional stress.

We examine this hypothesis through a critical reanalysis of fishery and survey data, gadid and clupeid recruitment and biomass time series, Steller sea lion and other otariid food-habits information in the North Pacific Ocean and throughout the world, and information related to the nutritional worth of gadids and other prey species, including proximate analyses of prey composition as it varies seasonally and spatially. We conclude that 1) recruitment to pollock populations was unrelated to or decreased following the 1976–77 regime shift; 2) herring populations increased in the 1980s following the regime shift; 3) it is unlikely that herring and other forage fish have ever dominated the fish community in terms of total biomass; 4) gadids have consistently been prominent parts of otariid diets in the North Pacific and other parts of the world; 5) food-habits data do not support the conclusion that sea lion diet composition changed radically after the regime shift; 6) the energetic value of any particular prey item depends on the season in which it is eaten and the costs of obtaining it (at times gadids have higher energetic density than osmerids

or clupeids); and 7) a diet with too high a proportion of osmerids or clupeids is known to be detrimental to many species of marine mammals and fish. While changes in the environment of Steller sea lions have certainly occurred over the past thirty years and could have contributed to the creation of sub-optimal conditions, we conclude that it is unlikely that they, or the high proportion of gadids in the diet, are the primary causes of the recent and ongoing decline in the western Steller sea lion population.

- National Marine Mammal Laboratory, Alaska Fisheries Science Center, National Marine Fisheries Service, 7600 Sand Point Way NE, Seattle, WA 98115, USA, Phone 206/526-4246, lowell.fritz@noaa.gov
- Resource Assessment and Conservation Engineering, Alaska Fisheries Science Center, National Marine Fisheries Service, 7600 Sand Point Way NE, Seattle, WA 98115, USA, Phone 206/526-4109, sarah.hinckley@noaa.gov

Potential Arctic Terrestrial Ecosystem Feedbacks to Climate Change: A Consideration of Component Carbon Pool Dynamics

Paul Grogan Queen's University¹, **Sven Jonasson** University of Copenhagen²

Arctic and boreal forest ecosystems are important in the context of global climate change because their soils contain extensive organic carbon (C) reserves, and because they are expected to undergo the most rapid increases in temperature. Most experimental and C modeling research in these ecosystems has been focused on summertime biogeochemical processes. Here, we report on an experimental manipulation study aimed at characterizing the controls on the annual patterns of gross CO₂ production in two common Swedish sub-arctic ecosystems. Our results indicate that the removal of plants and their current year's litter significantly reduced the sensitivity of gross respiration to intra-annual variations in soil temperature for both heath and birch understory ecosystems. We conclude that respiration from soil organic matter C stores in these ecosystems is less temperature responsive than respiration derived from recent plant C fixation. Furthermore, the amount of substrate being respired was significantly higher in the birch understory. Finally, our results suggest that respiration derived from accumulated bulk soil organic matter constitutes about half of total ecosystem CO₂ production during winter. Accurate assessment of the potential for positive feedbacks from high-latitude ecosystems to CO₂-induced climate change will require the development of physiological models of net ecosystem C exchange that account for such differences in temperature sensitivity between C pools, and substrate respiratory coefficients between vegetation types, and that integrate over summer and winter seasons.

- 1. Queen's University, Biosciences Complex, Kingston, ON K7L 3N6, Canada, Phone 613/533-6152, Fax 613/533-6617, groganp@biology.queensu.ca
- Botanisk Institut, University of Copenhagen, Oster Farimagsgade 2D, Copenhagen K, DK 1353, Denmark, Phone +453-532-2268, Fax +453-532-2321, svenj@bot.ku.dk

Increasing Sea Ice in Baffin Bay and Adjacent Waters Threatens Top Marine Predators

Mads Peter Heide-Jørgensen Greenland Institute of Natural Resources¹, **Kristin L. Laidre** University of Washington²

Global climate change is expected to have severe impacts on arctic ecosystems, yet predictions of ecosystem effects are complicated by region-specific patterns and non-uniform trends. Twenty-four open water overwintering areas (or "microhabitats") were identified for eight indicator seabird and marine mammal species in the eastern Canadian high Arctic and West Greenland. Localized trends in the available fraction of open water were examined in each region, based on approximate sea ice concentrations within the ice pack from microwave SSMR/SSMI passive brightness temperatures gridded at a 25 km² resolution between March 1978–2001. Decreasing trends in the fraction of open water in focal areas were identified in northern and central Baffin Bay and coastal West Greenland, following well with regional cooling and increased sea ice in the West Greenland ecosystem. Trends in localized habitats were unclear in Hudson Bay and Foxe Basin regions. The species-specific biological importance of each microhabitat was elucidated based on occurrence, distribution, and abundance of seabirds and marine mammals, and potential population and life history consequences of sea ice trends were identified. Decreasing open water is predicted to differentially impact foraging efficiency, oxygen, and prey availability of those predators that rely on these areas during the winter. Of the indicator species, the narwhal (Monodon monoceros) is among the most vulnerable due to high winter site fidelity in Baffin Bay, where the entire population (>50,000 individuals) occupies dense pack ice for six months of the year with less than 3% open water. Decreasing trends in the area of open water were found on the two primary narwhal wintering grounds (25,000 km²), significantly so in northern Baffin Bay (-0.04%) per year, SE 0.02). In combination with this trend, inter-annual variability in the fraction of open water was observed to be significantly increasing at +0.03%

per year (SE 0.006). The limited number of leads and cracks available to narwhals during the winter period, in combination with decreasing trends in open water and increasing trends in annual variability, leaves little doubt that their high site fidelity makes them exceedingly vulnerable to changes in arctic sea ice conditions.

- 1. Greenland Institute of Natural Resources, c/o National Marine Mammal Laboratory, AFSC-NOAA, 7600 Sand Point Way NE, Seattle, WA 98115, USA, Phone 206/526-6680, Fax 206/526-6615, MadsPeter.Heide-Joergensen@noaa.gov
- School of Aquatic and Fishery Sciences, University of Washington, Box 355020, Seattle, WA 98195, USA, Phone 206/526-6866, Fax 206/526-6615, Kristin.Laidre@noaa.gov

Ringed Seals and Changing Snow Cover on Arctic Sea Ice

Brendan P. Kelly University of Alaska Southeast¹, **Oriana R. Harding** University of Alaska Southeast², **Mervi Kunnasranta** University of Joensuu³

Ringed seals (*Phoca hispida*), the most abundant seal species in the Northern Hemisphere, depend on subnivean lairs for protection from cold and predators. Newborn ringed seal pups weigh about 4 kg and are especially vulnerable to predation and cold exposure. They are protected from both threats by occupying lairs from birth in April through the first 6-8 weeks of their lives. Past anomalous weather events that caused the lairs to collapse or melt before ringed seal pups were weaned led to unusually high predation rates by polar bears, arctic foxes, gulls, and ravens. We recorded air temperatures between -5 and +5° C in occupied lairs, while temperatures (including windchill effect) outside those lairs ranged from -7 to -61° C. Those ambient temperatures were often well below the lower critical temperature (-25° C) for the pups, while the temperatures in lairs were consistently well above that limit. We used radiotelemetry to monitor the emergence of ringed seals from subnivean lairs in spring 1999, 2000, 2001, 2002, and 2003. At the same time, we monitored weather conditions and snow temperatures at 5 cmdepth increments. Abandonment of lairs was associated with the snowpack turning isothermal, at which time its thermal and structural integrity was compromised. The snow cover failed especially early in 2002, and by mid-May of that year, all of the seals had abandoned lairs, exposing pups prematurely to the threat of predation. Increasingly early snowmelts associated with climate change are likely to negatively impact ringed seal populations through increased juvenile mortality.

- 1. School of Arts and Sciences, University of Alaska Southeast, 11120 Glacier Highway, Juneau, AK 99801, USA, Phone 907/465-6510, Fax 907/465-6406, brendan.kelly@uas.alaska.edu
- 2. Biology Program, University of Alaska Southeast, 11120 Glacier Highway, Juneau, AK 99801, USA, Phone 907/464-6844, oriana.harding@uas.alaska.edu
- 3. Department of Biology, University of Joensuu, PO Box 111, Joensuu, 80101, Finland, Phone +358-13-251-453, mervi.kunnasranta@joensuu.fi

Modeling Modes of Variability in Carbon Exchange Between High-Latitude Terrestrial Ecosystems and the Atmosphere: A Synthesis of Progress and Identification of Challenges

Anthony D. McGuire University of Alaska Fairbanks¹, Joy S. Clein University of Alaska Fairbanks², Qianlai Zhuang Marine Biological Lab³

Terrestrial ecosystems of high latitudes are responsible for storing a substantial proportion of global soil organic carbon. The release of carbon from soils of high-latitude terrestrial ecosystems to the atmosphere has the potential to influence concentrations of carbon dioxide and methane in the atmosphere. Substantial progress has been made in representing the role of soil thermal dynamics in the seasonal exchange of carbon dioxide between high-latitude ecosystems and the atmosphere. Model analyses of responses of carbon dioxide exchange to inter-annual variability in temperature exchange suggest that responses of carbon dioxide exchange depend substantially on changes in the length of the growing season and changes in soil moisture. Inter-annual responses of methane also depend substantially on responses of soil moisture, particularly changes in the water table. At decadal time scales, simulated responses of carbon dioxide and methane to warming depend substantially on the representation of carbon and nitrogen transformation in the soil and how the response of the nitrogen cycle influences the uptake of carbon by vegetation. Additional progress in predicting responses of carbon dioxide and methane of high-latitude terrestrial ecosystems to future climate variability and change requires 1) better representation of spatial variability in soil moisture and water table depths, and 2) improved understanding of carbon and nitrogen transformation in soils.

1. Institute of Arctic Biology, University of Alaska Fairbanks, Alaska Cooperative Fish and Wildlife Research Unit, USGS, 214 Irving I Building, Fairbanks, AK 99775, USA, Phone 907/474-6242, Fax 907/474-6716, ffadm@uaf.edu

- 2. Institute of Arctic Biology, University of Alaska Fairbanks, 311 Irving I Building, Fairbanks, AK 99775, USA, Phone 907/474-5660, Fax 907/474-6967, fnjsc4@uaf.edu
- 3. The Ecosystems Center, Marine Biological Lab, 7 MBL Street, Woods Hole, MA 02543, USA, Phone 508/289-7490, Fax 508/457-1548, qzhuang@mbl.edu

Linkages Between Climate, Growth, Competition at Sea, and Production of Sockeye Salmon Populations in Bristol Bay, Alaska, 1955-2000

Jennifer L. Nielsen USGS¹, Gregory **T. Ruggerone** Natural Resources Consultants, Inc. ²

Bristol Bay, Alaska, supports one of the largest and most valuable salmon fisheries in the world. Salmon abundance in Bristol Bay and other northern areas more than doubled after the 1976–77 marine climate shift. However, in 1997–98, a major El Niño event led to unusual oceanographic conditions and Bristol Bay sockeye salmon production was unexpectedly low. Nevertheless, the effect of climate on biological mechanisms leading to greater salmon survival and production are poorly understood. In order to test several hypotheses linking climate to salmon growth, interspecific and intraspecific competition, and salmon production, we measured annual marine and freshwater scale growth of Bristol Bay sockeye salmon, 1955 to 2000.

We discovered that the significant increase in sockeye salmon abundance during the late 1970s was associated with significantly greater salmon growth during the first and second years at sea, whereas growth during the third year was below average. Thus, the 1976–77 marine climate shift led to greater prey production, resulting in greater early marine growth and survival of sockeye salmon. Contrary to previous reports of density-dependent growth during early marine life, we found density-dependent growth was not readily apparent until the last year at sea when reduced growth typically has less effect on survival. In contrast with the 1976-77 climate shift, the 1997-98 El Niño led to significantly smaller size of adult sockeye salmon and lower survival, further supporting the hypothesis that growth at sea is strongly associated with climate and salmon survival.

Analysis of sockeye salmon scales also led to the discovery of significant interspecific competition between Asian pink salmon and Bristol Bay sockeye salmon in the North Pacific Ocean. The competition effect, whose detection was facilitated by the unique two-year cycle of pink salmon, led to reduced growth of sockeye salmon and a 35% reduction in survival at sea. Competition with pink salmon resulted in a loss of at least 59 million Bristol Bay sockeye salmon (\$310 million ex-vessel value) during 1997–2000. This finding of competition provides the first clear evidence that interspecific competition at sea can lead to reduced growth and survival of salmon. Competition at sea has important new implications for stocks protected under the Endangered Species Act and for salmon hatcheries, which release more than four billion juvenile salmon into the North Pacific Ocean each year.

- 1. Alaska Science Center, USGS, 1011 East Tudor Road, Anchorage, AK 99503, USA, Phone 907/786-3670, Fax 907/786-3636, jennifer_nielsen@usgs.gov
- 2. Natural Resources Consultants, Inc., 1900 West Nickerson Street, Suite 207, Seattle, WA 98119, USA, Phone 206/285-3480, Fax 206/283-8263, gruggerone@nrccorp.com

BIOLOGICAL FEEDBACKS: POSTERS

Climate, Snow, and Hydrology in Tundra Ecosystems: Patterns, Processes, Feedbacks and Scaling Issues

Robert Baxter University of Durham¹, **Brian Huntley** University of Durham², **Richard Harding** Centre for Ecology and Hydrology³, **Terry V. Callaghan** University of Sheffield⁴

Tundra has acted as a long-term carbon sink, sequestering atmospheric carbon in soils that today contain ca. 11% of total world soil carbon. Few ecosystem-level studies have been conducted in the Arctic, and carbon exchange of tundra vegetation types is generally poorly represented in global ecosystem models. The landscape comprises mosaics of vegetation "units" (graminoid, dwarf-shrub, or lichen dominated) at scales of tens to hundreds of meters, in relation to topography, soils, and hydrology (wet, mesic, dry).

Tundra exhibits hierarchically scaled spatial heterogeneity, with plant community mosaics at landscape scales and variation in the predominant mosaic elements at regional to pan-arctic scales. This heterogeneity reflects hierarchically scaled spatial and temporal environmental heterogeneity that has not yet been adequately captured by efforts to model the impacts of climate change upon arctic tundra. This requires spatially and temporally explicit processbased modeling at the landscape scale. Such models must be underpinned by ecosystem studies that will provide the data necessary to achieve adequate representation of landscape processes and of their spatial and temporal variability.

Through a series of measurements at complementary spatial and temporal scales, coupled with suitably robust upscaling and modeling approaches, we will provide an improved spatially and temporally explicit representation of trace-gas and energy flux across the tundra landscape. The project builds upon existing work carried out in programes in the American Arctic and the European Arctic. The scientific advances over previous work are three-fold: 1) a clarification of spatial scaling issues in trace-gas and energy exchange in tundra ecosystems; 2) an improved understanding of the seasonal controls over trace gas and energy exchange, particularly the poorly studied winter and early spring period; and 3) the provision of a northern European perspective on spatial and temporal scaling issues in tundra ecosystems.

Fieldwork is being carried out on sub-arctic tundra ca. 7 km from the Swedish Royal Academy of Science Abisko Scientific Research Station (ANS), Sweden (68°21'N, 18°49'E). We are partitioning "field-scale" measurements of net fluxes across the landscape, made by an eddy flux tower, into components relating to the elements of the tundra mosaic by means of series of plot-scale measurements of trace gas fluxes. These measurements sample the fine-scale mosaic across the landscape and through time, in terms of hydrology and soil processes. We are also attempting to predict trace gas fluxes both spatially across the landscape and temporally through the seasons in terms of contributions from identified soil-vegetationhydrology associations within particular parts of the landscape mosaic.

Plot-scale measurements within specific components of the landscape mosaic, outside the footprint of the eddy flux tower, include a series of manipulations of winter/late spring snow cover. Snow fences are being used to increase snow depth and duration, and early melt of snow to alter growing season length of the tundra vegetation. Impacts of manipulations upon vegetation phenology and physiological development throughout the growing season are being monitored, along with impacts upon C turnover and partitioning (assessed by integrating canopy photosynthesis and ecosystem respiration measurements made using a "whole ecosystem" cuvette). Soil organic matter mineralization rates and major nutrient (N and P) fluxes are also being assessed, both during the thaw period and throughout the winter season; we regard measurements of winter soil processes, and development of novel techniques in this area, as of particular importance to the project. We are utilizing in situ measurements plus controlled laboratory experiments to improve mechanistic understanding of the key processes and the factors affecting rates and fluxes.

Spatial upscaling from the plot-scale to the scale of the eddy correlation tower footprint will be achieved by mapping the plant community mosaic and microtopography within the footprint. Field-scale fluxes will be modeled as distance- and area-weighted functions of plot-scale fluxes measured for the principal elements of the mosaic. This will provide quantitative estimates of the relative contributions of each element to the overall flux measured at the field scale. In addition, it will enable upscaling of the results of the snow-lie manipulations to provide quantitative estimates of field-scale impacts. The same approach will also be used to upscale from our measurements to estimates of landscape-scale fluxes by mapping the relative extent of each element of the hydro-topographical mosaic. The UK Meterological Office Surface Exchange Scheme (MOSES) is being utilized for surface flux simulations for each landscape element. These will be similarly upscaled to provide landscape- to regional-scale flux estimates, and the importance of explicit partitioning of the fluxes from the landscape elements assessed.

- School of Biological and Biomedical Sciences, University of Durham, Science Laboratories, South Road, Durham, DH1 3LE, UK, Phone +44 191 334 126, Fax +44 191 334 120, Robert.Baxter@durham.ac.uk
- School of Biological and Biomedical Sciences, University of Durham, Science Laboratories, South Road, Durham, DH1 3LE, UK, Phone +44 191 334 412, Fax +44 191 334 120, Brian.Huntley@durham.ac.uk
- 3. Process Hydrology Division, Centre for Ecology and Hydrology, Wallingford, Maclean Building, Crowmarsh Gifford, Wallingford, Oxford, OX10 8BB, UK, Phone +44 1491 692240, Fax +44 1491 692424, rjh@ceh.ac.uk
- Sheffield Centre for Arctic Ecology, University of Sheffield, Tapton Experimental Gardens, 26 Taptonville Road, Sheffield, S10 5BR, UK, Phone +44 114 222 610, Fax +44 114 268 252, T.V.Callaghan@sheffield.ac.uk

Plant and Soil Responses to Neighbor Removal and Fertilization in Acidic Tussock Tundra

Syndonia Bret-Harte University of Alaska¹, Erica A. Garcia University of Alaska², Vinciane M. Sacré University of Alaska², Joshua R. Whorley University of Alaska², Joanna L. Wagner University of Alaska², Suzanne C. Lippert University of Alaska², F. Stuart Chapin III University of Alaska Fairbanks³

Studies in tundra at Toolik Lake suggest that the characteristics of the dominant plant species may affect the rates of biogeochemical cycling of carbon and nitrogen. For example, the shrub *Betula nana* becomes dominant in fertilized tussock tundra, leading to greater above-ground storage of carbon in woody biomass than in fertilized non-acidic tundra, where *Betula* is rare. As climate changes, nutrient availability is expected to increase, and species composition is expected to shift.

To what extent do species characteristics affect ecosystem capacity to respond to perturbation, and the trajectory of response? If plant species coexist in tundra by partitioning soil nitrogen, can they use soil resources freed up by shifts in species composition? In an experimental manipulation, we removed single species and groups of species, in the presence and absence of fertilization, starting in 1997. After two years of treatment, vascular plants mostly responded positively to fertilization, but did not show many significant responses to neighbor removal. However, removal greatly increased soil nutrient availability, particularly in treatments that removed the most plant biomass. Whether plants will be able to take advantage of increased nutrient availability over the longer term, or whether these nutrients will be lost from this ecosystem, remains to be seen.

 Institute of Arctic Biology, University of Alaska, Room 311, Irving I Bldg., Fairbanks, AK 99775, USA, Phone 907/474-5434, Fax 907/474-6967, ffmsb@uaf.edu

- 2. Institute of Arctic Biology, University of Alaska, Room 311, Irving I Building, Fairbanks, AK 99775, USA, Phone 907/474-5434, Fax 907/474-6967
- Institute of Arctic Biology, University of Alaska Fairbanks, PO Box 757000, Fairbanks, AK 99775-7000, USA, Phone 907/474-7922, Fax 907/474-6967, terry.chapin@uaf.edu

Effects of Canopy Representation on Carbon Balance Simulations at Treeline

David M. Cairns Texas A&M University

Modeling vegetation systems has become one of the most powerful methods available for predicting the response of modern vegetation assemblages to future changes in climate. There is a wealth of data indicating how major vegetation types have changed their distribution in response to Holocene vegetation changes. One major vegetation feature that has changed location through the Holocene is the forest-tundra boundary found in both arctic and alpine locations. As the treeline is approached, the forest canopy thins and the physiognomy of the trees changes from an arboreal growth form to a mat-like growth form called "krummholz." Full-sized upright trees, dwarfed trees and krummholz are often found within a short distance of each other. The primary difference between the tree types at treeline locations is the canopy structure. Krummholz trees tend to have their foliage concentrated at the top of the canopy, whereas dwarf-trees have more foliage near the bottom of the canopy. The canopy structure influences the distribution of light within the tree canopies and also has an effect on the temperatures within the canopy.

This study reports on the measurement and modeling of the effects of these gradients within treeline canopies. During the summers of 2000 and 2001 vertical gradients in light and temperature were measured within krummholz and dwarf tree canopies of *Abies lasiocarpa* and *Pinus contorta* at the foresttundra boundary (treeline) in northwestern Montana. The magnitudes of the gradients differ between the canopy forms.

The location of the forest-tundra boundary should be controlled in part by carbon balance. Trees at locations beyond the boundary should not be able to maintain positive carbon balances. Therefore, by predicting carbon balance across the landscape a potential treeline can be predicted. The location of this treeline will be influenced by canopy structure if the magnitudes of the gradients in light and temperature within the different canopy types are great enough. Simulations of carbon balance using a physiologically mechanistic model (ATE-BGC) for different canopy types indicate that there are differences in predicted treeline position using the two canopy types. Gradients in light are the most important. Temperature gradients can be important, but have much less effect on location and spatial pattern of the treeline ecotone.

Department of Geography, Texas A&M University, 3147 TAMU, College Station, TX 77845-3147, USA, Phone 979/845-2783, Fax 979/862-4487, cairns@tamu.edu

The Effects of Soil Moisture on Carbon Processes in Upland and Lowland Tundra Ecosystems

Faith A. Heinsch The University of Montana¹, **John S. Kimball** The University of Montana², **Sinkyu Kang** The University of Montana³, **Hyojung Kwon** San Diego State University⁴, **Walter C. Oechel** San Diego State University⁵

Global climate change, in the form of increasing temperatures, melting permafrost, longer growing seasons, and altered precipitation and hydrologic drainage patterns is leading to dramatic changes in the Arctic, while the full implications of such changes on regional terrestrial carbon cycle dynamics is unknown. We use a terrestrial ecosystem process model and eddy covariance flux network measurements to investigate spatial patterns and temporal variability in vegetation net primary production (NPP), soil heterotrophic respiration and net CO₂ exchange of lowland and upland tundra communities on the Alaskan North Slope. In particular, we investigate the sensitivity of these processes to ground water depth and soil moisture and the potential effects of altered drainage and precipitation on the regional carbon cycle under a changing climate.

Our results indicate that the regional carbon budget is highly sensitive to variations in ground water depth. Drying soils yield marked increases in soil heterotrophic respiration, increased N cycling, and a decrease in soil C storage even though increased N cycling and associated soil nutrient availability under drier soil conditions yields higher NPP and increased C sequestration by vegetation. In lowland tundra, however, we find evidence that decreases in ground water depth and soil moisture can lead to moisture stress, decreasing both vegetation productivity and soil microbial activity. Our results indicate that the capacity of the tundra as a net source or sink for atmospheric CO₂ under current and projected future warming will depend largely on precipitation and soil hydrological impacts to soil respiration. Warming

with increased or no net change in soil moisture will likely lead to increased NPP, relatively stable soil carbon pools, and net C sequestration, while regional warming and drying will likely lead to increased soil respiration and net C losses.

- NTSG/College of Forestry and Conservation, University of Montana, 32 Campus Drive, Missoula, MT 59802, USA, Phone 406/243-6218, Fax 406/243-4510, faithann@ntsg.umt.edu
- Flathead Lake Biological Station, University of Montana, 311 BioStation Lane, Polson, MT 59860, USA, Phone 406/982-3301, Fax 406/982-3201, johnk@ntsg.umt.edu
- 3. NTSG/College of Forestry and Conservation, University of Montana, 32 Campus Drive, Missoula, MT 59802, USA, Phone 406/243-6263, Fax 406/243-243-4510, kang@ntsg.umt.edu
- Global Change Research Group, San Diego State University, Department of Biology, PS-240, 5500 Campanile Drive, San Diego, CA 92182, USA, Phone 619/594-6613, Fax 619/594-7831, hkwon@sciences.sdsu.edu
- Global Change Research Group, San Diego State University, Department of Biology, PS-240, 5500 Campanile Drive, San Diego, CA 92182, USA, Phone 619/594-6613, Fax 619/594-7831, oechel@sunstroke.sdsu.edu

Paleo Investigations of Climate and Ecosystem Archives (PICEA): Holocene Fire and Vegetation History from Ruppert Lake, Brooks Range, Alaska

Philip Higuera University of Washington¹, Linda B. Brubaker University of Washington², Pat M.
Anderson University of Washington³,
Feng Sheng Hu University of Illinois⁴,
Benjamin Clegg University of Illinois⁵,
Tom Brown Lawrence Livermore National Laboratory⁶, Scott Rupp University of Alaska Fairbanks⁷

Student Poster

A major unresolved issue in predicting arctic ecosystem responses to future climatic change is the extent to which shifts in boreal forest will be driven solely by climate or by feedbacks among climate, vegetation, and fire. The PICEA project utilizes paleoecological records from north-central Alaska and a model of boreal ecosystems to document patterns and identify causes of past ecosystem change.

An initial goal of the project is to understand how fire regimes changed in relation to vegetation and existing interpretations of Holocene climate. A ca. 10,000-year-old sediment core from Ruppert Lake provides a continuous record of macroscopic charcoal accumulation with an average temporal resolution of twenty-five years, and fossil pollen provides a broadscale record of Holocene vegetation change. Charcoal accumulation rates suggest that fire was a component of the ecosystem when Betula shrub tundra dominated ca. 10,000 calibrated years before present (yr B.P.). Similar evidence of fire exists as small populations of P. glauca first invaded Betula shrub tundra ca. 9,000 yr B.P. and with the addition of *Alnus*, ca. 7,600 yr B.P. Increases in both charcoal accumulation and the frequency of distinct charcoal peaks ca. 5,000 yr B.P. suggest an increase in the size, frequency, and/or severity of fires. This change coincides with

a regional addition of *P. mariana* and a shift from *P. glauca*- to *P. mariana*-dominated forest communities. Forest composition changed little throughout the late Holocene, but charcoal accumulation at Ruppert Lake decreased again ca. 2,500 yr B.P. Independent climate proxies for this period suggest a shift to cooler temperatures.

Our results support the concept that fire regimes in boreal forests are broadly controlled by climate. However, links between forest change and changes in fire regimes suggest that vegetation can play an important intermediary role between climate and fire.

- Division of Ecosystem Sciences, University of Washington, College of Forest Resources, Box 352100, Seattle, WA 98195, USA, Phone 206/543-5777, phiguera@u.washington.edu
- Division of Ecosystem Sciences, University of Washington, College of Forest Resources, Box 352100, Seattle, WA 98195, USA, Phone 206/543-5778, Ibru@u.washington.edu
- Quaternary Research Center, University of Washington, 19 Johnson Hall, Box 351360, Seattle, WA 98195, USA, Phone 206/685-7682, Fax 206/543-3836, pata@u.washington.edu
- Plant Biology, University of Illinois, 265 Morrill Hall, 505 S. Goodwin Avenue, Urbana, IL 61801, USA, Phone 217/244-2982, Fax 217/244-7246, fshu@life.uiuc.edu
- Plant Biology, University of Illinois, 265 Morrill Hall, 505 S. Goodwin Avenue, Urbana , IL 61801, USA, Phone 217/244-9871, bclegg@students.uiuc.edu
- Center for Accelerator Mass Spectrometry, Lawrence Livermore National Laboratory, 7000 East Avenue, Livermore, CA 94550, USA, Phone 925/423-8507, Fax 925/423-7884, tabrown@llnl.gov
- Department of Forest Sciences Forest Soils Laboratory, University of Alaska Fairbanks, PO Box 757200, Fairbanks, AK 99775, USA, Phone 907/474-7535, Fax 907/474-6184, srupp@lter.uaf.edu

Climate And Land-Surface Systems Interaction Centre (CLASSIC)

Brian Huntley University of Durham¹, Mike Barnsley University of Wales Swansea², Peter Cox Hadley Centre for Climate Prediction and Research³, **Richard Harding** Centre for Ecology and Hydrology⁴, Heiko Balzter Centre for Ecology and Hydrology⁵, **Robert** Baxter University of Durham¹, Sietse Los University of Wales Swansea², Adrian Luckman University of Wales Swansea², Peter North University of Wales Swansea², Chris Taylor Centre for Ecology and Hydrology⁵, **Chris Thomas** University of Durham¹, **Barry Wyatt** Centre for Ecology and Hydrology⁵

The IPCC and others [1, 2] identify as a priority the need to reduce uncertainty in assessing actual and potential effects of climate change. If this is to be achieved, our understanding of the feedbacks that exist between the land surface and the atmosphere must be greatly enhanced beyond the current state of the art. In particular, current Land-Surface Parameterizations and Dynamic Vegetation Models must be improved, within both Global and Regional Climate Models, to fully reproduce these interactions. These models should be able to exploit dynamic, spatially comprehensive data on the terrestrial biosphere, such as those provided from Earth Observation (EO). A new NERC Centre of Excellence, CLASSIC, has been established this year (2003) to address the scientific challenges that this raises. CLASSIC consists of a core consortium of four institutions, combining expertise in EO science, satellite-sensor technology, and environmental (hydrological, ecological, and climatological) modelling and analysis, namely: 1) the University of Durham; 2) the University of Wales Swansea; 3) the Hadley Centre for Climate Change Prediction and Research; and 4) the NERC Centre for Ecology and

Hydrology. The scientific objectives of the Centre will be delivered via a coordinated programme of fundamental research, a scientific exchange scheme, and a series of education and training initiatives. CLASSIC will act as a focal point for land-surface observation and modelling within the UK and internationally. It aims to be outward looking and inclusive—exchanging data, methods, software, and knowledge through active collaboration with other institutions in the UK and overseas — and to build upon existing international links, participating in activities such as EOS, ISLSCP, GOFC, GCP, GEWEX, IGBP, PILPS, CEOS, and collaborative land-surface calibration and validation activities.

Climate-Land Surface Feedbacks

Feedbacks between the land surface and the atmosphere are key determinants of climate at a range of spatial (local-global) and temporal (seasonalcentennial) scales. Since the pioneering work of Charney et al., who demonstrated the potential role of vegetation removal in maintaining drought in sub-Saharan Africa [3], numerous studies have shown a sensitivity of climate to both natural and human-induced changes in land-surface properties [4–10]. Similarly, many of the properties involved - e.g., vegetation type and cover, soil moisture, and snow cover - evolve continuously in response to atmospheric/climatic forcing, while the initial forcing may be amplified or dampened as a consequence of their interaction [11-13]. Cox et al. [14], for example, suggest that die-back of the Amazonian rainforests over the next 50-100 years, caused by "greenhouse" warming, may accelerate global climate change. Similarly, Zeng et al. [15, 16] demonstrate the role of vegetation dynamics in enhancing regional climate variability at inter-annual and inter-decadal time scales, while presenting evidence to suggest that soil moisture stress on vegetation may contribute to the persistence of regional droughts. An enhanced understanding of these feedback mechanisms would greatly improve the "skill" of climate model predictions and, hence, assessment of the actual and potential effects of climate change.

An assessment of variations in land-surface properties and processes that are affected by climate oscillators, such as the El Niño Southern Oscillation (ENSO) and the North Atlantic Oscillation (NAO), is also of paramount importance. Since these oscillators have a degree of predictability, studying their interactions with land-surface processes and investigating the feedback mechanisms involved would improve our ability to assess their likely impact, perhaps months in advance. Recent studies also suggest that climate oscillators operating on different time scales interfere with one another, enhancing or negating each other's effect [17]. Understanding these interferences and interactions will assist in the development of improved landmanagement strategies to cope with their adverse impacts and, where possible, to make maximum use of their beneficial effects.

Representation of Land Surface/Climate Feedbacks in GCMs

In the 1980s, greatly improved land-surface parameterizations (LSPs) were developed in which the transfer of mass, heat and momentum between the land surface and the atmosphere was linked with variations in biophysical properties in an integrated framework [18, 19]. Thus, for example, changes in leaf area index (LAI) not only alter interception and transpiration, as had previously been the case, but also albedo and surface roughness, altering both the surface energy balance and momentum transfer. LSPs are regulated by a set of inter-dependent biophysical properties, the values of which were initially based on land-cover classifications derived from conventional atlases [20] and existing ecological data sets. Because of their static nature, however, these data do not account for the full spatial and temporal variability of the biosphere, so that important within-class spatial heterogeneity, as well as interannual and longer-term (decadal to centennial) variations, cannot readily be modelled.

One way to obtain dynamic biophysical properties for LSPs is to use Dynamic Vegetation Models (DVMs) [21, 22]. These calculate key biophysical properties as a function of climate, soils, and competition between species. DVMs are an attractive alternative to the use of prescribed biophysical properties because they can interact fully with a GCM and, hence, provide a means to explore potential feedbacks between vegetation and climate. They enable plant growth and competition to be simulated interactively and the related land-surface properties to be updated accordingly [23–25]. As a result, they can simulate the terrestrial (land) carbon budget and the broad distribution of biomes across the globe. Even so, considerable uncertainties remain, notably in terms of plant and soil respiration, and soil water storage [26]. Enhancements are also required to the representation of the surface radiation balance, sub-grid-scale spatial heterogeneity, and seasonal/ regional vegetation patterns.

The Role of Earth Observation and Considerations of Sub-Grid Scale Effects

The representation of biophysical properties in current LSPs can be further improved through the use of satellite sensors [27-29]. These produce spatially comprehensive (m-km) and temporally explicit (dailyinterannual) information on the biosphere — e.g., vegetation type, cover/amount and phenology, with ongoing research into the retrieval of properties such as surface roughness, land-surface temperature and soil water content-that can be incorporated into LSPs through model initialization, forcing, and validation, or by means of data assimilation [30]. Sellers et al. [25] have, for example, adapted their Simple Biosphere (SiB) model to take advantage of satellite-sensor data by incorporating the photosynthesis formulations of Farqhuar, Berry, and Collatz. The revised model, SiB2, uses fAPAR (fraction Absorbed Photosynthetically Active Radiation) as the key parameter to calculate photosynthesis: fAPAR is also linked with LAI, surface roughness length and albedo. Estimates of fAPAR are obtained from satellite sensors such as NOAA/ AVHRR [17, 25, 31].

The use of EO data in this context has been made possible by continuing increases in the computational power available to climate modelling. This has allowed the specification of finer spatial grids, in both GCMs and RCMs, that are more appropriate to an analysis of land-surface processes under changing environmental and climatic conditions. As a result, there is an increasing awareness of the sensitivity of spatially averaged meteorological parameters to subgrid-scale land-surface variability and of the need to incorporate such variability, within climate models to improve seasonal to inter-annual forecasting [32]. Indeed, a new generation of LSP has recently been developed that accounts for mixtures of vegetation types within a single grid box and that allows these components to interact with the overlying atmosphere [33]. Although relatively crude at present, these models provide the framework for a more explicit description of sub-grid scale variability and feedback.

Importantly, advances in climate modelling have been matched by developments in both the science and technology of Earth Observation (EO). Specifically, the latest generation of satellite sensors produces data that are better calibrated, are more accurately georeferenced, have finer spectral and spatial resolution and, hence, are more appropriate to the needs of the climate modelling community. At the same time, improvements in our understanding of, and ability to model, the physics of radiation transport at Earth's surface mean that we are now better able to convert remotely sensed measurements of surface-leaving radiation into accurate estimates of the key landsurface properties, or to assimilate EO data directly into LSPs. Moreover, the archive of EO data is now sufficiently long to detect and represent inter-annual cycles and trends in the global biosphere [34].

Despite this, the full potential of EO data has yet to be realized. Most LSPs still obtain a substantial part of their input from land-cover classifications, while satellite data are seldom used in studies with DVMs. Thus, it is only recently that climate-related, interannual variations in vegetation—readily detected in satellite-sensor data—have been investigated using LSPs. Similarly, few LSPs can exploit, directly, information on episodic and seasonal changes in vegetation contained in EO data. Implementing these features in LSPs/DVMs would greatly increase their realism and would provide an additional means by which to validate the results produced by such models.

Scientific Objectives

The objectives of CLASSIC are i) to examine how EO data can be used to improve LSPs and DVMs in GCMs/RCMs, ii) to increase our understanding of land surface/climate feedbacks, and iii) through enhancements to climate model predictions, to improve our assessment of the actual and potential effects of climate change. More specifically, CLASSIC will address a number of scientific challenges identified as priorities by the IPCC and others [1, 2], including the need to:

- Improve the representation of sub-grid scale land-surface processes in current LSPs/DVMs, based on EO data, to enhance the "skill" of GCM/RCM predictions of future climate change;
- 2. Improve the understanding and representation of the feedback mechanisms that enhance or suppress the effects of climatic oscillators on land-surface properties and processes, as detected in EO data;

- Achieve tighter coupling of EO data with explicit hydrological and ecological sub-models within LSPs and DVMs;
- 4. Understand the causes of, and hence attempt to resolve, inconsistencies between modelled and observed climates, particularly in terms of the shortcomings of current climate model simulations of observed inter-annual and subdecadal patterns of change over land; and
- 5. Understand and predict the regional consequences of global climate and environmental change, including climate variability.

Acknowledgments

CLASSIC is funded by the UK NERC through an award made as part of their "Centres of Excellence in Earth Observation" programme (see: http://www. nerc.ac.uk/funding/earthobs/coex/index.shtml).

References:

- M. Parry. Climate change: Where should our priorities be? *Global Environmental Change*, 11:257–260, 2000.
- [2] IPCC. Climate Change 2001: The Scientific Basis. Summary for Policy Makers. Intergovernmental Panel on Climate Change, 2001.
- [3] J.G. Charney, P.H. Stone, and W.J. Quirk. Drought in the Sahara: A biogeophysical feedback mechanism. *Science*, 187:434–435, 1975.
- [4] L. Bounoua, G.J. Collatz, P.J. Sellers, D.A. Randall, D.A. Dazlich, S.O. Los, J.A. Berry, I. Fung, C.J. Tucker, C.B. Field, and T.G. Jensen. Interactions between vegetation and climate: Radiative and physiological effects of doubled atmospheric CO2. *Journal of Climate*, 12:309– 324, 1999.
- [5] M. Claussen and V. Gayler. The greening of the Sahara during the mid-Holocene: Results of an interactive atmosphere-biome model. *Global Ecology and Biogeography Letters*, 6:369–377, 1998.
- [6] P. Friedlingstein, L. Bopp, P. Ciais, J.-L. Dufresne, L. Fairhead, H. LeTreut, P. Monfray, and J. Orr. Positive feedback between future climate change and the carbon cycle. *Geophysical Research Letters*, 2001.
- [7] B. Govindasamy, P.B. Duffy, and K. Caldeira. Land use changes and northern hemisphere cooling. *Geophysical Research Letters*, 28(2):291–294, 2001.
- [8] B.L. Otto-Bleisner and G.R. Upchurch. Vegetationinduced warming of high-latitude regions during the Late Cretaceous period. *Nature*, 385, 1997.
- [9] J. Polcher. Sensitivity of tropical convection to landsurface processes. *Journal of the Atmospheric Sciences*, 52:3143–3161, 1995.

- [10] Y. Xue and J. Shukla. The influence of land-surface properties on Sahel climate. 1. Desertification. *Journal of Climate*, 6:2232–2245, 1993.
- [11] T. Delworth and S. Manabe. Climate variability and land-surface processes. Advances in Water Resources, 3–20, 1993.
- [12] R.D. Koster, M.J. Suarez, and M. Heiser. Variance and predictability of precipitation at seasonal-to-interannual timescales. *Journal of Hydrometeorology*, 1:26–46, 2000.
- [13] C.M. Taylor and T. Lebel. Observational evidence of persistent convective-scale rainfall patterns. *Monthly Weather Rev.*, 126:1597–1607, 1998.
- [14] P.M. Cox, R.A. Betts, C.D. Jones, S.A. Spall, and I.J. Totterdell. Acceleration of global warming due to carboncycle feedbacks in a coupled climate model. *Nature*, 408(6809):184–187, 2000.
- [15] N. Zeng, J.D. Neelin, W.K.-M. Lau, and C.J. Tucker. Enhancement of interdecadal climate variability in the Sahel by vegetation interaction. *Science*, 286:1537– 1540, 1999.
- [16] N. Zeng and J.D. Neelin. The role of vegetation-climate interaction and inter-annual variability in shaping the African Savanna. *Journal of Climate*, 13:2665–2670, 2000.
- [17] S.O. Los, G.J. Collatz, L. Bounoua, P.J. Sellers, and C.J. Tucker. Global inter-annual variations in sea-surface temperature, land-surface vegetation, air temperature, and precipitation. *Journal of Climate*, 1535–1549, 2001.
- [18] R.E. Dickinson. Climate processes and climate sensitivity. *Geophysical Monographs*, 29:58–72, 1984.
- [19] P.J. Sellers. Simple biosphere model (SiB) for use within general circulation models. *Journal of Atmospheric Science*, 43:505–531, 1986.
- [20] E. Matthews. Global vegetation and land-use: New high-resolution databases for climate studies. *Journal* of Climatology and Applied Meteorology, 22:474–487, 1983.
- [21] A.D. Friend, A.K. Stevens, R.G. Knox, and M.G.R. Cannell. A process-based, terrestrial biosphere model of ecosystem dynamics (hybrid 3.0). *Ecological Modelling*, 95:249–287, 1997.
- [22] C. Huntingford, P.M. Cox, and T.M. Lenton. Contrasting responses of a simple terrestrial ecosystem model to global change. *Ecological Modelling*, 134:41–58, 2000.
- [23] R.E. Dickinson, M. Shaikh, R. Bryant, and L. Graumlich. Interactive canopies for a climate model. *Journal of Climate*, 11:2823–2836, 1998.
- [24] J.A. Foley, J.E. Kutzbach, M.T. Coe, and S. Levis. Feedbacks between climate and boreal forests during the Holocene epoch. *Nature*, 371:52–54, 1994.

- [25] P.J. Sellers, S.O. Los, C.O. Justice, D.A. Dazlich, G.J. Collatz, and D.A. Randall. A revised land surface parameterization (SiB-2) for atmospheric GCMs. Part 2: The generation of global fields of terrestrial biophysical parameters from satellite data. *Journal of Climate*, 9:706–737, 1996.
- [26] W. Knorr and M. Heimann. Uncertainties in global terrestrial biosphere modeling. Part I: A comprehensive sensitivity analysis with a new photosynthesis and energy balance scheme. *Global Biogeochemical Cycles*, 15(1):207–225, 2001.
- [27] C.S. Potter, J.T. Randerson, C.B. Field, P.A. Matson, P.M. Vitousek, H.A. Mooney, and S.A. Klooster. Terrestrial ecosystem production: A process model based on global satellite data. *Global Biogeochemical Cycles*, 7(4):811– 841, 1993.
- [28] C.B. Field, *et al.* Global net primary production: Combining ecology and remote sensing. *Remote Sensing of Environment*, 51:74–88, 1995.
- [29] P. Cayrol, L. Kergoat, S. Moulin, G. Dedieu, and A. Chehbouni. Calibrating a coupled SVAT-vegetation growth model with remotely sensed reflectance and surface temperature—A case study for the HAPEX-Sahel grassland sites. *Journal of Applied Meteorology*, 39:2452–2472, 2000.
- [30] W. Knorr and J.-P. Schulz. Using satellite data assimilation to infer global soil moisture status and vegetation feedback to climate. In M. Benitson and M.M. Verstraete, editors, *Remote Sensing and Climate Modelling: Synergies and Limitations*, Advances in Global Change Research, pages 273–306. Kluwer Academic Publishers, Dordrecht and Berlin, 2001.
- [31] S.O. Los, C.O. Justice, and C.J. Tucker. A global 1 by 1 degree NDVI data set for climate studies derived from the GIMMS continental NDVI data. *International Journal* of Remote Sensing, 15:3493–3518, 1994.
- [32] P.M. Cox, R.A. Betts, C.B. Bunton, R.L.H. Essery, P.R. Rowntree, and J. Smith. The impact of new land surface physics on the GCM simulation of climate and climate sensitivity. *Climate Dynamics*, 16:183–203, 1999.
- [33] P.M. Cox, C. Huntingford, and R.J. Harding. A canopy conductance and photosynthesis model for use in a GCM land surface scheme. *Journal of Hydrology*, 212– 213:79–94, 1998.
- [34] S.O. Los, G.J. Collatz, P.J. Sellers, C.M. Malmström, N.H. Pollack, R.S. DeFries, L. Bounoua, M.T. Parris, C.J. Tucker, and D.A. Dazlich. A global nine-year biophysical land-surface data set from NOAA AVHRR data. *Journal of Hydrometeorology*, 1:183–199, 2000.
- School of Biological and Biomedical Sciences, University of Durham, South Road, Durham DH1 3LE, UK, Phone +44 1913341200, Fax +44 1913341201, brian.huntley@durham.ac.uk

- Department of Geography, University of Wales Swansea, Singleton Park, Swansea SA2 8PP, UK, Phone +44 1792295228, Fax +44 1792295955, M.Barnsley@swansea.ac.uk
- 3. Hadley Centre for Climate Prediction and Research, Meteorological Office, London Road, Bracknell RG12 2SY, UK, Phone +44-845-300-0300, Fax +44-1344-855681, pmcox@meteo.gov.uk
- Centre for Ecology and Hydrology, Wallingford, Maclean Building, Wallingford OX10 8BB, UK, Phone +44-1491-838800, Fax +44-1491-692424, rjh@ceh.ac.uk
- Centre for Ecology and Hydrology, Monks Wood, Abbots Ripton, Huntingdon PE28 2LS, UK, Phone +44-1487-772471, Fax +44-1487-773467, hbal@ceh.ac.uk

Feeding on the Bottom at the Top of the World

Katrin B. Iken University of Alaska Fairbanks¹, **Bodil A. Bluhm** University of Alaska Fairbanks², **Rolf R. Gradinger** University of Alaska Fairbanks³

The trophic structure of the benthic community of the deep Canadian Basin in the Arctic was investigated. We used stable isotope analysis to elucidate how closely linked deep-sea benthos is to the pelagic and ice-associated production. d¹⁵N ratios are indicative of relative trophic relationships with a stepwise enrichment between trophic levels (TL) of about 4‰. Mean d¹⁵N isotopic values for water column POM was 5.1‰. Benthic animals ranged from 10.2‰ to 17.7‰ in their d¹⁵N isotopic values with most of the organisms falling into the second and third TL with respect to the POM values. This suggests that little fresh phytodetritus is reaching the seafloor.

The benthic community consists mainly of deposit feeders consuming refractory material, e.g., many polychaetes; and of scavengers, predators, or omnivores. In contrast to the benthic system, distinctive herbivores (TL1) and first order predators (TL2) were present at the sea ice and the upper water column, with d¹⁵N values between 5–7‰ and 10–13‰, respectively. Few pelagic/ice organisms fell within the third TL suggesting that the link between the pelagic/ sea ice and the benthic system is through sinking of grazers and their products (e.g., fecal pellets, molts, dead animals) to the seafloor rather than through direct input of algal material to the benthos.

- 1. School of Fisheries and Ocean Sciences, University of Alaska Fairbanks, 245 O'Neill Bldg, Fairbanks, AK 99775, USA, Phone 907/474-5192, Fax 907/474-7204, iken@ims.uaf.edu
- 2. School of Fisheries and Ocean Sciences, University of Alaska Fairbanks, 245 O'Neill, Fairbanks, AK 99775, USA, Phone 907/474-6332, Fax 907/474-7204, bluhm@ims.uaf.edu
- School of Fisheries and Ocean Sciences, University of Alaska Fairbanks, 245 O'Neill Bldg, Fairbanks, AK 99775, USA, Phone 907/474-7407, Fax 907/474-7204, rgradinger@ims.uaf.edu

Non-invasive, Highly Resolved Observations of Sea Ice Biomass Dynamics: A Link Between Biogeochemistry and Climate

Christopher Krembs University of Washington¹, **Klaus Meiners** Yale University², **Dale P. Winebrenner** University of Washington³

Climatic changes in high latitudes sensitively affect the persistence and dynamic of sea ice. Covering around 12 million sq km, sea ice constitutes an ecologically important, transient interface between the atmosphere and the polar ocean. The buildup of autotrophic biomass inside sea ice commences early in the season in response to the availability of light and nutrients, at a time when productivity in the water is typically low. Its release constitutes a concentrated pulse of energy to winter starved organisms and increases the vertical organic carbon flux. Sea ice primary productivity estimates range between 30% and 50% of the arctic marine primary production. Biomass estimates are, however, based on invasive, scattered ice-core observations of low vertical resolution in particular across the ice-water interface.

A thin pronounced layer of algae at the sea icewater interface spatially occurs where fluctuations of sea-ice mass, energy transfer, and phase transitions are greatest. Due to the extremely transient nature of the ice-water interface, highly temporally resolved data are needed to assess the significance of eventdriven export processes from the ice. The vulnerability of sea ice biomass to temperature anomalies is amplified by meltwater runoff and exposure to the water column. Pelagic populations of grazers respond sensitively to the timing, availability, and distribution of food, such as algae micro-layers at the bottom of the ice. Current field methods lack the resolution to understand the causal relations of short-term sea ice export events and resulting population fluctuations. Sediment traps allow integrated information over time and water volumes, but do not reflect ambient food concentrations at the ice-water interface and hence lack the sensitivity to resolve event-driven deviations from annual means, which matter in the survival of

species.

We describe the seasonal in situ evolution of autotrophic biomass along highly spatially resolved vertical profiles in and across the ice-water interface, by means of a new in situ fluorescence system inside fast-ice of the Chukchi Sea during a seven month deployment. Algae growth commenced very early (January) with distinct colonization patterns leading to a biomass peak at the end of April and export to the water.

Our in situ system illustrates the advantages of a non-intrusive approach in describing the response of biomass to climatic disturbances at the ice-water interface. These achievements lay the foundation of an autonomous biological sea ice buoy information system which integrates with existing arctic climatic and physical sea ice recording systems, allowing a investigation of feedback mechanisms between arctic climate, marine food webs, and biogeochemical fluxes directly below sea ice.

- 1. Polar Science Center, University of Washington, 1013 NE 40th Street, Seattle, WA 98105-6698, USA, Phone 206/685-0272, Fax 206/616-3142, ckrembs@apl.washington.edu
- 2. Department of Geology and Geophysics, Yale University, Box 208109, New Haven, CT 06520-8109, USA, Phone 203/432-6616, Fax 203/432-3134, klaus.meiners@yale.edu
- Polar Science Center, University of Washington, 1013 NE 40th Street, Seattle, WA 98105-6698, USA, Phone 206/543-1393, Fax 206/616-3142, dpw@apl.washington.edu

Using Gray Whales to Track Climate Change in the Alaskan Arctic

Sue Moore NOAA/Alaska Fisheries Science Center¹, **Jacqueline M. Grebmeier** University of Tennessee²

Climate warming has resulted in extreme seasonal retreats and thinning of sea ice in the western Arctic. However, other less obvious effects of warming on arctic marine communities are difficult to discern. Because marine mammals are apex predators in the short food chains common to the Arctic, they can be good indicators of ecosystem response to climate change.

Gray whales, due to their benthic foraging capability, may provide a clear link between atmospheric forcing and the pelagic-benthic coupling processes required to support a dense prey base. To explore this link, a five-day aerial survey was conducted over the Chirikov Basin in the northern Bering Sea during summer 2002. In the 1980s, the Chirikov Basin was a prime gray whale feeding area, with an extremely productive benthic prey community. However, no comprehensive assessments of whale or prey distribution and abundance have occurred since then. The 2002 survey for gray whales revealed restricted distribution in the basin and a three- to seventeen-fold decline in sighting rates compared to the 1980s. Many more whales were seen north of Bering Strait, where the sighting rate was 0.49 whales/km compared with only 0.03 whales/km in the basin. Available measurements of biomass suggest a downturn in prey abundance that began as early as 1983, when estimates of gray whale population size were still increasing.

These data, and reports of hundreds of gray whales feeding in the south-central and northwest Chukchi Sea and southeast of Kodiak Island in the Gulf of Alaska, suggest that benthic communities in the Chirikov Basin may no longer support large aggregations of whales and that gray whales are foraging elsewhere. Since multi-decade, time series data are available for the Chirikov Basin, long-term studies of this area are encouraged to investigate predator-prey responses to changing ocean climate.

- 1. National Marine Mammal Laboratory, NOAA/Alaska Fisheries Science Center, 7600 Sand Point Way NE, Seattle, WA 98115, USA, Phone 206/526-4047, Fax 206/526-6615, sue.moore@noaa.gov
- Department of Ecology and Evolutionary Biology, University of Tennessee, 569 Dabney Hall, Knoxville, TN 37996, USA, Phone 865/974-2592, Fax 865/974-7896, jgrebmei@utk.edu

Commander Islands as the Significant Point for Monitoring Some Dangerous Changes in Beringia Ecosystem

Vladimir F. Sevostianov Commander Islands and BC Nature Protection and Conservation Association

The number of sea otters has dramatically declined during the past seven years in some parts of the Northern Pacific. At this time, we can foresee a catastrophical reduction in the population of sea otters near the Aleutian Islands. They seem to disappear for unknown reasons. Almost the same situation is occurring with Steller sea lions and some other species that are in the top level of the feeding chain. All these facts clearly display that something is drastically wrong with the natural functions in the whole ecosystem of the Bering Sea.

Around the Commander Islands we found biologically productive and diverse marine environments. The main reason for this is the unique combination of geological and hydrological factors around this small area. Also, near the Commander Islands there are huge, active underwater volcanoes. Altogether, these factors form favorable conditions for phyto- and zooplankton which form the base of living for other high range organisms in the ecosystem. Another factor is the biodiversity of seaweed near the coastal line of the islands. It is one of the richest areas for seaweed, by species and biomass, in the world.

So, for natural, historical, economic, and other reasons the unique ecosystem of the North Pacific's Commander Islands is an essential focal point for field expedition work and for conservation projects.

The urgency of the initiatives to be funded has been confirmed many times over by UNESCO. In 1993 the Commander Islands received the status of "Nature Reserve" under Russian Federal Law. In 2002 they received "Biosphere" Status under UNESCO guidelines. We are hopeful (with all documents ready and with UNESCO approval) that in 2003 the Commander Islands will obtain the highest status of "World Nature Heritage Site" under UNESCO. The Commander Islands can serve as an important model and preserve for study of the Bering Sea ecosystem's natural processes, which are now starting to suffer stagnation and collapse. Financial support is needed for a practical course of action in the Commander Islands.

Commander Islands and BC Nature Protection and Conservation Association, PO Box 5482, Victoria, BC V8R 6S4, Canada, Phone 250/598-6898, seaotter3@hotmail.com

A High-Resolution GIS-based Inventory of the West Siberian Peat Carbon Pool

Yongwei Sheng University of California Los Angeles¹, Laurence C. Smith University of California Los Angeles², Glen M. MacDonald University of California Los Angeles³, Konstantine V. Kremenetski Russian Academy of Sciences⁴, Karen E. Frey University of California Los Angeles⁵, Andrei A. Velichko Russian Academy of Sciences⁶, Mary Lee University of California Los Angeles⁷, David W. Beilman University of California Los Angeles⁷

The West Siberian Lowland (WSL) contains the world's most extensive peatlands and a substantial fraction of the global terrestrial carbon pool. Despite its recognition as a carbon reservoir of great significance, the extent, thickness, and carbon content of WSL peatlands have not been analyzed in detail. This paper compiles a wide array of data into a geographic information system (GIS) to create a high-resolution, spatially explicit digital inventory of all WSL peatlands. Detailed physical characteristics for nearly 10,000 individual peatlands (patches) are based on compilation of previously unpublished Russian field and ancillary map data, satellite imagery, previously published depth measurements, and our own field depth and core measurements taken throughout the region during field campaigns in 1998, 1999, and 2000. At the patch level, carbon storage is estimated as the product of peatland area, depth and carbon content. Estimates of peatland area are validated from RESURS-01 satellite images, and peatland depth and carbon content are validated by laboratory analysis of core samples. Through GISbased spatial analysis of the peat areal extent, depth, and carbon-content data, we conservatively estimate the total area of WSL peatlands at 592,440 km², total peat mass at 147.82 Pg, and the total carbon pool at 70.21 Pg C. The uncertainty of this carbon pool is estimated to be -30.03 to 34.48 Pg C, with greatest

uncertainty found in thin northern peatlands. Our analysis concludes that WSL peatlands are more extensive and represent a substantially larger carbon pool than previously thought: previous studies report 9,440,273,440 km² less peatland area and 15.1130.19 Pg less carbon than found in this analysis.

- Department of Geography, University of California Los Angeles, PO Box 951524, Los Angeles, CA 90095-1524, USA, Phone 310/825-1071, Fax 310/206-5976, ysheng@geog.ucla.edu
- Department of Geography, University of California Los Angeles, PO Box 951524, Los Angeles, CA 90095-1524, USA, Phone 310/825-3154, Fax 310/206-5976, Ismith@geog.ucla.edu
- Departments of Geography and Organismic Biology, Ecology, and Evolution, University of California Los Angeles, 405 Hilgard Avenue, Los Angeles, CA 90095-1524, USA, Phone 310/825-2568, Fax 310/206-5976, macdonal@geog.ucla.edu
- Institute of Geography, Russian Academy of Sciences, Staromonetny Street 29, Moscow, 109017 Russia and Department of Geography, University of California, Los Angeles, PO Box 951524, Los Angeles, CA 90095-1524, USA
- 5. Department of Geography, University of California Los Angeles, PO Box 951524, Los Angeles, CA 90095-1524, USA, Phone 310/206-2261, Fax 310/206-5976, frey@ucla.edu
- 6. Institute of Geography, Russian Academy of Sciences, Staromonetny Street 29, Moscow, 109017 Russia
- Department of Geography, University of California, Los Angeles, PO Box 951524, Los Angeles, CA 90095-1524, USA

Seasonal and Non-linear Effects of Experimental Climate Change on High Arctic Ecosystem Carbon Exchange

Heidi Steltzer Colorado State University¹, Jeffrey M. Welker Colorado State University², Patrick Sullivan Colorado State University³

The cold, dry landscapes of the high Arctic are characterized by polar desert, polar semi-desert, and fen ecosystems. In this extreme environment, plant cover increases from less than 30% up to 100% in association with the increased availability of water. The variation in net ecosystem carbon exchange across these ecosystems, and their response to climate change, will depend on the coupling of carbon and water in biological processes, photosynthesis, and respiration, and will be related to plant cover. Clearly, the availability of water and input of energy are critical to the dynamics of high arctic-landscapes. Our research is aimed at understanding the mechanisms controlling carbon exchange through the experimental increase of energy and precipitation inputs to these ecosystems.

This year was the first of a five-year climate manipulation study in a polar semi-desert ecosystem that includes two components: 1) multiple levels of climate warming through increased infrared radiation and 2) a factorial study of warming and increased summer rainfall through weekly additions of water. Our initial results indicate that early in the growing season only an increase in both rainfall and energy led to greater carbon storage. Net carbon flux peaked in mid-July just prior to a natural mid-summer rain event. Following this rain event, ecosystem respiration rates increased and led to decreased carbon fluxes. Water additions no longer affected respiration rates, but did increase gross photosynthetic production in warmed plots. A 2° C warming of the tundra decreased net carbon fluxes, but a 4° C warming did not double this carbon loss. At peak biomass, carbon storage was greatest in fen ecosystems, where warming with open-top chambers increased net carbon fluxes through a decrease in respiration rates. Vegetation cover and species composition affected

ecosystem carbon exchange with the prostrate willow species having a pronounced affect. Based on these results, changes in species composition and inter-annual variation in climate (the timing of large summer rain events) may have the most dramatic effects on ecosystem carbon exchange in response to our climate manipulations.

- Natural Resource Ecology Laboratory, Colorado State University, NESB Building, Fort Collins, CO 80525, USA, Phone 970/491-5724, Fax 970/491-1965, steltzer@nrel.colostate.edu
- Natural Resource Ecology Laboratory, Colorado State University, NESB Building, Fort Collins, CO 80525, USA, Phone 970/491-1796, Fax 970/491-1965, jwelker@nrel.colostate.edu
- Natural Resource Ecology Laboratory, Colorado State University, NESB Building, Fort Collins, CO 80525, USA, Phone 970/491-5630, Fax 970/491-1965, paddy@nrel.colostate.edu

The Impact of Snow-up Timing on Arctic Winter Soil Temperatures

Matthew Sturm USA-Cold Regions Research and Engineering Laboratory-Alaska¹, **Glen E. Liston** Colorado State University², **Charles Racine** USA-Cold Regions Research and Engineering Laboratory³

For ecosystems that are snow-covered during a significant part of the year, variations in the nature and timing of snowpack development can produce large year-to-year differences in the thermal regime of the soil. Here we use continuous snow-ground interface temperature measurements from two consecutive winters taken across a variety of vegetation types on the Seward Peninsula, Alaska, to quantify these differences.

The first winter (2000–01) had an above-average snowpack that was largely in place by November. The second winter had a below-average snowpack that did not develop until January. Interface temperatures the second winter averaged 10° to 20° C lower than the first despite similar air temperature regimes. Moreover, distinct differences in soil thermal regime that developed as a function of different vegetation types the first winter were largely absent in the second. The measurements also show that with increasing canopy height and stem diameter, the thermal regime of the soil is spatially more heterogeneous. The results show that larger changes in winter soil thermal regime can be induced through changes in the timing of the development of the winter snowpack than can be induced through step changes in winter air temperature.

- USA-Cold Regions Research and Engineering Laboratory-Alaska, PO Box 35170, Fort Wainwright, AK 99703-0170, USA, Phone 907/353-5183, Fax 907/353-5142, msturm@crrel.usace.army.mil
- Department of Atmospheric Sciences, Colorado State University, Ft. Collins, CO 80523, USA, Phone 970/491-8220, Fax 970/491-8293, liston@atmos.colostate.edu
- USA-Cold Regions Research and Engineering Laboratory, 72 Lyme Road, Hanover, NH 03755, USA, Phone 603/646-4100, cracine@crrel.usace.army

The Effect of Temperature, Water Content, and Light Intensity and Quality on Nitrogen Fixation in High Arctic Tundra Vegetation

Matthias Zielke University of Tromsø¹, **Rolf A. Olsen** The University Centre in Svalbard², **Bjørn Solheim** University of Tromsø³

Student Poster

Terrestrial primary production in the high Arctic is often limited by low nitrogen content of the soil. Due to general low precipitation in these regions, deposition of nitrogen is not sufficient, and thus, biological nitrogen fixation is a major contributor of the nitrogen-input and thus plays an important role for terrestrial arctic ecosystems. Free-living, moss-associated (epiphytic) and symbiotic (lichen) cyanobacteria are considered to be the main source of biologically fixed nitrogen in polar regions. As with other microbial processes, cyanobacterial nitrogen fixation is also strongly influenced by abiotic factors. In the case of cyanobacteria these factors may be soil water content, soil temperature, and the quality and quantity of solar radiation. Models of future climate predict significant changes in climate conditions in the Arctic, which in turn may affect the cyanobacterial nitrogen-fixation activity.

To understand how possible climate changes might affect nitrogen fixation and primary production in terrestrial arctic ecosystems we measured the longterm effect of enhanced UVB radiation, and the effect of changes in the water, temperature, and light regime on the nitrogen-fixation activity in arctic vegetation on Svalbard, high Arctic. Moss-associated cyanobacteria exposed to experimentally enhanced UVB radiation (representing a 15% ozone depletion) for six years showed a more than 40% reduction of their nitrogen fixation activity compared to controls. Moreover, temperature, soil water content, and light intensity also had a strong and clear effect on the nitrogen fixation activity. However, our results showed that only severe changes in soil temperature and light

Biological Feedbacks: Posters

intensity will have a significant effect on the nitrogen fixation activity in high-arctic soils, whereas even slight changes of the water content may clearly affect this process.

- 1. Department of Biology, University of Tromsø, Tromsø, 9037, Norway, Phone +47-77-664-6607, Fax +47-77-664-6333, matthias.zielke@ib.uit.no
- 2. The University Centre in Svalbard, PO Box 156, Longyearbyen, 9171, Norway, Phone +477-902-3300, Fax +477-902-3301
- 3. Department of Biology, University of Tromsø, Tromsø, 9037, Norway

PHYSICAL FEEDBACKS: PRESENTATIONS

Atmospheric Heat Transport as a Feedback on the Arctic Climate

Cecilia M. Bitz University of Washington¹, **Stephen Vavrus** University of Wisconsin - Madison²

Positive feedbacks unique to the cryosphere are thought to render the Arctic particularly sensitive to anthropogenic climate forcing. But the arctic climate is also subject to tremendous heat influx from lower latitudes via the atmosphere and ocean. In this study we assess the impact of changes in the atmospheric heat transport on the arctic climate, subject to increased greenhouse gas forcing, in several global climate models. We find that by the time carbon dioxide levels double, the heat transport increases by several watts per square meter in nearly every model we examined. The increase is especially great in spring and summer, when it can most easily enhance ice-albedo feedback. The increase is due primarily to an increase in latent heat transport resulting from the increase in the moisture content of the atmosphere at lower latitudes. Transport by sensible heat decreases, owing to a decrease in the meridional temperature gradient, but in most models, it is not enough to compensate for the increase in latent heat transport.

- 1. Polar Science Center, University of Washington, 1013 NE 40th St, Seattle, WA 98105, USA, Phone 206/543-1339, Fax 206/616-3142, bitz@apl.washington.edu
- Center for Climatic Research, University of Wisconsin -Madison, 1225 West Dayton Street, Madison, WI 53706-1695, USA, Phone 608/265-5279, Fax 608/263-4190, sjvavrus@facstaff.wisc.edu

The Role of Surface Albedo Feedback in Climate

Alex Hall University of California Los Angeles

A coarse-resolution coupled ocean-atmosphere simulation where surface albedo feedback is artificially suppressed by prescribing surface albedo is compared with one where snow and sea ice anomalies are allowed to affect surface albedo, as the model was originally designed. Canonical CO_2 -doubling experiments were performed with both models to assess the impact of surface albedo feedback on equilibrium climate response to external forcing. Both models were also run for 1,000 years without external forcing to assess the impact of surface albedo feedback on internal variability and compare it with the feedback's impact on the response to CO_2 doubling.

Sea ice albedo feedback behaves differently in the internal variability and CO₂-doubling contexts. In contrast, snow albedo feedback in the Northern Hemisphere behaves very similarly; a given temperature anomaly in snow-covered regions produces approximately the same change in snow depth and surface albedo whether it was externally forced or internally generated. This suggests the presence of internal variability in the observed climate record is not a barrier to extracting information about snow albedo feedback's contribution to equilibrium climate sensitivity. This is demonstrated in principle in a "scenario run", where estimates of past, present, and future changes in greenhouse gases and sulfate aerosols are imposed on the model with surface albedo feedback. This simulation contains a mix of internal variations and externally forced anomalies similar to the observed record. The snow albedo feedback to the scenario run's climate anomalies agrees very well with the snow albedo feedback in the CO₂-doubling context. Moreover, the portion of the scenario run corresponding to the present-day satellite record is long enough to represent the model's snow albedo feedback in the CO₂-doubling context. This suggests the present-day satellite record could be used to estimate snow albedo feedback's contribution to equilibrium climate sensitivity.

Department of Atmospheric Sciences, University of California Los Angeles, 405 Hilgard Avenue, Box 951565, Los Angeles, CA 90095, USA, Phone 310/206-5253, Fax 310/206-5219, alexhall@atmos.ucla.edu

The Ice/Ocean Interface During Summer: Implications for Ice-Albedo Feedback

Miles G. McPhee McPhee Research Company

An important, perhaps dominant, component of the ice-albedo feedback is absorption of solar energy by the upper ocean when sun angles are relatively high. The basic concept is simple: as solar radiation penetrates open water (or thin ice) with relatively low albedo, temperature of the mixed layer rises. Ocean-toice heat flux increases, enhancing ice melt at the base and exposed edges, creating more low albedo area, increasing energy absorption, and so on. Under certain conditions the effect can be quite dramatic; however, two factors tend to ameliorate the strength of the feedback.

Storage and sequestration of heat in the upper ocean. Melting at the ice/ocean interface occurs by the transfer of heat and salt through thin sublayers adjacent to the interface where molecular effects dominate. Since the molecular diffusivity of salt is smaller than thermal diffusivity (by a factor of about 200), salt controls the rate of melting. In early summer, this allows a more or less steady increase in mixed layer temperature, meaning that a significant fraction of the solar energy entering the upper ocean heats seawater instead of melting ice. Later in the season, much of this stored heat is absorbed by melting ice, but at a time when sun angles are considerably lower, decreasing the albedo feedback effect. From several observational studies, heat and salt transfer processes are relatively well understood and generally incorporated in most numerical models of ice-ocean interaction. Less well understood is the sequestration of heat in the lower part of the early summer mixed layer. This occurs in mid-summer when relatively rapid "flushing" of fresh water from the surface creates a seasonal pycnocline that protects the water below from surface mixing. During the AIDJEX (1975-76) year in the Beaufort Gyre, this trapped summer heat never was recovered, meaning that over the annual cycle, the net ocean heat flux was downward.

Under-ice melt ponds and false bottoms. In summer, fresh meltwater running off at floe edges and percolating through porous, relatively warm ice, collects in concavities under thin ice. Thin layers of fresh ice, called false bottoms, form at the interface between these "under-ice melt ponds" (at 0° C) and the underlying seawater (typically -1.6° C). This reverses the usual temperature gradient at the interface, so that even though seawater is above freezing, the heat flux under false bottoms is often downward. Simple modeling shows that a relatively small areal coverage of false bottoms can significantly decrease the aggregate bulk ocean-to-ice heat transfer. The obvious importance for albedo feedback is that not only do the false bottoms decrease overall transfer of heat from the ocean, but also preferentially protect thin ice from basal melting.

McPhee Research Company, 450 Clover Springs Road, Naches, WA 98937, USA, Phone 509/658-2575, Fax 509/658-2575, mmcphee@starband.net

The Ice-Albedo Feedback in a Changing Climate: Albedos from Today and Reflections on Tomorrow

Donald K. Perovich Cold Regions Research and Engineering Laboratory

The ice-albedo feedback mechanism plays a key role in the heat budget of sea ice and snow in the Arctic. It is a positive feedback that is of great import to climate studies. There has been significant recent progress in defining the key elements of the ice-albedo feedback, in quantifying the feedback, and incorporating improved treatments of the feedback into general circulation models. Recent research has found that the ice-albedo feedback is largely determined by the timing of seasonal transitions, the duration of summer melt, and the evolution of melt ponds. It is typically assumed that a warming climate would mean a longer melt season, with an earlier onset of summer melt and a later freeze-up, more ponded sea ice, and a stronger feedback. These changes could be incorporated into the existing theoretical framework in a straightforward way. It is possible, however, that the changes will be revolutionary, rather than evolutionary. There may be a fundamental change in the nature of the sea ice cover that will cause a profound change in the ice-albedo feedback. There are obvious impacts from a warming climate, such as larger amounts of open water resulting in a decrease in albedo and greater heat input to the system. There are also more subtle consequences, such as those due to enhanced amounts of first-year ice or changes in winter snow accumulation. The impact of more first-year ice on the ice-albedo feedback may depend on the degree of deformation. Deformed first year ice may have morphological properties, and an albedo evolution, similar to multiyear ice. In contrast, undeformed first year ice will have extensive pond coverage, no surface scattering layer, lower albedos, and an accelerated icealbedo feedback. Deeper snow on the sea ice would reduce surface melt early in summer, but would likely result in greater pond coverage and potentially greater surface ablation. A shallow snowpack would retard the formation of melt ponds, resulting in a larger albedo. Changes in the ice-albedo feedback could also impact interactions between the terrestrial and marine

environment with serious consequences. For example, early melting of the terrestrial snowpack would result in significant increases in the total heat input. In coastal regimes, this would hasten the melting of the shorefast sea ice, extending the ice-free period and exposing the coast to more storms and erosion.

Cold Regions Research and Engineering Laboratory, 72 Lyme Road, Hanover, NH 03755, USA, Phone 603/646-4255, Fax 603/646-4644, perovich@crrel.usace.army.mil

A Data-Model Comparison Study of the Arctic Ocean's Response to Annular Atmospheric Modes

Bruno Tremblay Columbia University¹, **Robert Newton** Columbia University², **Peter Schlosser** Columbia University³

A simple model simulating the basin-scale barotropic response of the Arctic Ocean to changes in the North Atlantic Oscillation (or Arctic Oscillation) is presented. The model distills concepts developed by Hunkins, Proshutinsky and others into an analytic calculation of the balance between inputs of vorticity to the surface of the Arctic Ocean and their dissipation within the ocean-ice system. The results of the model are compared with tide-gauge data from various coastal stations and with a new synthesis of isotope tracer data collected during the past fifteen years. The observations and theory are applied to the problem of freshwater storage in and export from the Arctic Ocean. Using this simple model and preliminary 3-D coupled ice-ocean model simulations (validated against tracer and sea-surface height observations) we discuss potential links between atmospheric variability, Arctic Ocean dynamics, and the export of freshwater to the Nordic Seas.

- 1. Ocean and Climate Physics, Lamont-Doherty Earth Observatory, Columbia University, PO Box 1000, 61 Rt 9W, Palisades, NY 10964-8000, USA, Phone 845/365-8767, Fax 845/365-8736, tremblay@ldeo.columbia.edu
- Lamont-Doherty Earth Observatory, Columbia University, PO Box 1000, 61 Rt 9W, Palisades, NY 10964-8000, USA, Phone 845/365-8686, bnewton@ldeo.columbia.edu
- 3. Lamont-Doherty Earth Observatory, Columbia University, PO Box 1000, 61 Route 9W, Palisades, NY 10964-8000, USA, Phone 845/365-8707, Fax 845/365-8155, peters@ldeo.columbia.edu

The Influence of Cloud Feedbacks on Arctic Climate Change

Stephen Vavrus University of Wisconsin

By greatly affecting radiative fluxes at the surface and the top of the atmosphere, clouds exert a strong influence on modern climate and can be expected to play an important role in shaping future climates. To investigate the impact of clouds under greenhouse forcing, a global climate model is run with and without cloud feedbacks in a 2 x CO₂ scenario. The prognostic cloud changes in the standard simulation enhance greenhouse warming at all latitudes, accounting for one-third of the global warming signal. This positive feedback is most pronounced in the Arctic, where approximately 40% of the warming is due to cloud changes. The strong cloud feedback in the Arctic is caused not only by local processes but also by cloud changes in lower latitudes, where positive top-of-the-atmosphere cloud radiative forcing (CRF) anomalies are larger. The extra radiative energy gained in lower latitudes is transported dynamically to the Arctic via moist static energy flux convergence. The results presented here demonstrate the importance of remote impacts from low- and middle-latitudes for arctic climate change.

Center for Climatic Research, University of Wisconsin, 1225 W. Dayton Street, Madison, WI 53511, USA, Phone 608/265-5279, Fax 608/263-4190, sjvavrus@wisc.edu

PHYSICAL FEEDBACKS: POSTERS

Using a Spatially Distributed Model to Characterize the Influence of Permafrost on Hydrological Processes

William R. Bolton University of Alaska Fairbanks¹, Larry D. Hinzman University of Alaska Fairbanks², Scott Peckham University of Colorado³, Douglas L. Kane University of Alaska Fairbanks⁴, Kenji Yoshikawa University of Alaska Fairbanks⁵

Student Poster

In the sub-arctic environment, the presence or absence of permafrost is a strong factor in controlling both soil moisture dynamics and hydrology. Soil moisture, which displays a high spatial and temporal variability, is an important variable in understanding and predicting a large number of processes including landatmosphere interactions, permafrost aggradation/ degradation, and fire frequency and severity. In order to understand and predict ecosystem response to a changing climate and resulting feedbacks, it is critical to quantify the interaction of soil moisture and meteorology as a function of climatic processes, landscape type, and vegetation.

The primary goal of our research is to describe, simulate, and predict soil moisture dynamics and all other hydrologic processes everywhere throughout a sub-arctic watershed. The model we are developing will be used as a tool to better understand the effects of vegetation and soil type, presence or absence of permafrost, the amount and timing of precipitation, and disturbance (such as wildfire) on soil moisture dynamics. Three small sub-basins of the Caribou-Poker Creeks Research Watershed (CPCRW), located 48 km north of Fairbanks, Alaska (65°10'N, 147°30'W), are the areas selected for study. These small subbasins, which are underlain with approximately 3%, 19%, and 53% permafrost, are simulated using the TopoFlow hydrologic model to explore differences in permafrost versus non-permafrost areas.

The TopoFlow model is a process-based, spatially distributed numeric model developed to simulate soil moisture dynamics and other hydrologic processes. This model can be used to simulate spatially distributed processes, such as soil moisture dynamics or snowmelt, as well as point measurements such as stream flow within the model domain. Simulation results reflect many of the distinguishing characteristics of the sub-arctic environment, including the representation of discontinuous permafrost, distributed vegetation types, and a groundwater flow.

- 1. Water and Environmental Research Center, University of Alaska Fairbanks, PO Box 755860, Fairbanks, AK 99775, USA, Phone 907/474-7975, Fax 907/474-7979, ftwrb@aurora.alaska.edu
- 2. Water and Environmental Research Center, University of Alaska Fairbanks, PO Box 755860, Fairbanks, AK 99775-5860, USA, Phone 907/474-7331, Fax 907/474-7979, ffldh@uaf.edu
- Institute of Arctic and Alpine Research, University of Colorado, Campus Box 450, Boulder, CO 80309-0450, USA, Phone 303/492-6752, Fax 303/492-6388, Scott.Peckham@Colorado.edu
- Water and Environmental Research Center, University of Alaska Fairbanks, PO Box 755860, Fairbanks, AK 99775-5860, USA, Phone 907/474-7808, Fax 907/474-7979, ffdlk@uaf.edu
- Water and Environmental Research Center, University of Alaska Fairbanks, PO Box 755860, Fairbanks, AK 99775-5860, USA, Phone 907/474-6090, Fax 907/474-7979, ffky@uaf.edu

Covariability in Arctic Climate Variables: Observations and Model Simulations

Yonghua Chen Rutgers University¹, James R. Miller Rutgers University², Jennifer A. Francis Rutgers University NASA³, Gary L. Russell NASA⁴, Filipe Aires⁵

Student Poster

The complex interactions among climate variables in the Arctic have important implications for potential climate change, both globally and locally. Modeling has many advantages for studying these interactions. In addition to the traditional approach of validating individual variables with observed fields, we demonstrate that a comparison of covariances among interrelated parameters from observations and GCM output provides a tool to evaluate the realism of modeled relationships among variables. We analyze and compare a combination of conventional observations, satellite retrievals, and GCM simulations to examine some of these relationships.

The results at daily and monthly scales are shown in this paper as well as the temporal and spatial pattern of the relationships. It shows that the highest correlations between daily changes in pairs of variables for all three data sets occur between surface temperature and downward longwave flux, particularly in winter. There is less variability in GCM output; in part, because there is greater spatial averaging. Although the satellite products can be used to examine some of these relationships, additional work may be needed to ensure consistency between changes in radiative components of the energy budget and other retrieved quantities. The GCM's relationships between variables agree well with in situ observations, which provides some confidence that the GCM's representation of present-day climate is reasonable in high northern latitudes.

 Institute of Marine and Coastal Sciences, Rutgers University, 71 Dudley Road, New Brunswick, NJ 08901, USA, Phone 732/932-3704, chen@imcs.rutgers.edu

- Institute of Marine and Coastal Sciences, Rutgers University, 71 Dudley Road, New Brunswick, NJ 08901, USA, Phone 732/932-6555, miller@imcs.rutgers.edu
- Institute of Marine and Coastal Sciences, Rutgers University, 71 Dudley Road, New Brunswick, NJ 08901, USA, Phone 732/708-1217, Fax 732/872-1586, francis@imcs.rutgers.edu
- Goddard Institute for Space Studies, NASA, 2880 Broadway, New York, NY 10025, USA, Phone 212/678-5547, grussell@giss.nasa.gov
- Goddard Institute for Space Studies, NASA, 2880 Broadway, New York, NY 10025, USA, Phone 212/678-5549, faires@giss.nasa.gov

Fram: A New Basin Scale Model of Sea Ice Dynamics

Max Coon NorthWest Research Associates

Sea ice is a central element in the Earth's climate system. In order to understand past climatic variability and to improve our predictive capabilities, modeling efforts must include a realistic representation of sea ice. Here we will describe a multi-year effort funded by Mineral Management Services (MMS) and NASA to implement, test, and validate a new sea ice dynamics model. The model will treat the ice cover as an anisotropic elastic/plastic strain-hardening material in the permanent ice pack, and will include the correct frazil/pancake behavior in the marginal ice zone. The two striking facts about present ice dynamics models are that they: 1) do not reproduce the oriented fracture patterns of openings and closings in the pack, and 2) do not accurately model the effects of frazil/pancake ice formation in the marginal zone. These two areas produce a) the most ice growth, b) the most turbulent heat flux to the atmosphere, c) the most salt flux to the ocean, and d) the most energy dissipation due to slippage, ridging, and rafting. Existing sea ice models have shown limited success for predicting the degree to which any given lead will open for prescribed, or even observed, forcing conditions. These shortcomings will be addressed in the new model.

The development of a new sea ice dynamics model is facilitated by two significant developments that will allow for the accurate prediction of lead orientation and the magnitude of lead opening. First, large-scale motion data for specified material points on the arctic ice cover, derived from satellite data, are now available. Second, theoretical and numerical procedures have been recently developed for describing crack formation through the use of decohesive crack models. The important aspect of such models is that the existence, as well as the orientation and the opening or closing of cracks, are predicted through the use of the same variables for which measurements on the arctic sea ice have been obtained. A proposed data assimilation procedure (to keep the model on track as far as lead orientations and ice concentrations) would help constrain the simulation

results for operational model application. This proposed program will set the stage for significant advancement in the modeling and understanding of the Arctic and Southern Ocean sea ice covers.

NorthWest Research Associates, Bellevue, WA 98007, USA, Phone 425/644-9660, Fax 425/644-8422, max@nwra.com

Evaluation of the True Ice Mass in the Arctic Ocean

Nikolay Doronin "EcoShelf" Company

The sea ice is an important component of the heat- and freshwater balance of the Arctic Ocean. Mean export of the ice through the Fram Strait is estimated at 2,900 km³/year. Its inter-annual variability reaches 700 km³. These values have been obtained by monitoring the ice draft with the help of moored upward-looking sonars.

It is important to note that volume parameters do not exactly characterize the true ice mass, which is a component of the heat- and freshwater balance. A considerable part of the ocean area is covered with ridged ice. In the process of ridging, ice floe fragments are frozen together with empty spaces in between. The real share of emptiness can be determined by drilling of the ridges.

In practical application the task of evaluation of the true ice mass was aimed at determination of ice load on offshore oil platforms. For that purpose, in the Barents Sea region and in the region of the Sakhalin shelf during the past ten years, a series of expeditions have been carried out. Direct observations of the morphology of ice formations have been fulfilled. With the help of airborne stereo photography the area covered with ridged ice, ridge height and width have been determined. Directly on the ice these measurements were validated by contact methods. Expeditions deployed on the ice measured the draft of pressure ridges, width of the keel, and angles of sail and keel.

To determine consolidation of the ice in the pressure ridge a special electric thermal drill has been designed. Presence of empty spaces has been recorded by drilling speed.

These field measurements suggested it was possibile to develop an empirical model of the pressure ridge and to evaluate the correlation between its volume and true ice mass. It was found that ice consolidation in the pressure ridge had remarkable inter-annual variability and strongly depended on regional conditions, ice dynamics, freezing speed, and other factors. However, in both the Barents Sea region and the Sakhalin Shelf, accounting for empty spaces in ridges gave considerable correction in evaluation of the total ice mass. For ridges 5–8 m thick up to 30% of the volume was empty. Therefore we can conclude that geometrical characteristics obtained by remote sensing give an overestimated volume of sea ice.

It is important to note that described measurements have been carried out in the regions covered with the first-year ice. For climatic tasks it is necessary to determine consolidation in the pressure ridges on multi-year ice, which covers most parts of the Arctic Basin.

"EcoShelf" Company, PO Box 880, St. Petersburg, 199048, Russia, Phone +7-812-115-5611, Fax +7-812-118-7520, office@ecoshelf.ru

The Role of Sea Ice Mechanics and Deformation in Arctic Climate Change

William D. Hibler III University of Alaska Fairbanks¹, **Erland M. Schulson** Dartmouth College²

Spatial and temporal variations in sea ice deformation are largely controlled by ice mechanics. In turn, ice mechanics and associated formation of leads and ridges control the thickness distribution and, hence, the ice mass balance, the heat flux between the ocean and the atmosphere, and the oceanic salt flux.

As a consequence, ice mechanics provides an important physical feedback between the ice thickness distribution and environmental change. This poster will discuss a variety of feedbacks, ranging from inertial and tidal variability in sea ice deformation to the role of ice dynamics in climate warming. In addition, it will show evidence from the field and from the laboratory of scale-independent failure processes which are important to high-resolution atmosphereice-ocean modeling.

- 1. International Arctic Research Center/Frontier, University of Alaska Fairbanks, USA, Phone 907/474-7254, billh@iarc.uaf.edu
- 2. Thayer School of Engineering, Dartmouth College, 8000 Cummings Hall, Hanover, NH 03755, USA, Phone 603/646-2888, Fax 603/646-3856, erland.schulson@dartmouth.edu

Freshwater Budgets

Marika M. Holland NCAR¹, Joel Finnis University of Colorado²

The arctic freshwater cycle is important for global climate because of its possible influence on deep water formation in the sub-arctic seas. A characterization of the climatological state and variability in arctic freshwater budgets is a necessary first step for examining the global implications of the arctic hydrological cycle. Coupled general circulation models are useful tools for investigating these processes because they provide complete self-consistent data sets of the relevant fields.

In this study, the mean state and variability of the components of the arctic freshwater budget from a 1,000-year integration of the Community Climate System Model, version 2, are presented. From a comparison to the available observations, it appears that the model has a reasonable simulation of the arctic hydrological cycle. We discuss possible mechanisms that drive variations in the budget terms. In particular, the influence of large-scale modes of variability, such as the Arctic Oscillation, are investigated. Results from a climate-change integration with increasing atmospheric CO₂ levels are also shown and illustrate possible future changes in the arctic hydrological system. Preliminary results on possible feedbacks of the arctic freshwater cycle on the global thermohaline circulation are also discussed.

- 1. Climate and Global Dynamics Division, NCAR, PO Box 3000, Boulder, CO 80307, USA, Phone 303/497-1734, Fax 303/497-1700, mholland@ucar.edu
- 2. Program in Atmosphere and Ocean Sciences, University of Colorado, Campus Box 216, Boulder, CO 80309, USA, Phone 303/492-6633, Fax 303/492-1149, Joel.Finnis@Colorado.edu

Variability in Simulated Arctic An Eddy-admitting Global Iceocean Simulation

Elizabeth C. Hunke Los Alamos National Laboratory¹, Mathew Maltrud Los Alamos National Laboratory², Rainer Bleck Los Alamos National Laboratory³

Physical oceanographers have determined that the downwelling limbs of the thermohaline circulation occur in relatively few places in the global ocean, notably in the Greenland, Labrador, and Mediterranean Seas and a few locations around the Antarctic continent. Except for the Mediterranean, all of these locations are at least seasonally affected by the presence of sea ice.

Recent modeling work at Los Alamos National Laboratory has focused on factors affecting the global thermohaline circulation. Here we present an eddy admitting simulation of the global ocean circulation using an ice-ocean coupled model. The simulation features a vigorous thermohaline circulation with global mass and heat transports that agree well with observational estimates, and it provides a consistent picture of the freshwater fluxes through the Arctic Ocean and its marginal seas. Net downwelling occurs near the sea ice edge in selected areas.

- 1. Fluid Dynamics Group, Theoretical Division, Los Alamos National Laboratory, MS-B216, Los Alamos, NM 87545, USA, Phone 505/665-9852, Fax 505/665-5926, eclare@lanl.gov
- 2. Fluid Dynamics Group, Theoretical Division, Los Alamos National Laboratory, MS-B216, Los Alamos, NM 87545, USA, Phone 505/667-9097, Fax 505/665-5926, maltrud@lanl.gov
- 3. Earth and Environmental Sciences Division, Los Alamos National Labs, Mail Stop B296, Los Alamos, NM 87545, USA, Phone 505/665-9150, bleck@lanl.gov

Field Studies on Basin-Scale Water Balance on North Slope, Alaska

Danielle C. Kitover University of Alaska Fairbanks¹, **Douglas L. Kane** University of Alaska Fairbanks², **Rob Gieck** University of Alaska Fairbanks³, **Larry Hinzman** University of Alaska Fairbanks⁴

Student Poster

Hydrology acts as acritical link among land, ocean, and atmosphere. Therefore, to better understand the changing environment, with a specific focus on global warming, hydrological processes may serve as the greatest purveyors of such knowledge. Using the boundaries of a given watershed, the hydrologic cycle can be represented in measurable components (generally they are runoff, precipitation, evapotranspiration (ET), and subsurface and surface storage) by the water balance equation. This is the core of understanding a regional environment because its changes are reflected in the inputs/outputs at a watershed boundary. Moreover, research has reported that the Arctic is the most susceptible to a changing climate. Combined, the above interests have given fuel to study watersheds specific to the arctic and subarctic regions.

On the North Slope of Alaska, water balance studies have been conducted on selected sub-watersheds of the Kuparuk River basin, from as early as 1985. For the headwater basins, limited surface and subsurface storage of water can be assumed with little error and therefore the inputs (snowmelt and rainfall) and outputs (runoff and evapotranspiration) are accounted for with relatively less error compared with watersheds with either/both surface and subsurface storage. Further interpretation reveals snow and ice have a significant influence on the water balance. For the studied watersheds in the Kuparuk region, more than half of the runoff is generated from snowmelt. During extreme years, over 90% was due to snowmelt. Because these events yield half the yearly discharge volume, snowmelt is expectedly the peak runoff event.

Recent rain events in the Kuparuk River basin have shown summer storms to produce the peak flow on record.

In addition to studying snow and ice effects on the water balance, evapotranspiration usually accounts for most of the water loss during the summer months. However, ET activity may vary over the Kuparuk basin, depending on moisture availability and local conditions. Although studying such regions in the Kuparuk basin continues to provide insight into the hydrologic activity of an arctic watershed, this only allows a regional understanding. To study environmental change in the polar regions, it is necessary to conduct intercomparisons of research watersheds across the pan-arctic. Subsequently, a compilation of water balance data has been initiated from additional research watersheds from around the circumpolar region. This effort will aid in integrating arctic basins on a larger scale and their hydrologic responses to a changing climate.

- 1. Water and Environmental Research Center, University of Alaska Fairbanks, PO Box 755860, Fairbanks, AK 99775-5860, USA, Phone 907/474-2715, Fax 907/474-7979, ftdck@uaf.edu
- 2. Water and Environmental Research Center, University of Alaska Fairbanks, PO Box 755860, Fairbanks, AK 99775-5860, USA, Phone 907/474-7808, Fax 907/474-7979, ffdlk@uaf.edu
- 3. Water and Environmental Research Center, University of Alaska Fairbanks, PO Box 755860, Fairbanks, AK 99775-5860, USA, Phone 907/474-6558, Fax 907/474-7979, fnreg@uaf.edu
- 4. Water and Environmental Research Center, University of Alaska Fairbanks, PO Box 755860, Fairbanks, AK 99775-5860, USA, Phone 907/474-7331, Fax 907/474-7979, ffldh@uaf.edu

The Physical and Hydrological Impacts of a Wildfire on an Arctic Tundra Ecosystem, Seward Peninsula, Alaska

Stefan Kooman University of Alaska Fairbanks¹, **Larry D. Hinzman** University of Alaska Fairbanks²

Student Poster

Alaska is a fire-dominated ecosystem differing from the northern forests of the continental U.S. and Canada in many important aspects. The fire-prone areas of Alaska are primarily in the interior boreal forest region. The discontinuous nature of the permafrost distribution tends to promote a mosaic of vegetation types with dense forests of fire-prone black spruce and thick organic layers developing in permafrost areas that have not burned in recent history. Fires also occur, on a lower frequency, in the treeless tundra regions of the Seward Peninsula and Yukon Kuskokwim Delta. Although the cause is unknown, fire records demonstrate a marked positive trend in the numbers of fires over the past fifty years in the tundra regions of the Seward Peninsula.

Arctic and boreal ecosystems are an important part of the Earth system as they occupy 22% of the land surface. Global circulation models (GCM) indicate that global change will be most noticeable in the Northern Hemisphere. Increased air temperatures are likely to influence vegetation type and the distribution of permafrost. Changes in arctic ecosystems may have consequences for regional and global climate. Global change will probably cause an increase in wildfire return frequency. Wildfires may have drastic impacts on short-term (albedo, evapotranspiration, carbon dioxide flux) as well as long-term effects (transition in ecosystem, carbon dioxide flux, active-layer thickness). Effects of wildfires on ecology (vegetation changes and recovery), hydrology (soil moisture dynamics, surface energy balance) and physics (active-layer changes) on boreal ecosystems have been investigated. However, the hydrological impacts of wildfires on arctic tundra are less understood.

Meteorological stations with extensive soil instrumentation are operated on the Seward Peninsula in four locations. One of these stations was destroyed in a severe fire in August 2002, resulting in a loss of instrumentation. This created, however, a unique opportunity to monitor the changes of this arctic tundra system following a fire. The damaged equipment was replaced within a few months. A nearly continuous four-year record before, and almost one year of measurements after the fire has been collected.

The impact of fire on an arctic tundra ecosystem with respect to surface energy balance, subsurface thermal regime, and soil moisture dynamics is being investigated. The study characterizes the influence of burn severity on short-term impacts and consequences for long-term recovery. Additional distributed measurements of subsurface moisture and temperature are utilized to investigate the influence of burn severity. Preliminary results will be presented.

- 1. Water and Environmental Research Center, University of Alaska Fairbanks, PO Box 755860, Fairbanks, AK 99775-5860, USA, Phone 907/474-2758, Fax 907/474-7979, fnsk1@uaf.edu
- 2. Water and Environmental Research Center, University of Alaska Fairbanks, PO Box 755860,Fairbanks, AK 99775-5860, USA, Phone 907/474-7331, Fax 907/474-7979, ffldh@uaf.edu

Laboratory-Based Studies of the Physical and Biological Properties of Sea Ice: A Tool for Understanding Physical Processes and Feedback Mechanisms in the Arctic

Bonnie Light University of Washington¹, **Christopher Krembs** University of Washington²

Laboratory-based studies of the physical and biological properties of sea ice are an essential tool for understanding interactions between the structure of the ice, the biological communities it supports, and the partitioning of shortwave radiation at the atmosphereice-ocean interfaces. Environmentally controlled studies promote improved understanding of the impact of climatic variability on sea ice properties and ice-dependent ecological processes. Experiments spanning a wide range of environmental conditions can help identify feedback mechanisms between physical and biological processes and their response to climate fluctuations, both established and postulated.

Climatically sensitive processes that occur across the atmosphere-ice-ocean interfaces can determine surface radiative energy fluxes and the transfer of nutrients and mass across these boundaries. High temporally and spatially resolved laboratory analyses over a wide range of environmental conditions lend insight to the physics that drive these transfer processes. Sensitive detection techniques and in situ measurements not feasible in the field can be used to study natural sea ice core samples and laboratorygrown ice. Such experiments yield insight on smallscale processes from the microscopic to the meter scale and can be powerful interdisciplinary tools.

- 1. Polar Science Center, Applied Physics Laboratory, University of Washington, Box 355640, Seattle, WA 98105, USA, Phone 206/543-9824, Fax 206/616-3142, bonnie@apl.washington.edu
- Polar Science Center, Applied Physics Laboratory, University of Washington, Box 355640, Seattle, WA 98105, USA, Phone 206/685-0272, Fax 206/616-3142, ckrembs@apl.washington.edu

Improving Arctic Snow-related Features Within Regional Climate Models

Glen E. Liston Colorado State University¹, **Matthew Sturm** Cold Regions Research and Engineering Laboratory-Alaska²

Regional climate models currently being applied to the Arctic typically use relatively simple snow energyand mass-balance accounting procedures for their snow evolution representations. Three snow-related deficiencies have been identified that are generally common among these models. These are: 1) unrealistic subgrid-scale snow distribution representations, 2) no accounting for blowing-snow sublimation, and 3) an oversimplified representation of snow-vegetation interactions.

To develop parameterizations or submodels to correct these three deficiencies, and their interactions with each other, we have implemented a collection of field-based observations and off-line atmospheresnow-vegetation interaction models. We used this collection of observations and models to improve our understanding of the governing Earth-system components, and to develop improved representations of those components and associated processes within the context of ClimRAMS, a climate version of the Regional Atmospheric Modeling System (RAMS). Testing and validation simulations were performed over Northwestern Alaska. Ultimately, the improved modeling system will be able to address issues related to potential future arctic climate system changes, such as regional temperature and precipitation changes, and increases in arctic shrub stature and abundance.

- Department of Atmospheric Sciences, Colorado State University, Ft. Collins, CO 80523, USA, Phone 970/491-8220, Fax 970/491-3314, liston@atmos.colostate.edu
- Cold Regions Research and Engineering Laboratory-Alaska, PO Box 35170, Fort Wainwright, AK 99703-0170, USA, Phone 907/353-5183, Fax 907/353-5142, msturm@crrel.usace.army.mil

Assimilation of Satellite Ice Concentration Data in a Coupled Ice-Ocean Model for the Arctic Ocean, Using the Ensemble Kalman Filter

Julia B. Rosanova Nansen International Environmental and Remote Sensing Center

Climate modeling allows to determine, analyse, and forecast climate variability. However, for model forcing, running, and validation one needs various input data. Such data can be provided by in situ and remote measurements. In many cases, satellite sensors provide needed data of temporal and spatial resolutions and coverage. Moreover, satellite data can be used for model performance improvement using assimilation procedures that provide integration of satellite and any other observational data into numerical models.

Sea ice is an important component of the highlatitude climate system. The presence of sea ice significantly affects the sea surface density, and exchanges of heat, moisture, and momentum between the ocean and atmosphere. Assimilation of sea ice concentrations in coupled ice-ocean model is an interesting approach to improving model results affected by deficiencies (e.g., model resolution and model physics), which should make forecasts more reliable.

An implementation of the Ensemble Kalman Filter (EnKF) with a coupled ice-ocean model is presented in this study. The model system consists of the HYbrid Coordinate Ocean Model (HYCOM) coupled with a dynamic-thermodynamic model using the Elastic-Viscous-Plastic (EVP) rheology. The observed variable is ice concentration from passive microwave sensor data (SSM/I).

The results have shown that the assimilation of ice concentration has the desired effect of reducing the difference between observations and model. Comparison of the assimilation experiment with a free-run experiment shows that there are large seasonal differences. The assimilation scheme provides updating other variables contained in state vector, such as ice thickness, ocean upper-layer temperature, and salinity. Assimilation has the strongest impact close to the ice edge, where it ensures a correct location of the ice edge throughout the simulation.

Nansen International Environmental and Remote Sensing Center (NIERSC), 26/28 Bolshaya Monetnaya Street, Saint Petersburg, 197101, Russia, Phone +781-223-4392, Fax +781-223-4386, juia.rosanova@niersc.spb.ru Meeting and Mixing of Waters of the Arctic Ocean and the Nordic Seas North of Fram Strait and Along the East Greenland Current: Interpretations of the Arctic Ocean-02 Oden CTD Observations

Bert Rudels Finnish Institute of Marine Research¹, **Göran Björk** Göteborg University², **Johan Nilsson** University of Washington³, **Peter Windsor** Woods Hole Oceanographic Institution,⁴, **Irene Lake** University of Washington⁵, **Christian Nohr** Göteborg University⁶

As a part of the Arctic Ocean 2002 programme, the Swedish ice breaker *Oden*, in spring, made an oceanographic survey of the East Greenland Current from north of Fram Strait to south of Denmark Strait, while RV *Knorr* of Woods Hole operated in the ice free parts of the Greenland, Iceland, and Norwegian Seas. The work on *Oden* concentrated on water mass processes in ice-covered waters and on the interactions between the waters of the Arctic Ocean and the Nordic Seas. The CTD observations made on *Oden* are discussed.

The observations show the formation of dense bottom water in Storfjorden; the cooling of Atlantic water entering the Arctic Ocean; the formation of the embryo halocline water by the melting of sea ice on top of the Atlantic inflow; the meeting and mixing of arctic and Nordic seas water masses in Fram Strait; the evolution of the East Greenland Current along the Greenland continental slope; and changes in the overflow plume as it sinks down the slope into the deep Irminger Sea.

- 1. Finnish Institute of Marine Research, Lyypekinkuja 3A, PO PL33, Helsinki, FIN-00931, Finland, Phone +35-896-139-4428, Fax +35-896-323-1025, rudels@fimr.fi
- 2. Department of Oceanography, Göteborg University, Box 460, Göteborg, S-40530, Sweden
- 3. Department of Meteorology/Oceanography, Stockholm University, Stockholm, S-10691, Sweden

- 4. Woods Hole Oceanographic Institution, Woods Hole, MA 02543, USA
- 5. Department of Meteorology/Oceanography, Stockholm University, Stockholm, S-10691, Sweden
- Earth Sciences Center Oceanography, Göteborg University, Box 460, Göteborg, SE-405 30, Sweden, Phone +46-317-773-2887, Fax +46-317-732-8888, chno@oce.gu.se

The Ocean-Atmosphere-Sea Ice-Snowpack (OASIS) Project

Paul B. Shepson Purdue University¹,
Paty Matrai Bigelow Laboratory²,
Leonard A. Barrie World
Meteorological Organization³, Jan W.
Bottenheim Environment Canada⁴

Recent measurements in the Arctic and in Antarctica indicate that there is significant chemical species exchange between snowpacks, sea ice, and the atmosphere. A number of highly photochemically active gases (e.g., formaldehyde, oxides of nitrogen, and molecular halogens) are emitted from sunlit snowpacks into the overlying atmosphere. These species are important free radical precursors that influence the oxidizing capacity of the atmosphere. The emission of molecular halogens is believed to initiate a halgen-atom mediated chain reaction that destroys lower atmospheric ozone at the time of polar sunrise.

Research to understand surface ozone depletion chemistry led to the discovery that it is perturbing the biogeochemical cycle of many elements such as mercury, and that ozone depletion chemistry is likely to have a significant impact on radiative transfer in the atmospheric layer near the surface, with important consequences on the air-sea exchange of biologically mediated compounds. Although we have learned much in the past 5-10 years, this area of inquiry still represents one of substantial unknowns and environmental importance. A workshop was conducted in November of 2002, aimed at addressing the state of this area of inquiry, and to delineate the current important unknowns. This workshop has led to the development of a new project aimed at studies of Ocean-Atmosphere-Sea Ice-Snowpack interactions in the Arctic, known as OASIS. In this presentation, we will discuss the science and objectives of OASIS, as currently defined.

 Chemistry, and Earth and Atmospheric Sciences, Purdue University, 560 Oval Drive, West Lafayette, IN 47907, USA, Phone 765/494-7441, Fax 765/496-2874, pshepson@purdue.edu

- Bigelow Laboratory, PO Box 475, Boothbay Harbor, ME 04575, USA, Phone 207/633-9614, Fax 207/633-9641, pmatrai@bigelow.org
- Atmospheric Research and Environment Programme, World Meteorological Organization, 7 bis, Avenue de la Paix, PO Box 2300, CH-1211, Geneva, Switzerland, Phone +41-22 730 82, Fax +41-22-730-8049, barrie_L@gateway.wmo.ch
- Meteorological Service of Canada, Environment Canada, 4905 Dufferin Street, Toronto, Canada, Phone 416/539-4838, Fax 416/739-5704, jan.bottenheim@ec.gc.ca

Possible Feedbacks on Arctic Cloud Formation: Can the Arctic Biosphere Affect the Melting of the Ice?

Michael Tjernström Stockholm University¹, **Caroline Leck** Stockholm University²

Boundary layer clouds are an important factor affecting the energy balance at the surface in the Arctic. In contrast to the mid-latitude oceans, lowlevel clouds are a warming factor for the Arctic Ocean through most of the year. During winter, the effects of low-level clouds are the single most important local factor determining the stability of the lower troposphere. Clouds modulate the energy balance at the surface with amplitudes far larger than those imposed by an enhanced greenhouse effect. In summer, with larger cloud fractions, changes in the microphysics of clouds-more small, or fewer large droplets-can alter their radiative properties for solar radiation. Formation of clouds requires the presence of small airborne particles, Cloud Condensation Nuclei or CCN. While the amount of water in a cloud is determined by the thermodynamic and dynamic properties of the atmosphere (e.g., temperature, moisture, and vertical motions and mixing), the number of droplets is regulated by the abundance of CCN. With many CCN the condensed water is distributed over many small droplets, rather than over a few large ones. This in turn makes the cloud look "whiter," thus reflecting more solar radiation back to space.

Where then do these particles come from? There are obviously anthropogenic sources, related to burning of fossil fuels. Such sources are mainly located in industrial areas at large distances from the central Arctic. There are also natural sources; for example, breaking wind-driven ocean waves generate a spray of sea-salt particles that are effective CCN. These are probably of smaller importance in the central Arctic, since the fraction of open sea is small. A large natural source is due to biological activity: grazing of algae by zooplankton generate a gas called DMS; its sulfur becomes oxidized in the atmosphere to sulfate particles. The latter is a dominant source in the summertime arctic marginal ice zone. However, as these particles become CCN while traveling in over the pack ice, they will become parts of cloud droplets that eventually are deposited at the surface by gravitational settling or precipitation, and the particles are lost forever. The farther in over the pack ice the air gets, the less CCN remain in the air, which affects the properties of arctic clouds, making them "grayer" than their mid-latitude counterparts. These processes are poorly described in current climate models.

Can climate change alter the arctic system such that more biogenic particles are produced locally by, for example, opening larger areas of open water? Are there other processes that produce biogenic aerosols locally? Will such an enhanced local production of CCN in the central Arctic Ocean act as a negative feedback, producing brighter clouds that reflect more solar radiation back to space? The Arctic Ocean Experiment 2001 (AOE-2001) on the Swedish icebreaker *Oden* was launched to take in situ measurements of atmospheric chemistry, aerosols, and boundary-layer structure during summer 2001, to help answer these questions. We found clear evidence that local aerosol production at the ocean surface occurred even when the ice fraction was rather large. In addition to formation of new, very small particles, we also found evidence of new and moderately large aerosols direct from open leads, containing bacteria and viruses. These were very similar to particles sampled from the biogenic surface film on the open leads. The boundary-layer structure was also relatively well mixed in the lowest 100s of meters, but often capped by a very strong inversion. This would facilitate mixing of surface-generated aerosols through the boundary layer, but inhibit entrainment of aerosols or aerosol precursor gases from distant sources, longrange transported in the free troposphere.

- 1. Department of Meteorology, Stockholm University, Arrhenius Lab, 106 91 Stockholm, Stockholm , SE-106 91, Sweden, Phone +46-816-3110, Fax +46-815-7185, michaelt@misu.su.se
- 2. Department of Meteorology, Stockholm University, Arrhenius Lab, 106 91 Stockholm, Stockholm, SE-106 91, Sweden, Phone +46-816-4354, Fax +46-815-9295, lina@misu.su.se

DOE-ARM Science at the North Slope of Alaska Site

Johannes Verlinde Pennsylvania State University¹, Jerry Harrington Pennsylvania State University², Eugene Clothiaux Pennsylvania State University³, Scott Richardson Pennsylvania State University⁴, Chad Bahrmann Pennsylvania State University⁵, Bernie Zak Sandia National Laboratory⁶

With the database of measurements from the DOE-ARM NSA/AAO expanding, this high-quality, now five-year long data stream is increasingly being used by the ARM science community to study questions related to arctic climate. The primary focus of the ARM community is on clouds and the processes impacting them. We will show results from ARM studies documenting abrupt changes in (liquid) cloud properties in the late spring; difficulties of the operational models (NCAP, ECMWF) to accurately represent low-level cloud properties; and statistical studies relating synoptic conditions to cloud field properties.

The DOE-ARM program will conduct a focused field campaign in October 2003 to investigate several questions related to mixed-phase clouds in the Arctic. The primary objectives for the Mixed-Phase Arctic Clouds Experiment (M-PACE) will be to increase our understanding of these clouds, common in the arctic, and to develop retrieval algorithms for mixed-phase clouds. Secondary objectives are related to radiative transfer processes and how we can model them.

- 1. Meteorology, Pennsylvania State University, 502 Walker Building, University Park, PA 16802, USA, Phone 814/863-9711, Fax 814/865-3663, verlinde@essc.psu.edu
- Meteorology, Pennsylvania State University, 502 Walker Building, University Park, PA 16802, USA, Phone 814/863-1564, Fax 814/865-3663, harring@mail.meteo.psu.edu
- Meteorology, Pennsylvania State University, 502 Walker Building, University Park, PA 16802, USA, Phone 814/865-2915, Fax 814/865-3663, cloth@essc.psu.edu

- Meteorology, Pennsylvania State University, 502 Walker Building, University Park, PA 16802, USA, Phone 814/863-1038, Fax 814/865-3663, srichardson@psu.edu
- Meteorology, Pennsylvania State University, 502 Walker Building, University Park, PA 16802, USA, Phone 814/865-9500, Fax 814/865-3663, cbahrmann@psu.edu
- Environmental Characterization and Monitoring Systems Dept., Sandia National Laboratory, Mail Stop 0755, PO Box 5800, Albuquerque, NM 87185-0755, USA, Phone 505/845-8631, Fax 505/844-0116, bdzak@sandia.gov

The Expanded Regional Integrated Monitoring System (E-RIMS) for Pan-Arctic Water System Studies: Project Overview

Charles J. Vörösmarty University of New Hampshire¹, Mark C. Serreze University of Colorado², Michael Steele University of Washington³, Richard B. Lammers University of New Hampshire⁴, Mark Fahnestock University of New Hampshire⁵, Steve Frolking University of New Hampshire⁶, E. Linder University of New Hampshire⁷, Michael A. Rawlins University of New Hampshire⁸, Alexander I. Shiklomanov University of New Hampshire9, Richard **Armstrong** University of Colorado¹⁰, Christoph Oelke University of Colorado¹¹, **Tingjun Zhang** University of Colorado¹², Jinlun Zhang University of Washington¹³, Robie McDonald Institute of Ocean Sciences¹⁴, **Igor** A. Shiklomanov State Hydrological Institute¹⁵, Cort J. Willmott University of Delaware¹⁶

The arctic system and its water cycle play a central role in regulating Earth's climate and biogeochemistry. The Arctic is also experiencing rapid environmental change, several elements of which are associated with the hydrological cycle. The Expanded Arctic Regional Integrated Monitoring System (E-RIMS) links an existing hydrological monitoring system for the arctic landmass to an Arctic Ocean component. The program focuses on carrying out studies of variability in the pan-arctic water cycle and of linkages among major system components.

The E-RIMS framework builds on earlier work to develop a consolidated biogeophysical data and integration tool compendium. The E-RMIS emphasizes: (a) use of improved numerical weather prediction model (NWP) fields, (b) a major expansion of near real-time river mouth hydrographic stations to include new upstream holdings, (c) a river temperature model and data for terrestrial heat inputs to the ocean, (d) ice sheet/glacial meltwater estimates, (e) an ocean-ice-atmosphere model, (f) a formal spacetime variability analysis, and (g) water budget closure for the full system, with statistical analysis of error. The time frame of E-RIMS is both historical (from 1960) and near real-time.

The science driving this work seeks to more fully characterize variability in the pan-arctic atmosphereland mass-ocean freshwater system. The linked models are being used to examine the origin of freshwater fluxes in the atmosphere and landmass and how water is then partitioned between solid (sea ice) and liquid forms in the ocean. E-RIMS will also examine freshwater processing over the shelf, export from the shelf, storage in the basins, and ultimately, export into the North Atlantic Ocean. An overview of the principal elements of E-RIMS will be discussed, and an early application of the system to estimate closure of the pan-arctic water budget will be presented. The role of such studies in the broader context of the Freshwater Initiative (FWI) is also discussed.

- Water Systems Analysis Group, Institute for the Study of Earth, Oceans, and Space, University of New Hampshire, Durham, NH 03824, USA, Phone 603/862-0850, Fax 603/862-0587, charles.vorosmarty@unh.edu
- 2. NSIDC/CIRES, University of Colorado, Boulder, CO 80309, USA, serreze@kryos.colorado.edu
- Polar Science Center Applied Physics Laboratory, University of Washington, Seattle, WA 98105, USA, mas@apl.washington.edu
- Water Systems Analysis Group, University of New Hampshire, Durham, NH 03824, USA, richard.lammers@unh.edu
- Institute for the Study of Earth, Oceans and Space, University of New Hampshire, Durham, NH 03824, USA, mark.fahnestock@unh.edu
- Complex Systems Research Center, University of New Hampshire, Durham, NH 03824, USA, steve.frolking@unh.edu
- 7. Department of Mathematics, University of New Hampshire, M307 Kingsbury Hall, Durham, NH 03824, USA, Phone 603/862-2687, Fax 603/862-4096, elinder@math.unh.edu

- Complex Systems Research Center, University of New Hampshire, Durham, NH 03824, USA, rawlins@eos.sr.unh.edu
- Complex System Research Center, University of New Hampshire, Durham, NH 03824, USA, sasha@eos.sr.unh.edu
- 10. NSIDC/CIRES, University of Colorado, Boulder, CO 80303, USA, rlax@kryos.colorado.edu
- 11. NSIDC/CIRES, University of Colorado, Boulder, CO 80303, USA, coelke@kryos.colorado.edu
- 12. NSIDC/CIRES, University of Colorado, Boulder, CO 80303, USA, tzhang@nsidc.org
- Polar Science Center Applied Physics Laboratory, University of Washington, Seattle, WA 98105, USA, zhang@apl.washington.edu
- Institute of Ocean Sciences, 9860 West Saanich Road, Sidney, BC, V8L 4B2, Canada, Phone 250/363-6409, MacdonaldRob@pac.dfo-mpo.gc.ca
- 15. State Hydrological Institute, St. Petersburg, 199053, Russia, ishiklom@sovam.com
- Department of Geography, University of Delaware, Newark, DE 19716, USA, willmott@udel.edu

A Coupled Ice-Ocean Model in the Pan Arctic and North Atlantic Ocean: Part 1: Simulations of Seasonal Cycles

Jia Wang University of Alaska Fairbanks¹, **Bingyi Wu** University of Alaska Fairbanks², **Meibing Jin** University of Alaska Fairbanks²

A coupled ice-ocean model (CIOM) is configured for the pan-Arctic and North Atlantic Ocean (PANAO) with a 27.5 km resolution. The model is driven by the daily atmospheric climatology averaged from the forty-year NCEP reanalysis (1958–1997). The ocean model is the Princeton Ocean Model (POM), while the sea ice model is based on a full thermodynamical and dynamical model with plastic-viscous rheology. A sea ice model with multiple categories of sea ice thickness is utilized. We first focus on seasonal cycles of sea ice and ocean circulation. This model reasonably reproduces seasonal cycles of both the sea ice and the ocean. Climatological sea ice areas derived from historical data are used to validate the ice model performance. The simulated sea ice cover reaches a maximum of 14 x 106 km² in winter and a minimum of 6.7 x 10⁶ km² in summer, which are close to the ninety-five-year climatology with a maximum of 13.3 x 10⁶ km² in winter and a minimum of 7 x 10⁶ km² in summer. The simulated general circulation in the Arctic Ocean, the GIN seas, and northern North Atlantic Ocean are qualitatively consistent with historical mapping. We found that the winter low salinity or freshwater content in the Canada Basin tends to converge due to the strong anticyclonic atmospheric circulation that drives the anticyclonic ocean surface current, while summer low salinity or freshwater tends to spread inside the Arctic and exports out of the Arctic, due to the relaxing wind field. It is also found that the warm, saline Atlantic Water intrudes farther into the Arctic in winter than summer due to prevailing winter wind stress over the northern North Atlantic that is controlled by the Icelandic Low. Seasonal cycles of temperature and salinity at several selected representative locations reveal regional features that characterize different water mass properties.

The CIOM is applied to examine the response of the ice-ocean system to Arctic Oscillation (AO) forcing and Dipole forcing (DF). It is found that the AO leads to subsurface seawater temperature seesaw between the Barents Sea and the Labrador Sea, while the DF is the major cause of driving sea ice export out of the Arctic Basin, instead of the AO. Observations support the two new findings.

- International Arctic Research Center FRSGC, University of Alaska Fairbanks, Fairbanks, AK 99775, USA, Phone 907/474-2685, Fax 907/474-2643, jwang@iarc.uaf.edu
- 2. Institute of Marine Science, University of Alaska Fairbanks, Fairbanks, AK 99775, USA

Exchanges Between the Arctic and Atlantic Oceans in a Global Ice–Ocean Model

Jinlun Zhang University of Washington¹, D. Andrew Rothrock University of Washington², Michael Steele University of Washington³

A retrospective investigation is conducted to examine the variability of heat and mass exchanges between the Arctic and Atlantic oceans over the past fifty years using a parallel ocean and ice model (POIM). The POIM is global; its model grid emphasizes the Arctic Ocean and its linkages to the Atlantic Ocean. Model results indicate that the transports of water and heat at Fram Strait, Denmark Strait, and the Faroe-Shetland Passage are correlated significantly with the North Atlantic Oscillation index. So are water outflow at the Canadian Archipelago channels and ice exports at Fram Strait and Denmark Strait. There is a noticeable positive trend in northward heat transport in the Greenland, Iceland, and Labrador Seas over the period of 1953–2002, while there is a negative trend in freshwater outflow at Denmark Strait and freshwater inflow at the Faroe-Shetland Passage.

- 1. Applied Physics Lab, University of Washington, 1013 NE 40th Street, Seattle, WA 98105, USA, Phone 206/543-5569, Fax 206/616-3142, zhang@apl.washington.edu
- Polar Science Center Applied Physics Laboratory, University of Washington, 1013 NE 40th Street, Seattle, WA 98105, USA, Phone 206/685-2262, Fax 206/616-3142, rothrock@apl.washington.edu
- 3. Polar Science Center Applied Physics Laboratory, University of Washington, 1013 NE 40th Street, Box 355640 Henderson Hall, Seattle, WA 98105, USA, Phone 206/543-6586, Fax 206/616-3142, mas@apl. washington.edu

DRIVERS AND CAUSES: PRESENTATIONS

Stratosphere/Troposphere Coupling and Effects on High-Latitude Climate

Mark P. Baldwin Northwest Research Associates

Variability in the stratosphere is driven mainly by planetary-scale waves that originate in the troposphere, but there are feedbacks in which the tropospheric circulation is affected by conditions in the stratosphere. These feedbacks are important on two time scales: intraseasonal and long-term trends. Over periods of one week to two months, observations show a strong statistical relationship between circulation anomalies in the lowermost stratosphere and changes to the phase of the Arctic Oscillation at Earth's surface. Following changes to the circulation of the lowermost stratosphere, the Arctic Oscillation tends to be biased for up to two months, affecting high-latitude temperatures and winds. The effect only happens during the extended winter season, when planetary-scale waves are able to create large circulation anomalies in the stratosphere.

If the stratospheric circulation changes due to increasing greenhouse gases, ozone loss, or other effects, how will the troposphere be affected? In the Southern Hemisphere there is strong evidence from observations and models that human-induced ozone depletion has already altered the surface climate of Antarctica during late spring and summer. In the Arctic, climate models disagree as to how the circulation of the stratosphere will change, but it is becoming clear that changes to the stratosphere will be felt at the surface.

Northwest Research Associates, 14508 NE 20th Street, Bellevue, WA 98007, USA, Phone 425/644-9660, mark@nwra.com

Arctic Ocean Change: What Changes and What Doesn't (Almost)

Greg Holloway Department of Fisheries and Oceans (Canada)

Change is considered in three layers: 1) the marine cryosphere and ocean-mixing layer, 2) the main halocline, and 3) below the halocline. Changes in 1 and 2 can be understood in responses to changing windstress and thermodynamic forcing. Changes in the subhalocline 3 are more challenging, as water properties exhibit large changes over inter-annual time scales while circulation is almost unaltered. These changes partly reflect varying upstream conditions and air-sea fluxes over the Barents Sea. Although subhalocline circulation is surprisingly persistent, there are important but subtle changes at only a few key diffluence points where deeper flows are affected by variations in halocline thickness. Water properties then change markedly despite a subhalocline circulation that is nearly unchanging.

Institute of Ocean Sciences (Physics), Department of Fisheries and Oceans (Canada), 9860 West Saanich Road, Sidney, BC V8L 4B2, Canada, Phone 250/363-6564, Fax 250/363-6746, hollowayg@dfo-mpo.gc.ca

Solar-Induced Cyclic Variations of Holocene Climate and Ecosystems in a High-Latitude Region of the North Pacific

Feng Sheng Hu University of Illinois¹, Darrell Kaufman Northern Arizona University², Sumiko Yoneji University of Illinois³, David Nelson University of Illinois⁴, Aldo Shemesh The Weizmann Institute of Science⁵, Yongsong Huang Brown University⁶, Jian Tian University of Illinois⁷, Gerard Bond Columbia University⁸, Benjamin Clegg University of Illinois⁹, Thomas A. Brown Lawrence Livermore National Laboratory¹⁰, Jason Lynch University of Illinois¹¹, Andrea Hui University of Illinois¹²

Small variations in solar output appear to have played a prominent role in the Holocene dynamics of the Earth's climate system. Although the mechanisms for sun-climate linkages at sub-Milankovitch time scales remain a focus of debate, evidence is emerging in proxy records from various regions. In the sub-polar region of the North Pacific, there exist numerous published records of Holocene climatic change, but they all lack the temporal resolution adequate to detect solar-induced climatic variations at centennial scales.

We present here a continuous, multi-decadal record of Holocene environmental change in southwestern coastal Alaska. Analyses of lake sediment for biogenic silica, organic carbon and nitrogen, pollen assemblages, diatom oxygen isotopes, and compoundspecific hydrogen isotopes reveal marked changes in effective moisture, aquatic productivity, and terrestrial vegetation. These variations occurred with periodicities of ~200, ~450, and ~950 years, similar to those of solar activity. Furthermore, they appear to be generally coherent with time series of the cosmogenic nuclides ¹⁴C and ¹⁰Be as well as North-Atlantic drift ice. Our results imply that weak solar variations induced pronounced cyclic changes in northern highlatitude environments. They also provide evidence that centennial-scale shifts in the Holocene climate were similar between the subpolar regions of the North Atlantic and North Pacific, possibly because of sun-ocean-climate linkages.

- 1. Plant Biology, University of Illinois, 265 Morrill Hall, Urbana, IL 61801, USA, Phone 217/244-2982, Fax 217/244-7246, fshu@life.uiuc.edu
- Departments of Geology and Environmental Sciences, Northern Arizona University, Flagstaff, AZ 86011, USA, Phone 928/523-7192, Fax 928/523-9220, darrell. kaufman@nau.edu
- Department of Plant Biology, University of Illinois, Urbana, IL 61801, USA, Phone 217/244-2982, Fax 217/244-7246, sumiko@life.uiuc.edu
- Program of Ecology and Evolutionary Biology, University of Illinois, Urbana, IL 61801, USA, Phone 217/244-9871, Fax 217/244-7246, dmnelson@life.uiuc.edu
- Department of Environmental Sciences, The Weizmann Institute of Science, Rehovot, 76100, Israel, Phone +9-728-934-3429, Fax +9-728-934-4124, Aldo.Shemesh@weizmann.ac.il
- Department of Geological Sciences, Brown University, Providence, RI 02912, USA, Phone 401/863-3822, Fax 401/863-3978, Yongsong_Huang@brown.edu
- Program of Geology, University of Illinois, Urbana, IL 61801, USA, Phone 217/244-9871, Fax 217/244-7246, jiantian@uiuc.edu
- Lamont-Doherty Earth Observatory (LDEO), Columbia University, Palisades, NY 10964, USA, Phone 845/365-8478, Fax 845/365-8154, gcb@ldeo.columbia.edu
- Department of Plant Biology, University of Illinois, Urbana, IL 61801, USA, Phone 217/244-9871, Fax 217/244-7246, bclegg@students.uiuc.edu
- Center for Accelerator Mass Spectrometry, Lawrence Livermore National Laboratory, Livermore, CA 94550, USA, Phone 925/423-8507, Fax 925/423-7884, tabrown@llnl.gov
- 11. Department of Plant Biology, University of Illinois, Urbana, IL 61801, USA, Phone 217/244-2982, Fax 217/244-7246, jallynch@life.uiuc.edu
- 12. Department of Plant Biology, University of Illinois, Urbana, IL 61801, Phone 217/244-2982, Fax 217/244-7246, ahui@uiuc.edu

The Ecology and Paleoecology of Human-Landscape Interactions on the North Pacific and Southern Bering Sea: Investigating the Role of the Aleut as Ecosystem Engineers

Herbert D. G. Maschner Idaho State University¹, James W. Jordan Antioch New England Graduate School², Nancy Huntly Idaho State University³, Bruce P. Finney University of Alaska Fairbanks⁴, Katherine L. Reedy-Maschner University of Cambridge and Idaho State University⁵

Ten years of research on the western Alaska Peninsula have resulted in a massive paleoecological and ecological data set spanning the past 5,000 years. Nearly 100,000 bird, mammal, and fish bones, extensive samples of shellfish, six pollen cores, terrestrial and intertidal ecological studies, ethnographic interviews, and a complete coastal geomorphic reconstruction, provide data critical to our understanding of the long-term dynamics of the southern Bering Sea and North Pacific ecosystems. When combined with other regional proxy records, these data allow a detailed reconstruction of changes in the marine and terrestrial environments, changes in long-term cycles of species abundance, and changes in the geographic distributions of key species. Ultimately, these data are the foundation for the development of models for the investigation of the critical role indigenous peoples played in the engineering of northern marine ecosystems. This paper represents a transdisciplinary approach by placing humans as a critical component of the structure of marine and shoreline environments in the north.

- 1. Anthropology, Idaho State University, Campus Box 8005, Pocatello, ID 83209, USA, Phone 208/282-2745, Fax 208/282-4944, maschner@isu.edu
- Environmental Studies, Antioch New England Graduate School, 40 Avon Street, Keene, NH 03431, USA, Phone 603/357-3122 ext 3, Fax 603/357-0718, jwjordan@vermontel.net

- Ecology Department, Idaho State University, Campus Box 8005, Pocatello, ID 83209, USA, Phone 208/282-2149, huntnanc@isu.edu
- 4. Institute of Marine Science, University of Alaska Fairbanks, PO Box 757220, Fairbanks, AK 99775-7220, USA, Phone 907/474-7724, Fax 907/474-7204, finney@ims.uaf.edu
- Social Anthropology, University of Cambridge and Idaho State University, 885 West Whitman Street, Pocatello, ID 83204, Phone 208/478-9582, Fax 208/282-4944, klr26@cam.ac.uk

Towards a Regional Arctic Climate Model for SEARCH

Wieslaw Maslowski Naval Postgraduate School

Two of the primary hypotheses of SEARCH state that changes in the Arctic are interrelated and that feedbacks exist between local and large scales within the arctic system as well as between the arctic and global systems. Both hypotheses point to the importance of complex linkages among arctic climate components. The pan-arctic atmospheric circulation and in particular its variability is considered to be the critical driver of such changes. It has been demonstrated that this variability is associated with the hemispheric if not global atmosphere dynamics. At the same time, ocean-sea ice-atmosphere interactions and feedbacks in the Arctic must be considered as well, for their impact on climate, possibly at longer (i.e., inter-annual to decadal) time scales. Observational understanding of such processes, e.g., during the Surface Heat Budget of the Arctic Ocean (SHEBA) program, has been limited both in time and space. On the other hand, global climate models are not yet ready to adequately address such issues because of their generally crude representation of the arctic region and often their non-arctic focus.

In this talk, we make a case for a regional arctic climate model, consisting of state-of-the-art atmosphere, ocean, sea ice, and land components, utilizing the available modern computer technology, and coordinated with the ongoing and planned observations to address some of the main SEARCH goals. We report on the progress in modeling the Arctic Ocean and sea ice, outline an approach for the development of a regional climate model and discuss possible benefits to the SEARCH program and to other research, commercial, and defense activities associated with the Arctic Ocean. The timeliness of such an effort within the SEARCH program and its potential for short-term arctic climate predictions are emphasized.

Oceanography, Naval Postgraduate School, 833 Dyer Road, Monterey, CA 93943, USA, Phone 831/656-3162, Fax 831/656-2712, maslowsk@nps.navy.mil

Relationships Between Understanding Unaami and Predicting the Arctic System

Richard E. Moritz University of Washington

During the second half of the 20th century, the arctic system experienced changes of practical and statistical significance on time scales of approximately five to thirty years. Measurements, analyses, and publications concerning these changes are distributed unevenly among the scientific disciplines, and across the subdomains of the arctic system. For example, studies of change in the physical environment far outnumber the studies of change in the economic, social, and cultural subsystems. And in the physical environmental sciences, studies of the atmospheric sub-domain are more numerous than studies of the oceanic and terrestrial sub-domains.

Nevertheless, the SEARCH Science Plan builds a case that major elements of recent arctic change are related across domains and disciplinary boundaries, and this suite of related changes is termed "Unaami." The plan goes on to hypothesize that Unaami is a component of climate change, and that the physical manifestation of Unaami has large impacts on ecosystems and people in the Arctic. If so, then it is important to assess the contribution of Unaami to the *predictable* portion of climate change, and to determine the extent to which the physical Unaami's impacts may be inferred from past observations. Here we explore these two aspects of the problem, drawing on published papers and existing data sets, and attempting to identify critical problems and gaps in theory, observations, and analysis that limit or qualify conclusions about prediction. Some implications for SEARCH planning are discussed.

Polar Science Center, Applied Physics Laboratory, University of Washington, 1013 NE 40th Street, Seattle, WA 98105-6698, USA, Phone 206/543-8023, Fax 206/616-3142, dickm@apl.washington.edu

Searching for Bellwethers in Changing Arctic Environments: Some Cautionary Notes

David W. Norton Arctic Rim Research

An instructive dose of humility is within reach of investigators able to recall the scientific preoccupation with "nuclear winter" in the mid-1980s and willing to compare that with the current focus upon environmental arctic change. A discrete change in any single environmental parameter can produce contradictory responses, especially by biological systems. The history of blue mussels' (Mytilus edulis complex) occupation of arctic nearshore marine habitats over the most recent 18,000 years (of ~2.5 million years of the genus' fossil record in the Arctic) illustrates how easy it is to attribute observed changes in a biological system to environmental factors that are not directly causal. These mollusks offer several further cautionary lessons. Since the mid-20th century, for example, scientists' observational coverage, and publishing Western arctic findings have left significant gaps, coincident with removal of natural history as a systematic enterprise from public support. Logistics and other specializations separating deepwater oceanographers from aquatic and terrestrial scientists tend to orphan arctic coastal and estuarine environments. Under the heading of predicting the effects of environmental arctic change, recent nearshore sea ice studies supported by the NSF HARC initiative remind us how poorly we have understood late winter motions by ice floes within 1–100 km of the Chukchi Sea coast—a technological problem has perpetuated gaps in geographic scales of measurements. Temporal scales are no less problematic. The diverse arctic dinosaur fauna now known to have persisted for at least the final 30 million years of the Mesozoic (Cretaceous) in and beyond northern Alaska strains our grasp of the "Arctic-ness" of high latitudes in the absence of extreme seasonality and perennial ice. Further cautionary parables are introduced from experience with NOAA-supported chemical and human ecology studies in several arctic communities of the Western Arctic, wherein investigators collaborating with arctic residents have learned to phrase questions carefully.

Arctic Rim Research, 1749 Red Fox Drive, Fairbanks, AK 99709, USA, Phone 907/479-5313, Fax 907/479-5313, arcrim@ptialaska.net

Arctic Ocean and Sea Ice Changes, Greenhouse Forcing and the Arctic Oscillation

John W. Weatherly Cold Regions Research and Engineering Lab

Recent changes observed in the Arctic Ocean and sea ice are coincident with the decreasing trend in arctic pressures and the positive phase of the Arctic Oscillation. These changes are also consistent with the climatic warming in response to increasing greenhouse gases. The pattern of sea ice drift has shown a shrinking of the anticyclonic Beaufort Gyre and greater cyclonic circulation in the Eurasian Basin after 1988. Warmer subsurface ocean temperatures in the Amundsen and Markhov Basins observed in the early 1990s indicate a greater extent of Atlantic-layer water and a retreat of the cold halocline.

The speculated cause of this Atlantic-layer warming is the increased inflow via the Barents Sea and Fram Strait, driven by stronger and warmer northward wind forcing in the Greenland-Iceland-Norwegian (GIN) Seas. Experiments with an arctic ice and ocean model suggest that the atmospheric circulation patterns since 1988 have driven the increasing influx of warmer, saltier Atlantic water into the Arctic. Climate simulations with a global atmosphere-iceocean climate model that include both the forcing from increasing greenhouse gases and natural forcing are used to investigate the response of the arctic sea ice and ocean to present-day global climate changes. The response of the ice and ocean to the Arctic Oscillation simulation from the climate model is compared to that produced by the greenhouse forcing. The contribution of the changes in ice and ocean waters from both the AO and from greenhouse forcing can be determined independently from these climate simulations.

Cold Regions Research and Engineering Lab, 72 Lyme Road, Hanover, NH 03755, USA, Phone 603/646-4741, Fax 603/646-4644, weather@crrel.usace.army.mil

DRIVERS AND CAUSES: POSTERS

Fresh Water Content Variability in the Arctic Ocean

Sirpa Hakkinen NASA Goddard Space Flight Center¹, **Andrey Proshutinsky** Woods Hole Oceanographic Institution²

Arctic Ocean model simulations have revealed that the Arctic Ocean has a basin-wide oscillation with cyclonic and anticyclonic circulation anomalies (Arctic Ocean Oscillation; AOO) which has a prominent decadal variability (Proshutinsky and Johnson, 1997). This study explores how the simulated AOO affects the Arctic Ocean stratification and its relationship to the sea ice cover variations. The simulation uses the Princeton Ocean Model coupled to sea ice (Hakkinen and Mellor, 1992; Hakkinen, 1999). The surface forcing is based on NCEP-NCAR Reanalysis and its climatology, of which the latter is used to force the model spin-up phase.

Our focus is to investigate the competition between ocean dynamics and ice formation/melt on the Arctic Basin-wide fresh water balance. We find that changes in the Atlantic water inflow can explain almost all of the simulated fresh water anomalies in the main Arctic Basin. The Atlantic water inflow anomalies are an essential part of AOO, which is the wind driven barotropic response to the Arctic Oscillation (AO). The baroclinic response to AO, such as Ekman pumping in the Beaufort Gyre, and ice melt/freeze anomalies in response to AO are less significant considering the whole arctic freshwater balance.

- 1. NASA Goddard Space Flight Center, Code 971, Greenbelt, MD 20771, USA, Phone 301/614-5712, Fax 301/614-5644, Sirpa.Hakkinen@nasa.gov
- Department of Physical Oceanography, Woods Hole Oceanographic Institution, MS #29, 360 Woods Hole Road, Woods Hole, MA 02543, USA, Phone 508/289-2796, Fax 508/457-2181, aproshutinsky@whoi.edu

Holocene Thermal Maximum in the Western Arctic

Darrell Kaufman Northern Arizona University¹, PARCS Holocene Thermal Maximum²

One overall goal of NSF-PARCS (Paleoenvironmental Arctic Science) research is to contribute to the understanding of the nature and consequences of warmth in the Arctic and its impact on the global climate system. An immediate objective is to describe the state of the Arctic when it shifted toward, and experienced, warmer conditions during the Holocene (the present interglacial period). During the early to middle Holocene, much of the Arctic experienced warmer-than-present (20th century) temperatures, but the warming occurred at different times and to varying degrees in different places. The pattern of this variability can be examined to understand how climate in the Arctic responded to radiative forcing driven by changes in insolation and other factors. By characterizing the pattern of early Holocene warming, we can hypothesize possible mechanisms that underlie the heterogeneity of the observed response to forcing. Such mechanisms reflect the particular geography of the Arctic and its feedback processes that might influence the pattern and magnitude of potential future changes. The spatial pattern of the HTM can, for example, be compared with the observed pattern of recent warming, and with the characteristic signatures of modes of variability known from the instrumental record.

As the first step in addressing this objective, the PARCS working group on the Holocene thermal maximum has compiled a database of published and unpublished records of Holocene paleoenvironmental change in the Arctic. The spatio-temporal pattern of peak Holocene warmth (Holocene thermal maximum, HTM) was traced over 140 sites across the western hemisphere of the Arctic (0° to 180°W; north of ~60°N). Paleoclimate inferences based on data from a variety of sources (lake and marine sediment, peat, and glacier ice) and proxies (pollen, macrofossils, chironomids, diatoms, geochemistry, oxygen isotopes, etc.) provide clear evidence for warmer-than-present conditions at 120 of these sites. At the sixteen terrestrial sites where quantitative estimates have been obtained, local HTM temperatures (primarily summer estimates) were on average $1.6^{\circ} \pm 0.8^{\circ}$ C higher than present (approximate average of the 20th century), but the warming was time-transgressive across the western Arctic.

As the precession-driven summer insolation anomaly peaked 12-10 ka (thousands of calendar years ago), warming was concentrated in northwest North America, while cool conditions lingered in the northeast. Alaska and northwest Canada experienced the HTM between ca. 11 and 9 ka, about 4,000 years prior to the HTM in northeast Canada. The delayed warming in Quebec and Labrador was linked to the residual Laurentide Ice Sheet, which chilled the region through its impact on surface energy balance and ocean circulation. The lingering ice also attests to the inherent asymmetry of atmospheric and oceanic circulation that predisposes the region to glaciation and modulates the pattern of climatic change. The spatial asymmetry of warming during the HTM resembles the pattern of warming observed in the Arctic over the past several decades.

Although the two warmings are described at different temporal scales, and the HTM was additionally affected by the residual Laurentide ice, the similarities suggest there might be a preferred mode of variability in the atmospheric circulation that generates a recurrent pattern of warming under positive radiative forcing. Unlike the HTM, however, future warming will not be counterbalanced by the cooling effect of a residual North American ice sheet.

- Geology and Environmental Sciences, Northern Arizona University, Department of Geology, Flagstaff, AZ 86011-4099, USA, Phone 928/523-7192, Fax 928/523-9220, Darrell.Kaufman@nau.edu
- 2. http://www.ngdc.noaa.gov/paleo/parcs/warm_phase_ i.html

Preliminary Volume Transports through Nares Strait, Summer 2003

Andreas Muenchow University of Delaware

In 1853, Elisha Kane reported on a generally southward drift of ice from the Arctic into Baffin Bay in what would later be named Nares Strait. Little did he know that the southward transport of freshwater between Greenland and Ellesmere Island impacts ocean circulation and climate over the North Atlantic at decadal, centennial, and longer time scales. Here I present preliminary transport estimates of the oceanic flow through Nares Strait.

In the summer of 2003 the USCGC *Healy* surveyed the area with a 75-kHz acoustic Doppler current profiler (ADCP). This sonar estimates velocity vectors from 25-m to 400-m depth once every four seconds along the ship's track. It provides synoptic transport and flux estimates across the 35-km wide and 350m deep channel. The data precede future estimates of fresh-water flux, derived from a mooring array deployed this summer, that consists of seven ADCPs, eight CT/CTD strings, two ice-profiling sonars, and five tide gauges. The vessel-mounted ADCP data constitute the only regional velocity observations resolving the crucial internal deformation radius.

In the summer of 2003, we find persistently average flows are southward, reaching up to 0.5 m/s with substantial vertical and lateral variability. This mean flow generally opposes winds from the south. In both the ocean and atmosphere, we find strong lateral and vertical variability. This variability may not always resemble the larger, synoptic-scale, geostrophic expectations. Our observing array is ideally suited to investigate one possible pathway and dynamics of a recent, ~5 km³, abrupt, "breaking-dam" type freshwater release from Disraeli Fjord, associated with the partial breakup of the Ward Hunt ice shelf just upstream from our observing array.

College of Marine Studies, University of Delaware, 112 Robinson Hall, Newark, DE 19716, USA, Phone 302/831-0742, Fax 302/831-6838, muenchow@udel.edu

Changes in the Presence of Mussels (*Mytilus* spp.) and Macroalgae in Arctic Alaska: Re-evaluating Evidence used to Relate Bivalve Presence to Climate Change

David W. Norton University of Alaska Fairbanks

Live mussels, attached to fresh laminarioid brown algae, all fastened to clusters of pebbles and small cobbles, were repeatedly cast ashore by autumn storms at Barrow, Alaska, in the 1990s. Specimens of *Laminaria saccharina* and *L. solidungula* shorten by 100 km a 500-km gap (Peard Bay to Stefansson Sound) between previously known concentrations of these species of kelp.

For the genus *Mytilus*, a 1,600-km gap in fully documented locations existed between Kivalina in the southern Chukchi Sea and the Mackenzie River delta. Live mussels and macroalgae were neither washed up by storms nor collected by active biological sampling during extensive benthic surveys at Barrow in 1948-50. Contrary to initial expectations, we cannot interpret the current presence of these bivalves and macrophytes as arctic range extensions due to warming, analogous to those manifested by tree line in terrestrial systems and Pacific salmon in marine environments. Supplemental information and critical evaluation of survey strategies and rationales make rising sea temperatures an unlikely cause. Alternative explanations focus on past seafloor disturbances, dispersal from marine or estuarine refugia, and effects of predators on colonists. This review suggests refining some interpretations of environmental change that are based on the extensive resource of Cenozoic fossils of arctic mollusks.

School of Fisheries and Ocean Science, University of Alaska Fairbanks, PO Box 757220, Fairbanks, AK 99775-7220, USA, Phone 907/474-7746, Fax 907/474-7204, ffdwn@uaf.edu

Velocity Estimates for Ice Drifting in Alaska's Northern Chukchi Sea Flaw Zone During Spring Subsistence Whaling Seasons of 2000 and 2001: Climate Change Implications?

David W. Norton Arctic Rim Research¹, **Allison M. Graves** Nuna Technologies²

By late winter each year, coastal sea ice in Alaska's northern Chukchi Sea consists of shorefast ice and moving ice floes from immediately beyond fast ice, out some 100 km to coherent pack ice. Because coastal resistance to westward-drifting polar pack ice decreases west of Point Barrow, a semi-permanent polynya or flaw zone dominates coastal ice in this region. Iñupiat residents capitalize on the alongshore flaw lead of open water to hunt migrating bowhead whales from shorefast ice from mid-April to early June.

Although Iñupiat understand ice motions beyond their horizon, the northern Chukchi Sea flaw zone has received less scientific attention than either polar pack ice farther offshore, or seasonal shorefast ice. Technology—chiefly synthetic aperture radar (SAR) satellite imagery—to address ice movement at a spatial scale familiar to traditional hunters has become available relatively recently. Ice movement differed radically between the two field seasons of this study, illustrating the contrasts between optimal and unsatisfactory conditions for spring whaling at Barrow. Adequate prediction of ice integrity and its public safety implications in the northern Chukchi Sea is projected by this analysis to require conceptual refinements to our current understanding, including:

- a) recognition of the dominant role played by the flaw zone;
- b) replacing a focus on ship safety in ice-dominated waters with concern for ice integrity in highenergy environments; and
- c) chronicling ice motions through remote sensing of additional March–June periods.

Cause-effect connections are explored through case studies of ice floe accelerations, in which the influences

of seafloor, water column, ice, and meteorological conditions are evaluated integratively over time.

- 1. Arctic Rim Research, 1749 Red Fox Drive, Fairbanks, AK 99709, USA, Phone 907/479-5313, Fax 907/474-7204, arcrim@ptialaska.net
- 2. Nuna Technologies, PO Box 190589, Anchorage, AK 99519, USA, nunatech@usa.net

Surface Energy Budget Requirements for Pack Ice Change Attribution During SEARCH

Ola P. Persson University of Colorado

Understanding changes in the mass balance of the arctic pack ice is a key component of the Study for Environmental Arctic Change (SEARCH), and the surface energy budget (SEB) determines the mass balance of a particular floe. A simple definition of the SEB is: $F_{tot} = Q^* - H_s - H_l + C_r$ (1) where F_{tot} is the total energy flux into the surface slab, Q* the net radiative flux, H₂ the turbulent sensible heat flux, H₁ the turbulent latent heat flux, and C the conductive flux. To understand the causes for the changes in the mass balance, each of the components of the SEB needs to be monitored in addition to the mass balance itself. The following questions are important for deciding on how to monitor the SEB: 1) what are the major contributors to changes in F_{tot} , 2) how accurately do we need to know each term, and 3) how accurately can we measure each term with a) surface measurements and b) satellite measurements? Some of the analyses from SHEBA (Persson et al. 2002) and satellite studies by Key et al (1997) and others can be used to try to answer these questions.

The SHEBA measurements show that F_{tot} can undergo changes of 60 Wm⁻² or greater in a matter of a few hours, and that each of the terms on the righthand-side of (1) can have similar variations. These rapid changes can happen during both winter and summer, and are often associated with synoptic or mesoscale atmospheric disturbances that produce clouds, wind, and precipitation. This frequent and large variability of all terms suggests that the measurements of the terms should be made greater than once per day, and that none of the terms can be ignored.

However, dependencies between the terms may make their estimation easier. For instance, wintertime clouds (clear skies) generally produce near-zero (-40 Wm⁻²) Q*, small positive (large negative) H_s, and small (large) positive C. Studies of the SHEBA data set should explore these dependencies further and how they can be utilized in improving satellite estimates of the terms.

The mass balance and SEB measurements at SHEBA can be used to address questions 2) and 3). The SHEBA surface ablation of 0.88 m ice equivalent implies an annual mean F_{tot} of +8.4 Wm⁻². Considering the uncertainties in the measurements and in crucial parameters such as the thermal conductivity of snow, the observed annual mean F_{tot} was in the range 4.0–11.0 Wm⁻². Further consideration of the surface viewed by the radiometers and the best estimate of the biases, the best estimate for the observed F_{tot} was 8.2 Wm⁻², remarkably close to that implied by the surface ablation. During the annual cycle, the pack ice typically has a net mass loss at the surface and a mass gain on its underside. A balance between the surface ablation and bottom accretion would have required a surface ablation of only 0.53 m ice equivalent, implying an equilibrium annual mean F_{tot} of +5.1 Wm⁻². Hence, even in this case of significant mass loss, the accuracy of the annual average F_{tot} needs to be better than 3.1 Wm⁻² in order to discriminate between the actual conditions and the equilibrium conditions. The SHEBA data are only able to make this discrimination when the arguments for determining the "best estimate" are invoked. Equilibrium estimates using two model studies suggest that the required accuracy may be even more stringent than this simple calculation.

Extending the uncertainty estimates of Key et al. (1997) to the annual time scale, the uncertainty in satellite estimates of Q* is 1.4-2.9 Wm⁻², of comparable magnitude to the required accuracy in F_{tot} to discriminate conditions of significant mass loss. However, this satellite estimate assumes no biases in the satellite estimation technique, which Key et al. show is not a good assumption. Furthermore, these estimates do not consider estimating H_{ν} , H_{ν} and C from satellites. Therefore, though satellite estimates of the SEB will be crucial for showing the spatial variation of the SEB terms, a handful of surface stations measuring the complete SEB and mass balance on the pack ice will be required to provide calibration of the satellite measurements and help remove biases in the satellite techniques.

Even with the surface stations, clear discrimination of the causes of mass balance changes is not guaranteed, as the SHEBA measurements suggest. This exercise demonstrates that very careful attention needs to be paid to the accuracy of the surface and the satellite measurements if SEARCH is to be able to attribute observed pack ice changes to specific processes associated with the surface energy budget.

References:

- Key, J., A. J. Schweiger, and R. S. Stone, 1997. Expected uncertainty in satellite-derived estimates of the surface radiation budget at high latitudes. *Journal of Geophysical Research*. 102(C7), 15,837-15,847.
- Persson, P. Ola G., C. W. Fairall, E. L. Andreas, P. S. Guest, and D. K. Perovich, 2002. Measurements near the Atmospheric Surface Flux Group tower at SHEBA: Nearsurface conditions and surface energy budget. *ournal* of Geophysical Research.107(C10), 8045, doi:10.1029/ 2000JC000705.

CIRES/NOAA/ETL, University of Colorado, Campus Box 216, Boulder, CO 80309, USA, Phone 303/497-5078, Fax 303/497-6101, opersson@cires.colorado.edu

A New Sea Ice Model for the Marginal Ice Zone

Matthew J. Pruis NorthWest Research Associates¹, Max Coon NorthWest Research Associates², Leif Toudal Technical University of Denmark³, Ted Maksym National Oceanic and Atmospheric Administration⁴, Gad Levy University of Washington⁵

Sea ice cover is a critical component of the arctic environment, largely controlling the energy exchange between the atmosphere and the ocean in the polar seas. Nowhere is this effect more dramatic than along the ice margins, where the abrupt transition from icecovered to open seas gives rise to many processes, including deep convection and eddy formation, atmospheric instability generation, and time-variable brine and freshwater fluxes to the upper ocean. While most of the effort in ice modeling has been concerned with the pack ice in the high Arctic, in this paper we will present a new sea ice model that describes the formation, transport, and desalinization of frazil and pancake ice as it is formed in the marginal ice zone.

This marginal ice zone model (MIZMo) is currently under development for use at the National Ice Center in Washington, D.C. It is to be utilized as a tool to assist ice analysts in the production of operational ice charts for the world's oceans. The thermodynamics in the model are driven by the assimilation of daily ice concentrations determined from passive microwave data (SSM/I). Simulation results have been validated with field observations in both the Greenland and Barents Seas, and a salt flux model for the Greenland Sea has been developed.

Since nearly all sea ice initially forms in the ocean's surface layer as frazil ice, improving our understanding of this important process, and modeling its effects on the surface radiation and mass balances represents significant advancement in our understanding of the influence of this large-scale process on the polar climate system. The described marginal ice zone model can be utilized to calculate ice thickness, motion, brine rejection, and automatically detect the location of the ice edge on both historical data sets, as well as in a real-time "now-cast" mode.

- NorthWest Research Associates, PO Box 3027, Bellevue, WA 98009, USA, Phone 425/644-9660, Fax 425/644-8422, matt@nwra.com
- NorthWest Research Associates, PO Box 3027, Bellevue, WA 98009-3027, Phone 425/644-9660, Fax 425/644-8422, max@nwra.com
- Danish Center for Remote Sensing, Technical University of Denmark, Building 348, Lyngby, DK-2800, Denmark, Phone 454/588-1444, Fax 454/593-1634, ltp@emi.dtu.dk
- National Ice Center, National Oceanic and Atmospheric Administration, 4251 Suitland Road - FOB #4 Room 2301, Washington, D.C. 20395, USA, Phone 301/457-5303, Fax 301/457-5300, tmaksym@natice.noaa.gov
- Department of Atmospheric Science, University of Washington, Box 351640, Seattle, WA 98195, USA, Phone 206/543-4595, Fax 206/543-0308, gad@atmos.washington.edu

Monitoring Pan-Arctic Snowmelt Hydrology Using Active Radar

Michael A. Rawlins University of New Hampshire¹, Kyle C. McDonald California Institute of Technology², Richard B. Lammers University of New Hampshire³, Steve Frolking University of New Hampshire⁴, Mark Fahnestock University of New Hampshire⁵, Charles J. Vörösmarty University of New Hampshire⁶

Hydrological models that simulate the terrestrial water cycle at higher latitudes are dependent on accurate information regarding snowpack accumulation and melt. Melt is typically simulated using time series climate data which, given a sparse network of arctic meteorological stations, may not accurately capture the between-station variability. Remotely sensed estimates of pan-arctic snowpack freeze/thaw state offer the potential of more complete spatial coverage across large, remote areas.

We compared the timing of spring thaw determined from high-temporal resolution active radar data with basin runoff calculated from observed daily river discharge data for fifty-two sub-basins (5,000-10,000 km²) across Canada and Alaska for the spring of 2,000. Algorithms for identifying initial thaw, primary thaw, and final thaw were applied to daily radar backscatter (~25 km resolution) from the SeaWinds scatterometer aboard NASA Quikscat. Radar-derived final thaw occurred close to the time of significant runoff increase in those sub-basins where sufficient snow was present (> ~5 cm SWE). Extending this analysis to the entire pan-arctic drainage basin, for which daily runoff must be interpolated from monthly runoff data, we related the correlations between remote sensing-derived final thaw and onset of snowmelt runoff to snowpack SWE, vegetation cover, and topographic complexity.

 Complex Systems Research Center, Institute for the Study of Earth, Oceans, and Space, University of New Hampshire, Durham, NH 03824, USA, Phone 603/862-1053, Fax 603/862-0188, michael.rawlins@unh.edu

- Jet Propulsion Laboratory, California Institute of Technology, Mail Stop 300-233, 4800 Oak Grove Drive, Pasadena, CA 91001, USA, Phone 818/354-3263, Fax 818/354-9476, kyle.mcdonald@jpl.nasa.gov
- Complex System Research Center, Institute for the Study of Earth, Oceans, and Space, University of New Hampshire, Durham, NH 03824, USA, Phone 603/862-4699, Fax 603/862-0587, richard.lammers@unh.edu
- Complex System Research Center, Institute for the Study of Earth, Oceans, Institute for the Study of Earth, Oce, University of New Hampshire, Durham, NH 03824, USA, Phone 603/862-0244, Fax 603/862-0188, steve.frolking@unh.edu
- Complex System Research Center, Institute for the Study of Earth, Oceans, and Space, University of New Hampshire, Durham, NH 03842, USA, Phone 603/862-5065, Fax 603/862-0188, mf@eos.sr.unh.edu
- Complex System Research Center, Institute for the Study of Earth, Oceans, and Space, University of New Hampshire, Durham, NH 03824, USA, Phone 603/862-0850, Fax 603/862-0587, charles.vorosmarty@unh.edu

Response of the Pan Arctic Ice-Ocean Climate to Atmospheric Circulation Regimes

Jia Wang University of Alaska Fairbanks¹, Bingyi Wu University of Alaska Fairbanks², Meibing Jin University of Alaska Fairbanks³, John Walsh University of Alaska Fairbanks⁴, Motoyoshi Ikeda Hokkaido University⁵

Using a coupled ice-ocean model developed by Wang et al. (2002), we investigate the responses of the Arctic Ocean climate (or ice-ocean system) to the Arctic Oscillation (AO) and the send mode (or so-called Barents Sea Oscillation, BO). Seven high AO index winters and six low AO index winters (similarly, the high and low BO index winters) were simulated by the coupled ice-ocean model under forcing provided by the NCEP/NCAR reanalysis. Statistical analyses and tests were applied to the composite differences between the high and low AO indices. For the high AO index phase that predominated during the 1990s, the results showed a reduction of sea ice in the Arctic Basin accompanied by an increase of sea ice in the Labrador Sea. This pattern resembles the North Atlantic Oscillation seesaw pattern (Roger and van Loon 1979; Wang et al. 1994). During the high AO phase, the arctic surface salinity increases and the surface temperature decreases, implying that more new ice was produced. The enhanced ice production is a consequence of greater ice export from the Arctic Ocean in response to anomalous cyclonic wind stress. From the subsurface layer to the Atlantic water layer, there is also a seesaw pattern in ocean temperature between the Barents and the Labrador Seas. During the high AO phase, the model reproduces the anomalous temperature intrusion of the Atlantic Water. While both the anomalous surface wind stress and the thermodynamical forcing contribute to sea ice and ocean variability, statistical analyses (EOF, regression, etc.) and significance tests (T-test and Ftest) show that the wind stress accounts for a greater portion of these changes during the high AO phase than the thermodynamical forcing. We found that sea ice export is closely related to the BO, rather than the AO.

Drives and Causes: Posters

- 1. International Arctic Research Center, University of Alaska Fairbanks, 930 Koyukuk Drive, Fairbanks, AK 99775, USA, Phone 907/474-2685, Fax 907/474-2643, jwang@iarc.uaf.edu
- 2. Institute of Marine Science, University of Alaska Fairbanks, School of Fisheries and Ocean Sciences, Fairbanks, AK 99775, USA, Phone 907/474-7824, Fax 907/474-7204, bywu@ims.uaf.edu
- 3. Institute of Marine Science, University of Alaska Fairbanks, School of Fisheries and Ocean Sciences, 245 O'Neill Building, Fairbanks, AK 99775, USA, Phone 907/474-7824, Fax 907/474-7204, mbj@ims.uaf.edu
- International Arctic Research Center, University of Alaska Fairbanks, 930 Koyukuk Drive, PO Box 757335, Fairbanks, AK 99775, USA, Phone 907/474-2677, Fax 907/474-2679, jwalsh@iarc.uaf.edu
- Graduate School of Environmental Earth Science, Hokkaido University, Kita North 10-West 5, Sapporo, 060-0810, Japan, Phone +81-11706-2360, Fax +81-11706-4865, mikeda@ees.hokudai.ac.jp

SCIENCE MANAGEMENT, COORDINATION, AND RESOURCES: POSTERS

Toolik Field Station GIS: Spatial Information and Products for a Diversity of Clients

Andrew W. Balser University of Alaska Fairbanks

Toolik Field Station, located at 68 degrees latitude on Alaska's North Slope, supports coordinated, multidisciplinary, ecological research conducted since 1974 by scientists from around the globe. Geographic information is a critical component to, and a direct product of, this invaluable body of ecological knowledge and discovery. Understanding the complex relationships among ecosystem components is vastly augmented through a robust geographic database. Toolik GIS facilitates and expands research science through spatial data development, analyses, mapping, communication, and outreach, both within and beyond the Toolik community. The coordinated Toolik GIS database also extends the life and value of taxpayer-funded scientific data by expanding the applicability of those data to other projects, fostering collaboration, and by providing a context and distribution node for long-term legacy data. Toolik GIS also provides a conduit for the application of basic science toward improved landscape management through cooperative efforts and communication with state and federal management agencies.

Toolik Field Station, 311 Irving I, Institute of Arctic Biology, University of Alaska Fairbanks, Fairbanks, AK 99775, USA, Phone 907/474-2466, Fax 907/474-6967, fnawb@uaf.edu

http://nrm.salrm.uaf.edu/~abalser

http://www.uaf.edu/toolik

Fast Tactical Integration Console (Fast Tactic): Arctic Oceanographic Data Collection and Analysis for SEARCH

Paul Bienhoff Johns Hopkins University Applied Physics Laboratory¹, **Jeff Smart** Johns Hopkins University Applied Physics Laboratory²

Background

Historical arctic science data can be retrieved and analyzed from the Arctic System Science (ARCSS) Data Coordination Center (ADCC) and from a variety of other sources online and in hard copy as well as from various recording media such as CDs, tapes, and paper. SEARCH and arctic scientists will benefit greatly if all the data collected in ongoing arctic science efforts is easy to transfer to the ADCC in a simple electronic form. Fast Tactic provides the capability for an investigator to collect, store, retrieve and analyze data while at sea. Data storage can be either automatic or manual. By storing the data in the Fast Tactic relational database, the investigator can transfer that data more easily into the ADCC or other data storage systems on completion of a cruise.

If more timely exchange of the information is desired for purposes of analyzing data ashore, or to facilitate outreach activities related to science data collection in the field, the Fast Tactic data can be transmitted over satellite communications networks such as those already in use on USCG icebreakers or other arctic-capable science platforms.

Introduction

Fast Tactic is a laptop- or server-based system to automatically collect, process/edit, and use operational and environmental data on-board a ship, submarine, or other platform such as an AUV or buoy. It is designed to store, retrieve, and display ship-collected, historical, and gridded environmental data using a geographic information system which combines a Java Graphical User Interface and a relational database. New data may be compared to historical data from the same geographic area and time period. FAST TACTIC allows a quick analysis of available historical data to locate data gaps in either time or space to make cruise plans that can fill those gaps. Fast Tactic performs the following tasks:

- Plot ownship, historical, and gridded-database vertical profile (point) data (e.g., from CTDs, XBTs, sound velocity sensors);
- Plot along-track data (e.g., sound velocity, bathymetry, sediment thickness, ice thickness);
- Compare cruise or other platform-collected data and historical data (preloaded from the ADCC or other sources before the cruise);
- Generate statistics to determine if data are within normal bounds;
- Automatically extract profiles when a submarine, buoy, or UUV conducts a depth change.

By providing access to all data acquired within a cruise, the user is able to synthesize a broad picture of a survey area. When a ship loiters in a particular region, the Fast Tactic graphical displays enable the user to see how the environment changes over time and across the region. A statistics function summarizes environmental conditions for mission/cruise reports.

Fast Tactic has been successfully installed on two U.S. Navy submarines. In each installation, ownship sensor data were automatically extracted from an existing local area network.

Fast Tactic Key Capabilities

Fast Tactic provides the following key capabilities:

- Easy access to and display of current and past data;
- Automated data storage in a relational database (facilitates post-cruise data handoff);
- Comparison of various data sources is made simple;
- Visual and numerical data presentation.

Manipulation of Fast Tactic displays is simple: selection of parameters for display on a chart/graph is made with the mouse, without typing on the keyboard.

Demonstration System - SOARED

A demonstration system, called the Submarine Operational And Research Environmental Database (SOARED) is provided at http://wood.jhuapl.edu/ soared. SOARED is populated with the following publicly available arctic data sets:

- Science Ice Exercise (SCICEX) '95 CTD Data
- National Oceanographic Data Center (NODC)

Science Management, Coordination, and Resources: Posters

Historical CTDs

- Generalized Digital Environmental Model (GDEM) winter and spring temperature, salinity, and sound speed [Note - the GDEM data are subsampled to a 30-nmi grid to compensate for the approach to the North Pole, where five minutes of longitude asymptote to zero nautical mile spacing]
- SCICEX '95 Bathymetry (sampled once/minute)
- SCICEX '96 Hi and Lo Resolution Ice Keel Data

The user can "click and drag" with the mouse to select the desired region, or type explicit latitude and longitude bounds into the numeric query screen to retrieve data from the geographic area of interest.

Fast Tactic provides a powerful tool for evaluating environmental conditions that affect cruise and science decisions. Its particular focus is on submarines operating under ice in the Arctic. The ability to examine ice draft data over a track or operating area for thin ice is a particularly useful feature, allowing the submarine crew to quickly locate areas of thin ice where surfacing can be done safely.

SOARED Interface Features

The SOARED graphical user interface (GUI) is designed to facilitate access to the underlying database using simple mouse operations (point, click, and drag). For example, defining a region is quickly and easily accomplished by using the "click and drag" technique. Additionally, various data display options are available by simply clicking a checkbox option. For example, by selecting the PLOTS option, a color-coded X-Y plot is automatically displayed on the screen.

When displaying multiple data parameters at once, each parameter can be removed from and returned to view by simply clicking on a toggle key. Similarly, individual depth profiles or along-track data segments can be highlighted using the mouse: this capability allows one to quickly identify data and associated regions of special interest, such as thin or no ice cover locations.

Summary

Fast Tactic provides the capability for an investigator to collect, store, retrieve, and analyze data while at sea or ashore. The system can be used to complement other science data storage systems, or as a standalone database. Data storage can be either automatic or manual. By storing the data in the Fast Tactic relational database, the investigator can transfer that data more easily into the ADCC or other data storage systems on completion of a cruise. Fast Tactic also allows a quick analysis of available historical data to locate data gaps in either time or space to make cruise plans that can fill those gaps. Manipulation and examination of Fast Tactic displays is simple: selection of parameters for display on a chart or graph is made with the mouse, without typing on the keyboard.

- Strategic Systems/Ocean Engineering, Johns Hopkins University Applied Physics Laboratory, 11100 Johns Hopkins Road, Laurel, MD 20723, USA, Phone 443/778-4323, Fax 443/778-6864, Paul.Bienhoff@jhuapl.edu
- 2. Johns Hopkins University Applied Physics Laboratory, 11100 Johns Hopkins Road, Laurel, MD 20723, USA, Phone 443/778-4323, Fax 443/778-6864, Jeff.Smart@jhuapl.edu

Use of an International Fleet of Polar Rovers to Perform Long-Range Transects of Polar Seas, Acquiring Key Climate-System Data

Frank D. Carsey California Institute of Technology¹, **Alberto E. Behar** California Institute of Technology²

Sea ice is an interesting material when examined as an environmental integrator as has been discussed recently in papers by Fetterer and Untersteiner and Richter-Menge. The annual cycle of ice production represents a cycle of heat flux for the region north of 70°N, of only 20 W/m², a very high sensitivity. Investigators monitoring this sea ice thickness using submarine upward-looking sonar find multiyear variation in mean ice thickness to be significant, although there is a vigorous disagreement on the interpretation. Thus, the sea ice thickness is, on the one hand a sensitive integrative indicator of large-scale seasonal fluxes, and on the other hand a signal that involves expensive logistics, and in the end, a variable that is difficult to interpret.

The realistic use of sea ice thickness as a valuable climate indicator requires that the numerical simulation of processes controlling thickness be made more accurate and that the measurement of the thickness distribution, required to support model development on the short term and initiate and validate model results on the longer term, be made sufficiently accurate and extensive. Clearly, determination of sea ice thickness distribution from space is highly desirable; however, sea ice, including its snowcover, is spatially and electromagnetically complex such that the development of a spaceborne approach is a significant challenge; it may well be a decade or more before such measurements are made. For the intervening period, and for validation of the instruments designed for space deployment, a surface rover-based strategy is capable and cost effective.

The NASA planetary program relies on rover-based science, and NASA has an aggressive program in the development of scientific and operational autonomy to advance in situ explorations. These rover designs vary widely, but some are clearly of use in Earth science, and the Inflatable Rover is, in particular, an excellent candidate for long-range, solar-powered, autonomous transects of the Arctic Ocean (or other ice-covered sea), and there are a number of ice-thickness determination instruments in various stages of development for measuring sea ice thickness distribution with accuracy comparable to the submarine results.

IPY4 is gaining momentum around the world, and a polar rover program constitutes an excellent activity in that program. Ice covered seas are a mix of international and national (EEZ) waters, and the climatological processes of interest that act on them are clearly global; this science is inherently international. The technologies required for an autonomous scientific transect of the Arctic Ocean or the Southern Ocean are similarly of wide interest. Participation in the polar rover fleet can be at a variety of levels; a nation or agency can supply an entire instrumented rover or a subsystem such as an instrument. A workable fleet would be two-to-four vehicles, each addressing a separate aspect of the sea ice-atmosphere-ocean system (e.g. ice thickness, radiation balance, microwave properties, snow character, weather, air chemistry) and collaborating where appropriate.

We will discuss rover design issues, progress in polar rover deployments to date, instrumentation possibilities, and an approach to forming an international team of ice and climate rovers for an opportunity such as IPY4.

- Jet Propulsion Laboratory, California Institute of Technology, MS 300-323, 4800 Oak Grove Drive, Pasadena, CA 91109, USA, Phone 818/354-8163, Fax 818/393-6720, fcarsey@jpl.nasa.gov
- Jet Propulsion Laboratory, California Institute of Technology, ms 107, 4800 Oak Grove Drive, Pasadena, CA 91109, USA, Phone 818/354-4417, Fax 818/354-8172, alberto.behar@jpl.nasa.gov

Metadata, Long-Term Archiving and ARCSS Data Coordination Center Data-Management Services

Rudolph J. Dichtl University of Colorado¹, **Chris McNeave** University of Colorado², **Nancy Auerbach** University of Colorado³

Metadata describe the "who, what, where, when, why, and how" of data sets and are crucial to an investigator looking for suitable data to answer specific research questions.

Metadata comprise information about the data, and preserve the usefulness of data over time. Numerous examples demonstrate that data can become useless if relevant metadata, or information about data, are missing (National Research Council 1995). The Arctic System Science (ARCSS) Data Coordination Center's (ADCC) emphasis on metadata is an important factor that sets it apart from archives without a long-term perspective. The ADCC collects, reviews, packages, and presents metadata with every data set. Because the research community can use data for purposes that may differ from the original reason the data were collected, the long-term archive of ARCSS data has a much broader audience than just ARCSS investigators.

The ADCC is the central, long-term archive for data collected by the National Science Foundation's ARCSS Program. The ADCC is located at the National Snow and Ice Data Center, which is an information and referral center supporting cryospheric research. The primary goal of the ADCC is to collect ARCSS data and to provide for its long-term preservation and distribution, ensuring that the data will be usable by both current global change researchers and future generations.

The ARCSS Program, by definition, is focused on the science of environmental systems, and is defined geographically, rather than by discipline. Because successful system science requires the sharing of data, these programmatic characteristics require strong dedication to the preservation and distribution of ARCSS data (Codispoti et al. 2001). The ADCC maintains high standards for data management to meet the needs of the current users of the ARCSS data collection, as well as to ensure the long-term viability of the data, by collecting thorough and comprehensive data documentation for all data sets, including metadata.

- ARCSS Data Coordination Center (ADCC), University of Colorado, UCB 449, Boulder, CO 80309-0449, USA, Phone 303/492-5532, Fax 303/492-2468, dichtl@kryos.colorado.edu
- ADCC, University of Colorado, UCB 449, Boulder, CO 80309-0449, USA, Phone 303/492-1390, Fax 303/492-2468, mcneave@kryos.colorado.edu
- 3. ADCC, University of Colorado, UCB 449, Boulder, CO 80309-0449, USA, Phone 303/492-4116, Fax 303/492-2468, auerbach@kryos.colorado.edu

PARCS Data Management in Support of Reconstructions of Arctic Environmental Change

Mathieu Duvall Bates College

Central to the PARCS program is an understanding of arctic environmental change over time periods longer than the historical record (PARCS, 1999, Imperative One). For PARCS, the Data Management Officer (DMO) plays a key role in this process by helping to integrate individual efforts (both modern and proxy) in order to generate a spatial and temporal picture of environmental change. The DMO supports these efforts and adds value to these results by preserving them, and providing supplemental information via a public data archive.

As PARCS research extends beyond the historical record we must be highly critical of the fidelity and chronology of our primary data. As an example, when we constructed the *Paleoenvironmental Atlas of Beringia* (www.ncdc.noaa.gov/paleo/parcs/atlas) the DMO worked closely with the community doing quality control to create the primary data archive thereby ensuring a solid foundation for synthetic efforts based on these data.

PARCS DMOs must have a base-level understanding of the primary data so they can facilitate its calibration. When dealing with multiple proxy indicators such as in the current PARCS project to reconstruct the Holocene Thermal Maximum, multiple calibrations that reconstruct compatible aspects of the environment are needed. In some cases these calibrations are done by the DMO, in other cases, the DMO assembles them into the data archive.

Although individual proxy reconstructions provide a great deal of information about the arctic environment, when these reconstructions are viewed as a network of sites in time and space, their value increases. The third focus of the DMO is to help PARCS assemble this network. For the current PARCS work with arctic temperature (see Hughen et al. talk, this meeting), the DMO worked closely with the working group to gather data from the community and build the site network. The final focus of the DMO is to present the reconstructions. PARCS' philosophy is to present the reconstructions in concert with the primary data and the individual site interpretations. Additionally, we describe the methods used during interpretation and analysis. The result is an integrated resource where one can view our science, and also access data of interest. It is in this area that our collaboration with the World Data Center – A (WDC-A) for Paleoclimatology in Boulder, Colorado, USA, has value. A current development project between PARCS and the WDC-A (due out in July 2004) will support this kind of data resource.

Reference

PARCS, 1999: The Arctic Paleosciences in the Context of Global Change Research – PARCS, Paleoenvironmental Arctic Sciences. ESH Secretariat, AGU, Washington, D.C.

Geology/PARCS Data Coordinator, Bates College, Lewiston, ME 04240, USA, Phone 207/753-6945, Fax 207/786-8334, mduvall@bates.edu

The Hydrologic Cycle and Its Role in Arctic and Global Environmental Change: A Rationale and Strategy for Synthesis Study

Larry Hinzman University of Alaska Fairbanks¹, Charles J. Vörösmarty University of New Hampshire², Roger **G. Barry** University of Colorado³, Mark Fahnestock University of New Hampshire⁴, Henry P. Huntington Huntington Consulting⁵, **Robie** Macdonald Department of Fisheries and Oceans (Canada)⁶, Kyle C. McDonald Jet Propulsion Laboratory⁷, A. David McGuire University of Alaska Fairbanks,⁸, **Donald K. Perovich** Cold Regions Research and Engineering Laboratory⁹, Bruce J. Peterson Marine Biological Laboratory¹⁰, Michael Steele University of Washington¹¹, Matthew Sturm Cold Regions Research and Engineering Laboratory¹², John Walsh University of Alaska Fairbanks¹³, Robert Webb NOAA/ OAR/Climate Diagnostics Center¹⁴, Jonathan Pundsack University of New Hampshire¹⁵

The hydrologic cycle and the environment of the Arctic are changing rapidly. There is mounting evidence that the productivity of terrestrial ecosystems, the balance of energy, water, and carbon, and the dynamics of the Arctic Ocean and atmosphere are all likely to be changing due to a variety of environmental factors including greenhouse warming. Water figures prominently in such changes. The stature and relative abundance of plants may be changing, producing new patterns of feedback to regional and global energy, water, and carbon balances. Increases in freshwater transport to the Arctic Ocean may at some point reduce the formation of North Atlantic Deep Water, resulting in a cooling in the North Atlantic region and a reduction in global ocean circulation. Because such changes are of potentially enormous global importance, a better understanding of arctic hydrology is critical.

There are several notable gaps in our current level of understanding of arctic hydrological systems. At the same time, rapidly emerging data sets, technologies, and modeling resources provide us with an unprecedented opportunity to move substantially forward.

The Arctic Community-Wide Hydrological Analysis and Monitoring Program (Arctic-CHAMP), funded by NSF/ARCSS, was established to initiate a major effort to improve our current monitoring of water cycle variables, and to foster collaboration with the many relevant U.S. and international arctic research initiatives. The first set of projects, funded under ARCSS through the "Freshwater Initiative," links CHAMP, the Arctic/Sub-arctic Ocean Fluxes (ASOF) Programme, and SEARCH. This poster will provide an update on the establishment of the new Arctic-CHAMP Science Management Office, and an overview of ongoing Freshwater Initiative Projects focusing on the arctic hydrologic cycle.

- 1. Water and Environmental Research Center, University of Alaska Fairbanks, PO Box 755860, Fairbanks, AK 99775-5860, USA, Phone 907/474-7331, Fax 907/474-7979, ffldh@uaf.edu
- Water Systems Analysis Group, University of New Hampshire, 39 College Road, Durham, NH 03824-3525, USA, Phone 603/862-0850, Fax 603/862-0587, charles. vorosmarty@unh.edu
- CIRES/NSIDC, University of Colorado, Campus Box 449, Boulder, CO 80309, USA, Phone 303/492-5488, Fax 303/492-2468, rbarry@kryos.colorado.edu
- Institute for the Study of Earth, Oceans, and Space, University of New Hampshire, 39 College Road, Morse Hall, Durham, NH 03824, USA, Phone 603/862-5065, Fax 603/862-0188, mark.fahnestock@unh.edu
- 5. Huntington Consulting, 23834 The Clearing Drive, Eagle River, AK 99577, USA, Phone 907/696-3564, Fax 907/696-3565, hph@alaska.net
- Institute of Ocean Sciences, Department of Fisheries and Oceans (Canada), PO Box 6000, Sidney, BC V8L 4B2 Canada, Phone 250/363-6409, Fax 250/363-6807, macdonaldrob@pac.dfo-mpo.gc.ca

- Terrestrial Science Research Element, Jet Propulsion Laboratory, Mail Stop 300-233, 4800 Oak Grove Drive, Pasadena, CA 91001, USA, Phone 818/354-3263, Fax 818/354-9476, kyle.mcdonald@jpl.nasa.gov
- 8. Institute of Arctic Biology, University of Alaska Fairbanks, 214 Irving I Building, Fairbanks AK, 99775, USA, Phone 907-474-6242, Fax 907-474-6716, ffadm@uaf.edu
- Cold Regions Research and Engineering Laboratory, 72 Lyme Road, Hanover, NH 03755, USA, Phone 603-646-4255, Fax 603-646-4644, perovich@crrel.usace.army.mil
- The Ecosystems Center, Marine Biological Laboratory, 7 MBL Street, Woods Hole, MA 02543, USA, Phone 508-289-7484, Fax 508-457-1548, peterson@mbl.edu
- Polar Science Center Applied Physics Laboratory, University of Washington, 1013 NE 40th Street, Box 355640 Henderson Hall, Seattle, WA 98105-6698, USA, Phone 206-543-6586, Fax 206-616-3142, mas@apl.washington.edu
- 12. Cold Regions Research and Engineering Laboratory, PO Box 35170, Fort Wainwright, AK 99703-0170, USA, Phone 907-353-5183, Fax 907-353-5142, msturm@crrel.usace.army.mil
- International Arctic Research Center (IARC), PO Box 757340, Fairbanks, AK 99775-7340, USA, Phone 907/474-2677, Fax 217/474-2643, jwalsh@iarc.uaf.edu
- National Geophysical Data Center (NGDC), NOAA/OAR/ Climate Diagnostics Center, 325 Broadway, Boulder, CO 80305-3328, USA, Phone 303/497-6967, Fax 303/497-7013, robert.s.webb@noaa.gov
- Water Systems Analysis Group, University of New Hampshire, Durham, NH 03824, USA, Phone 603/862-0552, Fax 603/862-0587, jonathan.pundsack@unh.edu

USGS High Resolution Digital Elevation Models and Data Fusion Research over Teshekpuk Lake C-2, Alaska

John Kosovich United States Geological Survey Rocky Mountain Mapping Center¹, Lori Baer United States Geological Survey Rocky Mountain Mapping Center², Cliff Inbau United States Geological Survey Rocky Mountain Mapping Center³, John List United States Geological Survey Rocky Mountain Mapping Center⁴, Tom DiNardo United States Geological Survey Rocky Mountain Mapping Center⁵, Stacy Welding United States Geological Survey Rocky Mountain Mapping Center⁶

The National Petroleum Reserve-Alaska (NPR-A) consists of a 23 million-acre reserve on the North Slope that was established in 1923 because of the region's promising petroleum potential. Currently, the Bureau of Land Management (BLM) is responsible for proposed oil and gas leasing. BLM's responsibilities include analysis of environmental impacts of proposed oil well placement. Key to this analysis is accurate high-resolution digital elevation data. Through the USGS Land Remote Sensing Program, the BLM has recently acquired Interferometric Synthetic Aperture Radar (IFSAR) as part of an ongoing collection cycle over the NPR-A area. IFSAR products include Digital Surface Model (DSM) and Digital Terrain Model (DTM) bare-earth elevation data at 5-meter post spacing, and Ortho-Rectified Radar Image (ORRI) magnitude data at 1.25-meter resolution. USGS personnel at the Rocky Mountain Mapping Center in Denver, Colorado, have been working closely with BLM-Alaska scientists to provide experimental IFSAR-based products for use in several analytical studies. For example, USGS researchers used the latest hydrographic modeling tools to model flow in an extremely low-relief area of the NPR-A, and presented the results to BLM as a potential solution in their catastrophe simulation. New data-fusion and

three-dimensional perspective products created from combinations of IFSAR, color infrared DOQ, Landsat-7 ETM+ imagery, DLG, and DRG data sources now exist for several sample areas within NPR-A. As of this printing, the USGS and BLM cooperators are evaluating the research results and new products to determine which are most useful to the BLM analyses.

- United States Geological Survey Rocky Mountain Mapping Center, Branch of Research, Technology, and Applications, Box 25046, Denver Federal Center, Denver, CO 80225, USA, Phone 303/202-4301, Fax 303/202-4354, jjkosovich@usgs.gov
- United States Geological Survey Rocky Mountain Mapping Center, Branch of Research, Technology, and Applications, Box 25046, Denver Federal Center, Denver, CO 80225, USA, Phone 303/202-4636, Fax 303/202-4354, labaer@usgs.gov
- United States Geological Survey Rocky Mountain Mapping Center, Branch of Research, Technology, and Applications, Box 25046, Denver Federal Center, Denver, CO 80225, USA, Phone 303/202-4265, Fax 303/202-4354, cinbau@usgs.gov
- United States Geological Survey Rocky Mountain Mapping Center, Branch of Research, Technology, and Applications, Box 25046, Denver Federal Center, Denver, CO 80225, USA, Phone 303/202-4136, Fax 303/202-4354, jelist@usgs.gov
- United States Geological Survey Rocky Mountain Mapping Center, Branch of Research, Technology, and Applications, Box 25046, Denver Federal Center, Denver, CO 80225, USA, Phone 303/202-4106, Fax 303/202-4354, pdinardo@usgs.gov
- United States Geological Survey Rocky Mountain Mapping Center, Branch of Research, Technology, and Applications, Box 25046, Denver Federal Center, Denver, CO 80225, USA

Arctic Sea Ice and Sea Surface Temperature Observations Using Low-Cost Unpiloted Aerial Vehicles

James A. Maslanik University of Colorado¹, Judith A. Curry Georgia Tech University², Greg Holland Aerosonde Pty. Ltd.³, Daniel Fowler Aerosonde Pty. Ltd.⁴

Routine observations of polar ocean and atmospheric conditions present a variety of problems for piloted aircraft. Unpiloted Aerial Vehicles (UAVs) can alleviate many of these problems by providing a relatively lowcost platform capable of collecting a range of researchquality measurements while operating with little risk. One such UAV, the Aerosonde, is undergoing development and testing with two mission periods per year since 2000 in the Barrow, Alaska, area, with flights over pack ice, shore-fast ice and open ocean.

Currently, Aerosondes are capable of collecting air temperature, humidity, pressure, wind speed and direction, digital photographs, and skin temperatures over distances as great as 1,000 km from the launch site. These data have been used to map ice conditions, including ice and lead features, melt ponds, and surface temperature; to photograph the Barrow coastline; and to acquire concurrent atmospheric data along transects and vertical profiles over the ice pack. Additional instrumentation in development includes a laser profiler to retrieve ice roughness and draft, a miniaturized synthetic aperture radar for surface mapping, and broadband pyranometers to measure radiative fluxes. Here, we describe capabilities and limitations of the aircraft, and review results pertaining to investigations of sea ice conditions and sea surface temperatures in and near the marginal ice zone in the Beaufort and Chukchi Seas.

1. Aerospace Engineering Sciences, University of Colorado, University of Colorado, CCAR, 431 UCB, Boulder, CO 80305, USA, Phone 303/492-8974, Fax 303/492-2825, james.maslanik@colorado.edu

- School of Earth and Atmospheric Sciences, Georgia Tech University, ES&T Room 1168, Atlanta, GA 30332-0340, USA, Phone 303/492-5733, Fax 303/492-2825, curryja@eas.gatech.edu
- 3. Aerosonde Pty, Ltd., 41-43 Normanby Road, Notting Hill, Victoria, 3168, Australia, Phone +61-39-544-0866, Fax +61-39-544-0966, g.holland@aerosonde.com
- 4. Aerosonde Pty. Ltd., 41-43 Normanby Road, Notting Hill, Victoria, 3168, Australia, Phone +61-39-544-0866, Fax +61-39-544-0966, d.fowler@aerosonde.com

The Cold Land Processes Pathfinder: A Spaceborne Mission Concept for Cyrosphere Studies

Kyle C. McDonald Jet Propulsion Lab¹, **Simon Yueh** Jet Propulsion Lab², **Donald Cline** NOAA³, **Robert E. Davis** U.S. Army Cold Regions Research and Engineering Lab⁴

Cold land areas, cold areas of the Earth's land surface where water is frozen either seasonally or permanently, form a major component of Earth's hydrologic system, and interact significantly with the global weather and climate system, the geosphere, and the biosphere. The influence of seasonally and permanently frozen land surfaces extends to engineering in cold regions, trafficability for humans and other animals, and a variety of hazards and costs associated with living in cold lands.

The Cold Land Processes Pathfinder (CLPP) mission concept has been developed by the NASA Terrestrial Hydrology Program's Cold Land Processes Working Group to measure critical components of the terrestrial cryosphere. The concept will utilize synergistic active and passive microwave remote sensing to address broad NASA Earth Science Enterprise objectives in hydrology, water resources, ecology, and atmospheric sciences. The CLPP employs a combination of dualfrequency Synthetic Aperture Radar (C- and Ku-band) and dual-frequency radiometers (18- and 37-GHz). The radar and radiometer sensors share a ~2-m reflector antenna with a near-nadir viewing angle. The SAR measurement resolution is better than 100 m, and the passive radiometer footprint is less than 5 km. The swath width is on the order of 25 km. Thus, the CLPP will provide a nearly ideal combination of multifrequency microwave measurements, but at fewer locations around the Earth than an operational mission might.

The CLPP measurements will provide, for the first time, a set of microwave measurements with ideal characteristics to measure and characterize snow over land. The CLPP SAR component is based on a heritage of ground studies and the SIR-C/X-SAR experiment, which demonstrated the ability to measure key snow properties using physically based (i.e., first-principle radiative transfer response to snow properties) retrieval algorithms based on dual-frequency SAR. The CLPP radiometer component is based on extensive understanding of passive microwave remote sensing of snow, and a nearly three-decade legacy of snow estimation using SMMR, SSM/I, and now AMSR. The coarse resolution (~30 km) of these passive sensors, and the significant problems created by complex mixed pixels has limited this approach to empirically based retrievals that are typically valid only for relatively simple terrain. By pairing highfrequency SAR with dramatically improved-resolution radiometry, the CLPP will yield a long-awaited breakthrough in global snow measurement. Frequent reliable measurements of snow water equivalent and snow wetness, even within the limited swaths of this pathfinder, will comprise an improvement in snow measurement several orders of magnitude better than provided by existing ground observation networks.

This work was performed at the Jet Propulsion Laboratory, California Institute of Technology, under contract with the National Aeronautics and Space Administration.

- 1. Terrestrial Science Research Element, Jet Propulsion Lab, Mail Stop 300-233, 4800 Oak Grove Drive, Pasadena, CA 91109, USA, Phone 818/354-3263, Fax 818/354-9476, kyle.mcdonald@jpl.nasa.gov
- 2. Radar Science and Engineering, Jet Propulsion Lab, 4800 Oak Grove Drive, Pasadena, CA 91109, USA, Phone 818/354-3012, Fax 818/393-5285, simon.yueh@jpl.nasa.gov
- National Operational Remote Sensing Hydrology Center, National Weather Service, NOAA, Chanhassen, MN 55317 USA, Phone 952/361-6610, Fax 952/361-6634, cline@ nohrsc.nws.gov
- US Army Cold Regions Research and Engineering Lab, 72 Lyme Road, Hanover, NH 03755-1290, USA, Phone 603/646-4219, Fax 603/646-4278, bert@hanover-crrel.army.mil

Unified Ecoregions of Alaska: 2001

Gregory Nowacki U.S. Forest Service¹, **Page Spencer** National Park Service², **Michael Fleming** U.S. Geological Survey Alaska³, **Terry Brock** U.S. Forest Service⁴, **Torre Jorgenson** ABR Inc.⁵

The Unified Ecoregions of Alaska map portrays major ecosystems of the state of Alaska and neighboring portions of Canada and Russia. The word "unified" in the title refers to the interdisciplinary, interagency, and international effort to derive this broad-scale ecosystem map. The ecoregions, as portrayed on this data set, are large ecosystems primarily defined by climate and topography, with refinements from vegetation patterns, lithology, and surficial deposits. Ecoregions are tens of millions of acres in size and correspond to the Province level of Bailey's hierarchy (1980, 1995).

A total of thirty-two ecoregion units were mapped, representing the major ecosystems of Alaska. Ecoregions were mapped in their entirety, with some spanning international boundaries to include portions of Canada and Russia. These ecoregions are characterized with written descriptions, tables of environmental variables, and photographs.

Reference

- Nowacki, Gregory; Spencer, Page; Fleming, Michael; Brock, Terry; and Jorgenson, Torre. *Ecoregions of Alaska: 2001.* U.S. Geological Survey Open-File Report 02-297 (map)
- 1. U.S. Forest Service, 709 West 9th Street, Juneau, AK 99801, USA
- National Park Service, 240 West 5th Avenue, Anchorage, AK 99501, USA, Phone 907/257-2625, Fax 907/257-2448, page_spencer@nps.gov
- SAIC, U.S. Geological Survey Alaska, 4230 University Drive, Anchorage, AK, 99508, USA, Phone 907/786-7034, Fax 907/786-7036, fleming@usgs.gov
- 4. U.S. Forest Service, 709 West 9th Street, Juneau, AK, 99801, USA
- 5. ABR Inc., 2842 Goldstream Road, Fairbanks, AK 99709, USA, Phone 907/455-6777, Fax 907/455-6781, tjorgenson@abrinc.com

Arctic Observing Based on Ice-Tethered Platforms

Andrey Proshutinsky Woods Hole Oceanographic Institution¹, Eberhard Fahrbach Alfred Wegener Institute for Polar and Marine Research², Jean-Claude Gascard Université Pierre et Marie Curie³, Cecilie Mauritzen Woods Hole Oceanographic Institution⁴, Eddy C. Carmack Department of Fisheries and Oceans Canada⁵, Sergei Priamikov Arctic and Antarctic Research Institute of Roshydromet⁶

In 2003, to address the arctic gap in the ocean observing system, the National Science Foundation funded a project entitled: "An Ice-tethered Instrument for Sustained Observation of the Arctic Ocean" in order to produce an ice-tethered variation of the now operational Moored Vertical Profiler (MVP) instrument developed at WHOI. It is envisioned to deploy a loose array of these expendable Ice-Tethered Profilers (ITPs) to repeatedly sample the upper ocean below the perennial ice pack and telemeter the data back in real time to the lab. Long lifetime and modest cost will permit basin-scale coverage (about 20-30 or more systems) to be maintained through regular seeding of replacement systems as necessary, similar to the surface ice buoys (measuring sea ice drift, sea level atmospheric pressure, and 2-meter air temperature) of the International Arctic Buoy Program (IABP). Operationally, the array will serve as the arctic analogue of the ARGO float program now being initiated for lower latitudes (http://www.argo.ucsd. edu/). Development, prototype construction, and field testing of several ITPs in 2004 and 2005 is underway, with implementation of a full field array of ITPs across the Arctic anticipated in 2006. The ITP array would establish a telecommunications link through the surface ice pack that could also serve as the future backbone for two-way transmissions to buoys, AUVs, and subsurface moorings in the Arctic Ocean.

Ideally, an array of these ice-tethered platforms should serve as a very effective monitoring system of the Arctic Ocean, sea ice, and near-surface atmosphere. In order to facilitate development of this system and to coordinate international efforts in arctic monitoring we propose to hold an international workshop entitled "Arctic Monitoring Based on Ice-Tethered Platforms" at the Woods Hole Oceanographic Institution in June 23-25, 2004. This workshop will be a logical continuation of the Arctic Instrumentation Workshop funded jointly by NSF and WHOI in October 2002 at Monterey Bay Aquarium Research Institute, California. We expect that international experts from Canada, Germany, Great Britain, Norway, Russia, USA, and other countries will brainstorm the idea and will significantly contribute to development and implementation of the full Arctic Ocean monitoring system.

- Department of Physical Oceanography, Woods Hole Oceanographic Institution, Mail Stop 29, 360 Woods Hole Road, Woods Hole, MA 02543, USA, Phone 508/289-2796, Fax 508/457-2181, aproshutinsky@whoi.edu
- 2. Alfred Wegener Institute for Polar and Marine Research, Postfach 120161, Bremerhaven, D-27515, Germany, Phone +49-471-4831-820, Fax +9-471-4831-425, efahrbach@awi-bremerhaven.de
- Laboratoire d'Oceanographie Dynamique et de Climatologie, Université Pierre et Marie Curie, Tour 14-15, 2nd floor, 4 Place Jussieu, Paris, 75252, France, Phone +33-1-4427-7070, Fax +33-1-4427-3805, jga@lodyc.jussieu.fr
- Department of Physical Oceanography, Woods Hole Oceanographic Institution, Mailstop 21, Woods Hole, MA 02543, Phone 508/289-2660, Fax 508/457-2181, cmauritzen@whoi.edu
- Institute of Ocean Sciences, Department of Fisheries and Oceans Canada, 9860 West Saanich Road, Sidney, BC V8L 4B2, Canada, Phone 250/363-6585, Fax 250/363-6746, carmacke@dfo-mpo.gc.ca
- Arctic and Antarctic Research Institute of Roshydromet, 38 Bering Str, St. Petersburg, 199397, Russia, Phone +7-812-352-0096, Fax +7-812-352-2688, priamiks@aari.nw.ru

The Swedish Icebreaker *Oden* as a Research Platform: The Arctic Ocean Experiment 2001

Michael Tjernström Stockholm University¹, **Caroline Leck** Stockholm University²

Many studies indicate that the climate sensitivity of the Arctic is larger than anywhere else on the Earth. Studies with Global Climate Models (GCM) estimate the warming of the Arctic to be ~2-3 time larger than the global average. At the same time, the same GCM models disagree more on the arctic warming than anywhere else on the Earth, ranging from a factor of <1 to a factor of five times the global average. We believe that a large part of this extra arctic uncertainty derives from inadequate descriptions of vital climate processes that are specific to the Arctic. These so-called parameterizations are necessary to describe processes occurring on a spatial and/or temporal scale much smaller that can be explicitly resolved in a GCM. The specific relationships between these processes and the resolved scale atmosphere are always empirical to some degree. The problem is that most of the experimental evidence for such descriptions comes from field experiments in the mid-latitudes and the tropics, and often from land. Due to the very special features of the Arctic Ocean, many such results may be invalid in an arctic setting, and the only remedy to this dilemma is field experiments in the Arctic.

Fieldwork in the central Arctic, however, is much more complicated than at many other locations. Even getting there requires special attention. Much of the work has to be done on ice that is drifting and may break up at any point in time, and the structure of the ice restricts the kind of installations that can be erected. The risk of losing or damaging instrumentation makes one think twice about what is put up on the ice. And even if all this is successful the arctic environment remains quite hostile. It is difficult to move about on the ice and the conditions are quite hostile to modern electronics; during winter, it can become very cold and in summer, everything is very humid. Success thus requires logistics support of an unusual character.

The Arctic Ocean Experiment 2001 (AOE-2001) will be described. This experiment was launched on the Swedish icebreaker Oden to take measurements of boundary-layer dynamics, atmospheric chemistry, aerosol chemistry/physics to help understand the processes that govern cloud formation and cloud characteristics in the summer central Arctic. Complementary observations of marine biology were also performed to investigate links between biological activity in the ice and in open leads and the formation of aerosols. Most of the atmospheric chemistry and aerosol measurements and much of the marine biology work was performed in laboratories onboard, either in the permanent laboratory on the foredeck, or in temporary container-based laboratories. Also, some of the meteorological measurements were performed onboard: a wind profiler, a cloud radar, a scanning passive microwave radiometer and radiosoundings and regular weather station data. Other meteorological measurements were too severely disturbed by the Oden itself, and had to be deployed in the ice. This was done during a three-week ice drift; two sodar systems, a mast with turbulence flux and wind and temperature profile instruments, tethered soundings, and two remote Integrated Surface Flux Facility stations. This undertaking would not have possible without access to a platform like Oden and the logistical support by the Swedish Polar Research Secretariat and by the crew of Oden.

- Department of Meteorology, Stockholm University, Arrhenius lab., Stockholm, SE-106 91, Sweden, Phone +46-816-3110, Fax +46-815-7185, michaelt@misu.su.se
- Department of Meteorology, Stockholm University, Arrhenius lab., Stockholm, SE-106 91, Sweden, Phone +46-816-4354, Fax +46-815-9295, lina@misu.su.se

The Barrow Area Information Database - Internet Map Server (BAID-IMS)

Craig E. Tweedie Michigan State University¹, **Allison M. Graves** Nuna Technologies², **David Zaks** Michigan State University³, **Shawn Serbin** Michigan State University⁴

The Barrow Area Information Database - Internet Map Server (BAID-IMS) is a prototype project that has been developed under the emerging Spatial Data Infrastructure (SDI) activities coordinated by the Digital Working Group (DWG) of the Barrow Arctic Science Consortium (BASC). As well as remote sensing products, topographic maps, and current research information, BAID-IMS contains information about historical research conducted in the Barrow area in northern Alaska dating back to the 1940s. This information is used freely and interactively by researchers, land managers, educators, and the local community to access spatial data and information on terrestrial, marine, freshwater, and atmospheric research in the Barrow area. The Barrow area in this application is defined as the region encompassed between the North Slope village of Barrow in the north, to Teshekpuk Lake in the east, to the villages of Atqasuk in the south, and Wainwright in the west.

All information in this application is accompanied by metadata that meets the standards of the Federal Geographic Data Committee (FGDC), and it is hoped that data will be available for downloading at The Arctic System Science (ARCSS) Data Coordination Center (ADCC) at the National Snow and Ice Data Center (NSIDC) located at the University of Colorado in Boulder, USA. BAID-IMS was developed by the Arctic Ecology Laboratory at Michigan State University and Nuna Technologies under contract to BASC, which is supported by the Office of Polar Programs (OPP) at the National Science Foundation.

 Department of Plant Biology, Michigan State University, 100 North Kedzie Hall, East Lansing, MI 48824, USA, Phone 517/355-1285, Fax 517/432-2150, tweedie@msu.edu

- 2. Nuna Technologies, PO Box 1483, Homer, AK 99603, USA, nunatech@usa.net
- 3. Department of Plant Biology, Michigan State University, 100 North Kedzie Hall, East Lansing, MI 48824, USA, Phone 517/355-1285, Fax 517/432-2150, zaks@msu.edu
- Department of Plant Biology, Michigan State University, 100 North Kedzie Hall, East Lansing, MI 48824, USA, Phone 517/355-1285, Fax 517/432-2150, serbinsh@msu.edu

CEON: A Terrestrial Circum-Arctic Environmental Observatories Network

Craig E. Tweedie Michigan State University¹, **Patrick J. Webber** Michigan State University²

The concept of a terrestrial Circum-arctic Environmental Observatories Network (CEON) was introduced at Arctic Science Summit Week (ASSW) in 2000 at a meeting of the Forum of Arctic Research Operators (FARO: www.faro-arctic.org). CEON is conditioned by the need for increased international integration of research effort and the loss and/or danger of loss of continuous northern high-latitude environmental observations. FARO has endorsed the CEON concept advocating that CEON be developed to promote environmental measurements and dissemination of these to arctic researchers while encompassing and building on the strengths of existing arctic stations and environmental observatory networks. Since 2000, the CEON concept has increasingly received enthusiastic support from a variety of existing networks, disciplinary collaborations, and research stations as well as endorsement from the International Arctic Science Committee (IASC) (www.iasc.no).

Since the formation of a working group at ASSW 2002 to scope and develop the concept of CEON, presentations have been made at meetings of various networks, research collaborations, and polar research boards in Europe, Russia, and the United States in order to make contact and collect feedback from potential CEON stakeholder and user groups. Presentations have focused on the necessity for the CEON initiative to meet and promote the needs of the participating research community, science administrators, policy makers, industry, education, and indigenous communities. In doing so, it has been stressed that CEON should be seen as a network that facilitates and encourages environmental monitoring, which provides linkages between disciplines and existing networks, and connectivity spanning regional to circum-arctic and global scales. Following CEON presentations audiences have been asked to introduce their own bias in the development of CEON by

providing feedback to the following question: "What would you do if you had the opportunity to conduct standardized, long-term, integrated measurements across all research stations and networks in the Arctic?" This approach has facilitated the development of CEON based on the experience, needs, and future directions envisaged by an international and broad range of potential CEON stakeholder and user groups.

The CEON initiative should not be seen as duplicating prior or ongoing research effort, but as an international partnership that aims at forming a logistical and research framework within which ongoing and future research can be oriented to cumulatively form and facilitate long-term research endeavors in the Arctic. Based on recent scoping and development activities and the convention of the first planning meeting in October 2003, this presentation recapitulates the enthusiastic support for the initiation of CEON and outlines a conceptual roadmap for its inception. We invite your thoughts and ideas to facilitate the development of the CEON initiative.

- Department of Plant Biology, Michigan State University, 100 North Kedzie Hall, East Lansing, MI 48824-1031, USA, Phone 517/355-1285, Fax 517/432-2150, tweedie@msu.edu
- Department of Plant Biology, Michigan State University, 100 North Kedzie Hall, East Lansing, MI 48824-1031, USA, Phone 517/355-1284, Fax 517/432-2150, webber@msu.edu

Facilitating Arctic and Geosciences Research with the Former Soviet Union

Marianna Voevodskaya U.S. CRDF¹, David H. Lindeman U.S. CRDF², Shawn Wheeler U.S. CRDF³

The U.S. Civilian Research and Development Foundation (CRDF) for the independent states of the former Soviet Union is a private, nonprofit, grantmaking organization created in 1995 by the U.S. government (National Science Foundation).

The CRDF promotes scientific and technical collaboration between the U.S. and the countries of the former Soviet Union (FSU). The foundation's goals are to support scientific cooperation in basic and applied research; advance the transition of former weapons scientists to civilian activities; and to encourage R&D cooperation between U.S. industry and FSU science.

Three CRDF programs provide support to U.S. scientists engaged in collaborative arctic and geosciences-related research in the FSU. First, under a contract with the National Science Foundation, CRDF provides an office and personnel in Moscow to assist Office of Polar Programs (OPP) and Geosciences Directorate (GEO) grantees and collaborators with programmatic activities, including identifying and communicating with individual and institutional partners, navigating government agencies, facilitating travel and visas, and providing on-site office support to visiting U.S. travelers. Second, the CRDF Cooperative Grants Program allows U.S.-FSU collaborators in arctic sciences and geosciences to apply for two-year R&D grants averaging approximately \$80,000. Third, the CRDF Grant Assistance Program (GAP) enables U.S. government agencies, universities, and other organizations to utilize CRDF's financial and administrative infrastructure to transfer payments, purchase and deliver equipment and supplies, and carry out other project management services to collaborators in Russia and elsewhere in the FSU.

- NSF-CRDF Cooperative Programs/Science Liaison Office, U.S. CRDF, 32A Leninsky Prospect, Room 603, Moscow, 119334, Russia, Phone +7-095-938-5151, Fax +7-095-938-1838, marianna@crdf.org
- 2. Cooperative Grants Program, U.S. CRDF, 1530 Wilson Blvd., Third Floor, Arlington, VA 22209, USA, Phone 703/526-9720, Fax 703/526-9721, cgp@crdf.org
- Grant Assistant Program, U.S. CRDF, 1530 Wilson Blvd., Third Floor, Arlington, VA 22209, USA, Phone 703/526-9720, Fax 703/526-9721, gap@crdf.org

Organizing Committee

James Overland, Chair, Organizing Committee, National Oceanographic and Atmospheric Administration Waleed Abdalati, National Aeronautics and Space Administration John Calder, National Oceanographic and Atmospheric Administration George Hunt, Jr., University of California, Irvine Amanda Lynch, University of Colorado, Boulder James Morison, University of Washington Craig Nicolson, University of Massachusetts Neil Swanberg, National Science Foundation Wendy Warnick, Arctic Research Consortium of the United States Patrick Webber, International Arctic Science Committee

Sponsors

The SEARCH Open Science Meeting was sponsored by the National Science Foundation Office of Polar Programs, along with other agencies participating in the SEARCH Interagency Program Management Committee (IPMC) and the International Arctic Science Committee (IASC).

SEARCH Interagency Program Management Committee Department of Interior Department of Energy Department of Defense National Oceanic and Atmospheric Administration National Aeronautics and Space Administration National Science Foundation Smithsonian Institution U.S. Department of Agriculture

International Arctic Science Committee Member Organizations Canada - Canadian Polar Commission China - Chinese Antarctic Administration Denmark - The Commission for Scientific Research in Greenland Finland - The Academy of Finland France - French National Center for Scientific Research Germany - German Research Foundation Iceland - The Icelandic Research Council Italy - National Research Council of Italy Japan - Science Council of Japan, National Committee on Antarctic Research The Netherlands - The Netherlands Marine Research Foundation Norway - Norwegian Research Council, The Norwegian National Committee on Polar Research Poland - Polish Academy of Sciences, Committee on Polar Research Russia - The Russian Academy of Sciences, The Arctic Research Commission South Korea - Korea Arctic Science Committee, KORDI Sweden - The Royal Swedish Academy of Sciences Switzerland - Swiss Committee on Polar Research United Kingdom - The National Arctic Research Forum USA - The National Academy of Sciences

Appendix B

SEARCH Open Science Meeting Participant List

Knut Aagaard

Polar Science Center - Applied Physics Laboratory University of Washington 1013 NE 40th Street Seattle, WA 98105-6698 Phone 206/543-8942 Fax 206/616-3142 aagaard@apl.washington.edu

Waleed Abdalati

National Aeronautics and Space Administration (NASA) 300 E Street SW - Code YS Washington, D.C. 20546 Phone 202/358-0746 Fax 301/614-5644 wabdalat@hq.nasa.gov

Elaine Abraham

Alaska Native Science Commission 429 L Street Anchorage, AK 99501 Phone 907/258-2672 Fax 907/258-2652 daxootsu@hotmail.com

Jennifer Adam

Department of Civil and Environmental Engineering University of Washington PO Box 352700 Seattle, WA 98195-2700 Phone 206/685-1796 jenny@hydro.washington.edu

Frank A. Aebly

University of Nebraska - Lincoln 214 Bessey Hall Lincoln, NE 98588 Phone 402/304-7589 faebly1@bigred.unl.edu

Lorraine Ahlquist

Biological Sciences Florida International University 11200 SW 8th Street Miami, FL 33199 Phone 305/968-6654 Fax 305/348-1986 chocbzee@aol.com

Syun-Ichi Akasofu

International Arctic Research Center University of Alaska Fairbanks PO Box 757340 Fairbanks, AK 99775-7340 Phone 907/474-7413 Fax 907/474-5662 sakasofu@iarc.uaf.edu

Lilian Alessa

Department of Biology University of Alaska Anchorage 3211 Providence Drive Anchorage, AK 99508 Phone 907/786-1507 Fax 907/786-4607 Fax 907/786-4607 Iil@uaa.alaska.edu

Rainer M.W. Amon

Department of Marine Sciences and Oceanography Texas A&M University at Galveston 5007 Avenue Galveston, TX 77551 Phone 409/740-4733 Fax 409/740-4787 amonr@tamug.edu

Anthony Arendt

Geophysical Institute University of Alaska Fairbanks PO Box 757320 Fairbanks, AK 99775-7320 Phone 907/474-7146 Fax 907/474-7290 anthony.arendt@gi.alaska.edu

David E. Atkinson

Geological Survey of Canada (Atlantic) Bedford Institute of Oceanography PO Box 1006 Dartmouth, NS B2Y 4A2 Canada Phone 902/426-0652 Fax 902/426-4104 datkinso@nrcan.gc.ca

Stacia Backensto

Department of Wildlife and Biology University of Alaska Fairbanks PO Box 757000 Fairbanks, AK 99775-6100 Phone 907/474-7568 ftsab@uaf.edu

Mark Baldwin

Northwest Research Associates 14508 NE 20th Street Bellevue, WA 98007 Phone 425/644-9660 ext 323 mark@nwra.com

Roger C. Bales

University of California - Merced 4225 N Hospital Road, Bldg 1200 PO Box 2039 Merced, CA 95344 Phone 209/724-4348 Fax 209/724-4356 rbales@ucmerced.edu

Andrew W. Balser

Toolik Field Station - Institute of Arctic Biology University of Alaska Fairbanks IAB 311 Irving I Fairbanks, AK 99775 Phone 907/474-2466 Fax 907/474-6184 fnawb@uaf.edu

Valerie A. Barber

SNRAS-Forest Sciences University of Alaska Fairbanks Box 7200-UAF O'Neill 303 Fairbanks, AK 99775-7220 Phone 907/474-6794 Fax 907/474-8164 ffvab@uaf.edu

Paul W. Bartlett

Center for the Biology of Natural Systems (CBNS) Queens College - City University of New York 184 Norfolk Street - 3C New York, NY 10002 Phone 212/477-0262 Fax 718/670-4189 paulwoodsbartlett@hotmail.com

Nicholas Bates

Bermuda Biological Station for Research 17 Biological Station Lane Ferry Reach, GE-01 Bermuda Phone 441/297-1880 ext 210 Fax 441/297-8143 nick@bbsr.edu

Robert Baxter

Department of Biological Sciences - Science Laboratories University of Durham South Road Durham, DH1 3LE UK Phone +44 191 334 1261 Fax +44 191 334 1201 robert.baxter@durham.ac.uk

Richard Beck

Department of Geography University of Cincinnati 401i Branstein Hall Cincinnati, OH 45221-0131 Phone 513/556-3422 Fax 513/556-3370 richard.beck@uc.edu

John L. Bengtson

National Marine Fisheries Service -National Marine Mammal Laboratory National Oceanic and Atmospheric Administration 7600 Sand Point Way NE Seattle, WA 98115 Phone 206/526-4016 Fax 206/526-6615 john.bengtson@noaa.gov

Lennart Bengtsson

Earth System Science Centre Max Planck Institute for Meteorology Harry Pitt Building 3 Earley Gate Reading, RG6 6FN UK Phone +44-118-378-8741 Fax +44-118-378-6413 bengtsson@dkrz.de

Svetlana Berezovskaya

Water and Environmental Research Center University of Alaska Fairbanks PO Box 755860 Fairbanks, AK 99775-5860 Phone 907/474-2783 Fax 907/474-7979 ffslb2@uaf.edu

Margaret R. Berger

Department of Anthropology University of Washington PO Box 353100 Seattle, WA 98195 Phone 206/709-9909 mrberger@u.washington.edu

Matthew D. Berman

Institute of Social and Economic Research University of Alaska Anchorage 3211 Providence Drive Anchorage, AK 99508 Phone 907/786-7716 Fax 907/786-7739 auiser@uaa.alaska.edu

Agnieszka Beszczynska

Climate System Department Alfred Wegener Institute for Polar and Marine Research Bussestrasse 24 Bremerhaven, D-27570 Germany Phone +49 471 4831 1807 Fax +49 471 4831 1797 abeszczynska@awi-bremerhaven.de

Paul A. Bienhoff

Strategic Systems/Ocean Engineering Johns Hopkins University Applied Physics Laboratory 11100 Johns Hopkins Road - MS 24W445 Laurel, MD 20723-6099 Phone 443/778-4323 Fax 443/778-6864 paul.bienhoff@jhuapl.edu

Emily F. Binnian

Science Applications International Corporation U.S. Geological Survey 4230 University Drive Anchorage, AK 99508-1664 Phone 907/786-7033 Fax 907/786-7036 binnian@usgs.gov

Suzanne S. Bishop

Arctic Research Consortium of the United States 4656 Second Street South Arlington, VA 22204 Phone 703/979-7461 Fax 703/979-1440 bishop@arcus.org

Cecilia M. Bitz

Polar Science Center - Applied Physics Laboratory University of Washington 1013 NE 40th Street Seattle, WA 98105 Phone 206/543-1339 Fax 206/616-3142 bitz@atmos.washington.edu

Tegan Blaine

Marine Research Division Scripps Institution of Oceanography UCSD - Mail Code 0244 9500 Gilman Avenue La Jolla, CA 92093 Phone 858/534-8027 Fax 858/822-3310 tblaine@ucsd.edu

Bodil A. Bluhm

School of Fisheries and Ocean Sciences University of Alaska Fairbanks 245 O'Neil Bldg Fairbanks, AK 99775 Phone 907/474-6332 Fax 907/474-7204 bluhm@ims.uaf.edu

James G. Bockheim

Department of Soil Science University of Wisconsin - Madison 1525 Observatory Drive Madison, WI 53706-1299 Phone 608/263-5903 Fax 608/265-2595 bockheim@facstaff.wisc.edu

Ted Bohn

Department of Civil and Environmental Engineering University of Washington PO Box 352700 Seattle , WA 98195-2700 Phone 206/685-1796 tbohn@hydro.washington.edu

William R. Bolton

Water and Environmental Research Center University of Alaska Fairbanks PO Box 755860 Fairbanks, AK 99775-5860 Phone 907/474-7975 Fax 907/474-7979 ftwrb@uaf.edu

Scott G. Borg

Office of Polar Programs - Antarctic Sciences Section Head National Science Foundation 4201 Wilson Boulevard Room 755 Arlington, VA 22230 Phone 703/292-8033 Fax 703/292-9079 sborg@nsf.gov

Joanne Bourgeois

Earth and Space Sciences University of Washington ESS Box 351310 Seattle, WA 98195-1310 Phone 206/543-0489 Fax 206/543-0489 jbourgeo@u.washington.edu

Sara Bowden

University Corporation for Atmospheric Research PO Box 3000 Boulder, CO 80307 Phone 303/497-8636 Fax 303/497-8633 bowden@patriot.net

Timothy Boyd

College of Oceanic and Atmospheric Sciences Oregon State University 104 Oceanography Admin Building Corvallis, OR 97331-5503 Phone 541/737-4035 Fax 541/737-2064 tboyd@oce.orst.edu

Syndonia Bret-Harte

Institute of Arctic Biology University of Alaska Fairbanks PO Box 757000 - Irving I Building, Room 311 Fairbanks, AK 99775-7000 Phone 907/474-5434 Fax 907/474-6967 ffmsb@uaf.edu

Lawson W. Brigham

U.S. Arctic Research Commission 420 L Street suite 315 Anchorage, AK 99501 Phone 907/271-4577 Fax 907/271-4578 USARC@acsalaska.net

David H. Bromwich

Byrd Polar Research Center - Polar Meteorology Group Ohio State University 1090 Carmack Road Columbus, OH 43210 Phone 614/292-6692 Fax 614/292-4697 bromwich.1@osu.edu

Evelyn D. Brown

Institute of Marine Science University of Alaska Fairbanks PO Box 757220 Fairbanks, AK 99775-7220 Phone 907/474-5801 Fax 907/474-1943 ebrown@ims.uaf.edu

Jerry Brown

International Permafrost Association PO Box 7 Woods Hole, MA 02543-0007 Phone 508/457-4982 Fax 508/457-4982 jerrybrown@igc.org

John F. Burkhart

Science Coordination Office Greenland Environmental Observatory PO Box 2039 Merced, CA 95344 Phone 209/724 4347 Fax 520/621-1422 johnny@hwr.arizona.edu

Douglas Burn

Marine Mammals Management U.S. Fish and Wildlife Service 1011 E Tudor Road Anchorage, AK 99516 Phone 907/786-3807 Fax 907/786-3816 Douglas_Burn@fws.gov

David M. Cairns

Department of Geography Texas A&M University 3147 TAMU College Station, TX 77845 Phone 979/845-2783 Fax 979/862-4487 cairns@tamu.edu

John A. Calder

Arctic Research Office National Oceanic and Atmospheric Administration 1315 East West Highway, Room 11362 -R/AR Silver Spring, MD 20910 Phone 301/713-2518 ext 146 Fax 301/713-2519 john.calder@noaa.gov

Frank D. Carsey

Department of Ocean Sciences Jet Propulsion Laboratory of California Institute of Technology MS 300-323 4800 Oak Grove Drive Pasadena, CA 91109 Phone 818/354-8163 Fax 818/393-6720 fcarsey@jpl.nasa.gov

Elizabeth Cassano

CIRES University of Colorado UCB 216 Boulder, CO 80309 Phone 303/735-5808 Fax 303/492-1149 ecassano@cires.colorado.edu

John Cassano

CIRES University of Colorado UCB 216 Boulder, CO 80309-0216 Phone 303/492-2221 Fax 303/492-1149 cassano@cires.colorado.edu

F. Stuart Chapin

Institute of Arctic Biology University of Alaska Fairbanks PO Box 757000 Fairbanks, AK 99775-7000 Phone 907/474-7922 Fax 907/474-6967 fftsc@aurora.uaf.edu

Bo Chen

Polar Research Institute of China State Oceanic Administration 451 Jinqiao Road - Pudong District Shanghai, 200129 China Phone +86-21-58711026 Fax +86-21-58711663 chenbo688@sina.com

Yonghua Chen

Institute of Marine and Coastal Sciences Rutgers University 71 Dudley Road New Brunswick, NJ 08901 Phone 732/932-3704 Fax 732/932-8578 chen@imcs.rutgers.edu

Ron Clarke

Marine Conservation Alliance PO Box 20676 Juneau, AK 99802 Phone 907/523-0731 Fax 907/523-0732 ronclarkemca@alaska.com

Gary D. Clow

Earth Surface Dynamics U.S. Geological Survey Denver Federal Center - MS 980 PO Box 25046 Lakewood, CO 80225-0046 Phone 303/236-5509 Fax 303/236-5349 clow@usgs.gov

J. Kirk Cochran

Marine Sciences Research Center State University of New York at Stony Brook Challenger Hall Stony Brook, NY 11794-5000 Phone 631/632-8733 Fax 631/632-3066 kcochran@notes.cc.sunysb.edu

Patricia L. Cochran

Alaska Native Science Commission University of Alaska Anchorage 429 L Street Anchorage, AK 99501 Phone 907/258-2672 Fax 907/258-2652 pcochran@aknsc.org

Stewart Cohen

Adaptation and Impacts Research Group Institute for Resources Environment and Sustainability University of British Columbia and Environment Canada 2029 West Mall Vancouver, BC V6T 1Z2 Canada Phone 604/822-1635 Fax 604/822-3033 scohen@sdri.ubc.ca

Edward D. Cokelet

Pacific Marine Environmental Laboratory National Oceanic and Atmospheric Administration 7600 Sand Point Way NE Seattle, WA 98115-6439 Phone 206/526-6820 Fax 206/526-6485 edward.d.cokelet@noaa.gov

John Coll

Environmental Research Institute University of the Highlands and Islands Millenium Institute Castle Street Thurso, Caithness, KW14 7JD UK Phone +44 1847 889593 Fax +44 1847 890014 John.Coll@thurso.uhi.ac.uk

Eric Collins

School of Oceanography University of Washington Box 357940 Seattle, WA 98195 Phone 206/221-5755 Fax 206/543-0275 rec3141@u.washington.edu

Roger L. Colony

IARC/Frontier Research Program University of Alaska Fairbanks PO Box 757335 Fairbanks, AK 99775-7335 Phone 907/474-5115 Fax 907/474-2643 rcolony@iarc.uaf.edu

Dennis Conlon

Office of Polar Programs - National Science Foundation 4201 Wilson Boulevard Arlington, VA 22230 Phone 703/292-8029 Fax 703/696-2007 dconlon@nsf.gov

Max Coon

NorthWest Research Associates PO Box 3027 Bellevue, WA 98009-3027 Phone 425/644-9660 ext 332 Fax 425/644-8422 max@nwra.com

Lee W. Cooper

Department of Ecology and Evolutionary Biology University of Tennessee 10515 Research Drive, Room 100 Knoxville, TN 37932 Phone 865/974-2990 Fax 865/974-7896 Icooper@utkux.utk.edu

Robert W. Corell

Atmospheric Policy Program and Kennedy School of Government American Meteorological Society and Harvard University 1401 Oyster Cove Drive Grasonville, MD 21638 Phone 443/994-3643 Fax 410/827-3958 global@dmv.com

Kenneth Coyle

Institute of Marine Science University of Alaska Fairbanks PO Box 757220 Fairbanks, AK 99775-7220 Phone 907/474-7705 Fax 907/474-7204 coyle@ims.uaf.edu

Renée D. Crain

Office of Polar Programs National Science Foundation 4201 Wilson Boulevard, Room 755 Arlington, VA 22230 Phone 703/292-8029 Fax 703/292-9082 rcrain@nsf.gov

Kathleen Crane

Arctic Research Office National Oceanic and Atmospheric Administration 1315 East West Highway, R/AR Silver Spring, MD 20910 Phone 301/713-2518 ext 147 Fax 301/713-2519 kathy.crane@noaa.gov

Judith A. Curry

School of Earth and Atmospheric Sciences Georgia Institute of Technology ES&T Room 1168 Atlanta, GA 30332-0340 Phone 404/894-3955 Fax 404/894-5638 curryja@eas.gatech.edu

Janet G. Daley

Arctic Research Consortium of the United States 3535 College Road, Suite 101 Fairbanks, AK 99709-3710 Phone 907/474-1600 Fax 907/474-1604 daley@arcus.org

Jody W. Deming

School of Oceanography University of Washington Box 357940 Seattle, WA 98195 Phone 206/543-0845 Fax 206/543-0275 jdeming@u.washington.edu

Jennie N. Deo

Department of Anthropology University of Washington PO Box 353100 Seattle, WA 98195-3100 Phone 206/685-6650 jdeo@u.washington.edu

Láona DeWilde

Department of Biology University of Alaska Fairbanks PO Box 82175 Fairbanks, AK 99708 Phone 907/458-7867 ftld1@uaf.edu

Rudy J. Dichtl

CIRES/NSIDC University of Colorado Campus Box 449 Boulder, CO 80309-0449 Phone 303/492-5532 Fax 303/492-2468 dichtl@kryos.colorado.edu

Robert Dickson

Centre for Environment, Fisheries, and Aquaculture Science Pakefield Road Lowestoft Suffolk, NR33 0HT UK Phone +44 1502-562-244 Fax +44 1502-513-865 r.r.dickson@cefas.co.uk

Jane V. Dionne

Office of Polar Programs - National Science Foundation 4201 Wilson Boulevard, Room 755S Arlington, VA 22230 Phone 703/292-8029 Fax 703/292-9082 jdionne@nsf.gov

Richard A. Dirks

Joint Office for Science Support University Corporation for Atmospheric Research PO Box 3000 Boulder, CO 80307-3000 Phone 303/497-8151 Fax 303/497-8158 dirks2@ncar.ucar.edu

George J. Divoky

Institute of Arctic Biology University of Alaska Fairbanks Fairbanks, AK 99775 Phone 206/365-6009 fngjd@uaf.edu

Thomas A. Douglas

Cold Regions Research and Engineering Laboratory PO Box 35170 Fort Wainwright, AK 99703-0170 Phone 907/353-9555 Fax 907/353-5142 Thomas.A.Douglas@erdc.usace.army.mil

Sheldon D. Drobot

Polar Research Board The National Academies 500 Fifth Street NW Washington, D.C. 20001 Phone 202/334-1942 sdrobot@nas.edu

Paul Duffy

Department of Forest Sciences University of Alaska PO Box 757200 Fairbanks, AK 99775 Phone 970/416-6488 paul.duffy@uaf.edu

Kenneth H. Dunton

Marine Science Institute University of Texas at Austin 750 Channelview Drive Port Aransas, TX 78373-5015 Phone 361/749-6744 Fax 361/749-6777 dunton@utmsi.utexas.edu

Mathieu Duvall

Department of Geology Bates College Lewiston, ME 04210 Phone 207/753-6945 Fax 207/786-8334 mduvall@bates.edu

Mark B. Dyurgerov

Institute of Arctic and Alpine Research University of Colorado Campus Box 450 Boulder, CO 80309-0450 Phone 303/492-5800 Fax 303/492-6388 dyurg@tintin.colorado.edu

Claire Eamer

Northern Climate Exchange Northern Research Institute Yukon College Whitehorse, YT Y1A 5K4 Canada Phone 867/668-8862 Fax 867/668-8734 ceamer@yukoncollege.yk.ca

Robert Edson

Center for Energy and Environmental Research Altarum 4401 Ford Avenue Suite 800 Arlington, VA 22302 Phone 703/575-1682 Fax 703/575-5347 robert.edson@altarum.org

Nancy Edtl

Alaska Native Science Commission 429 L Street Anchorage, AK 99501 Phone 907/258-2672 Fax 907/258-2652 nedtl@aknsc.org

Ross Edwards

Division of Hydrologic Sciences Desert Research Institute 2215 Raggio Parkway Reno, NV 89512 Phone 775/673-7300 redwards@dri.edu

Paul Egerton

Address Not Available

Hajo Eicken

Geophysical Institute University of Alaska Fairbanks PO Box 757320 903 Koyokuk Drive Fairbanks, AK 99775-7320 Phone 907/474-7280 Fax 907/474-7290 hajo.eicken@gi.alaska.edu

Jennifer L. Engels

Department of Geology and Geophysics University of Hawaii 1680 East West Road - Post 842C Honolulu, HI 96822 Phone 808/956-4776 Fax 808/956-3188 engels@hawaii.edu

Ryan Engstrom

Department of Geography San Diego State University 5500 Campanile Drive San Diego, CA 92182-4493 Phone 619/594-8037 Fax 619/594-4938 rengstro@rohan.sdsu.edu

Rene Eppi

International Activites Office National Oceanic and Atmospheric Administration 1315 East West Highway, R/IA Silver Spring, MD 20910 Phone 301/713-2469 Fax 301/713-1459 Rene.Eppi@noaa.gov

Karl A. Erb

Office of Polar Programs - National Science Foundation 4201 Wilson Boulevard, Room 755 S Arlington, VA 22230 Phone 703 / 292-8030 Fax 703 / 292-9081 kerb@nsf.gov

L.J. Evans

Arctic Research Consortium of the United States 3535 College Road, Suite 101 Fairbanks, AK 99709-3710 Phone 907/474-1600 Fax 907/474-1604 Ijevans@arcus.org

Stephanie Fabritius

Department of Biology Southwestern University 1001 E University Avenue Georgetown, TX 78626 Phone 512/863-1620 Fax 512/863-1744 fabritis@southwestern.edu

Mark Fahnestock

Institute for the Study of Earth, Oceans, and Space University of New Hampshire 39 College Road - Morse Hall Durham, NH 03824 Phone 603/862-5065 Fax 603/862-0188 mark.fahnestock@unh.edu

Kelly K. Falkner

College of Oceanic and Atmospheric Sciences Oregon State University 104 Ocean Admin Building Corvallis, OR 97331-5503 Phone 541/737-3625 Fax 541/737-2064 kfalkner@coas.oregonstate.edu

Terry Fenge

Inuit Circumpolar Conference Canada 170 Laurier Avenue West Ottawa, ON K1P 5V5 Canada Phone 613/563-2642 Fax 613/565-3089 tfenge7006@rogers.com

Dan Ferguson

Arctic Research Consortium of the United States 3535 College Road, Suite 101 Fairbanks, AK 99709-3710 Phone 907/474-1600 Fax 907/474-1604 dan@arcus.org

Florence Fetterer

Cooperative Institute for Research in Environmental Sciences National Snow and Ice Data Center University of Colorado Campus Box 449 Boulder, CO 80309-0449 Phone 303/492-4421 Fax 303/492-2468 fetterer@kryos.colorado.edu

Greg L. Finstad

Reindeer Research Program School of Agriculture and Land Resources Management University of Alaska Fairbanks PO Box 757200 Fairbanks, AK 99775-7200 Phone 907/474-6055 ffglf@uaf.edu

J. Benjamin Fitzhugh

Department of Anthropology University of Washington PO Box 353100 Seattle, WA 98195-3100 Phone 206/543-9604 Fax 206/543-3285 fitzhugh@u.washington.edu

Bruce Forbes

Arctic Centre University of Lapland PO Box 122 Rovaniemi, FIN-96101 Finland Phone +358/16341-2710 Fax +358/16341-2777 bforbes@urova.fi

David Forcucci

Department of Science United States Coast Guard 1519 Alaska Way South Seattle, WA 98134 Phone 206/217-6648 Fax 206/217-6678 DForcucci@pacnorwest.uscg.mil

James Ford

Department of Geography University of Guelph 454 Janefield Avenue, Apt 101 Guelph, ON N1G 4R8 Canada Phone 519/824-4120 ext 54175 jford01@uoguelph.ca

Jesse Ford

Department of Fisheries and Wildlife Oregon State University 104 Nash Hall Corvallis, OR 97331-3803 Phone 541/737-1960 Fax 541/737-1980 fordj@ucs.orst.edu

Mari Forster

Polar Science Center - Applied Physics Laboratory University of Washington 1013 NE 40th Street Seattle, WA 98105 Phone 206/543-1317 Fax 206/616-3142 mari@apl.washington.edu

Richard R. Forster

Department of Geography University of Utah 260 S Central Campus Drive, Room 270 Salt Lake City, UT 84112 Phone 801/581-3611 Fax 801/581-8219 rick.forster@geog.utah.edu

Louis Fortier

Biology Department Université Laval GIROQ Sainte-Foy, QC G1K 7P4 Canada Phone 418/656-5646 Fax 418/656-2339 louis.fortier@bio.ulaval.ca

Catherine Foster

Department of Anthropology University of Washington PO Box 353100 Seattle, WA 98103 Phone 206/685-6650 cwfoster@u.washington.edu

Jennifer Francis

Institute of Marine and Coastal Sciences Rutgers University 74 McGruder Road Highlands, NJ 07732 Phone 732/708-1217 Fax 732/872-3088 francis@imcs.rutgers.edu

Oliver W. Frauenfeld

National Snow and Ice Data Center University of Colorado UCB 449 Boulder, CO 80309-0449 Phone 303/735-0247 Fax 303/492-2468 oliverf@kryos.colorado.edu

Steven Frenzel

U.S. Geological Survey 4230 University Drive Fairbanks, AK 99508 Phone 907/786-7107 Fax 907/786-7150 sfrenzel@usgs.gov

Lowell W. Fritz

National Marine Mammal Laboratory-Alaska Fisheries Science Center National Marine Fisheries Service 7600 Sand Point Way NE Seattle, WA 98115 Phone 206/526-4246 Fax 206/526-6615 lowell.fritz@noaa.gov

Tore Furevik

Geophysical Institute and Bjerknes Centre for Climate Research University of Bergen Allégaten 70 Bergen, 5007 Norway Phone +47 55 58 26 91 Fax +47 55 58 98 81 tore@gfi.uib.no

Corrie K. Garrison

Arctic Research Consortium of the United States 3535 College Road, Suite 101 Fairbanks, AK 99709 Phone 907/474-1600 Fax 907/474-1604 corrie@arcus.org

Jean-Claude Gascard

Laboratoire d'Oceanographie Dynamique et de Climatologie Universite Pierre et Marie Curie Tour 14-15, 2nd floor 4 Place Jussieu Paris, 75252 France Phone +33 1/44 27 70 70 Fax +33 1/44 27 38 05 jga@lodyc.jussieu.fr

Alexander Gavrilov

Centre for Marine Science and Technology Curtin University of Technology GPO Box U1987 Perth , 6845 Australia Phone +61 8 9266 4696 Fax +61 8 9266 4799 A.Gavrilov@cmst.curtin.edu.au

S. Craig Gerlach

Department of Anthropology University of Alaska Fairbanks PO Box 757720 Fairbanks, AK 99775-7720 Phone 907/474-6752 Fax 907/474-7453 ffscg@uaf.edu

Douglas J. Goering

Department of Mechanical Engineering University of Alaska Fairbanks 323 Duckering Building PO Box 755905 Fairbanks, AK 99775-5900 Phone 907/474-5059 Fax 907/474-6141 ffdjg@uaf.edu

Barry Goodison

Meteorological Services of Canada Environment Canada 4905 Dufferin Street Downsview, ON M3H 5T4 Canada Phone 416/739-4345 Fax 416/739-5700 barry.goodison@ec.gc.ca

Judy C. Gottlieb

Alaska Field Directors Office - National Park Service U.S. Department of the Interior 240 West 5th Avenue, Room 114 Anchorage, AK 99501 Phone 907/644-3505 Fax 907/644-3516 judy_gottlieb@nps.gov

Rolf R. Gradinger

Institute of Marine Science University of Alaska Fairbanks 245 ONeil Building Fairbanks, AK 99775-7220 Phone 907/474-7407 Fax 907/474-7204 rgradinger@ims.uaf.edu

Jacqueline M. Grebmeier

Department of Ecology and Evolutionary Biology University of Tennessee 569 Dabney Hall Knoxville, TN 37996-1610 Phone 865/974-2592 Fax 865/974-3067 jgrebmei@utk.edu

Thomas C. Grenfell

Department of Atmospheric Sciences University of Washington Box 351640 Seattle, WA 98195-1640 Phone 206/543-9411 Fax 206/543-0308 tcg@atmos.washington.edu

Roda Grey

Health Department Inuit Tapiriit Kanatami 170 Laurier Ave West, Suite 510 Ottawa, ON K1P 5V5 Canada Phone 613/238-8181 ext 286 Fax 613/234-1991 grey@itk.ca

Paul Grogan

Department of Biology Queen's University Kingston, ON K7L 3N6 Canada Phone 613/533-6152 Fax 613/533-6617 groganp@biology.queensu.ca

Vladimir Gruzinov

State Oceanographic Institute 6, Kropotkinsliy Pereulok Moscow, 119838 Russia Phone +7/095-292-7143 Fax +7/095-292-7650 polarf@meteo.ru

Ismail Gultepe

AES - Cloud Physics Research Division Environment Canada 4905 Dufferin Street Toronto, ON M3H 5T4 Canada Phone 416/739-4607 Fax 416/739-4211 ismail.gultepe@ec.gc.ca

Cheryl Haase

Geophysical Institute - GINA Project University of Alaska Fairbanks 903 Koyukuk Drive Fairbanks, AK 99775 Phone 907/474-6522 chaase@gi.alaska.edu

Birgit Hagedorn

Department of Earth and Space Sciences University of Washington PO Box 351360 Seattle, WA 98195 Phone 206/543-4571 hagedorn@u.washington.edu

Sirpa Hakkinen

Goddard Space Flight Center National Aeronautics and Space Administration (NASA) Code 971 Greenbelt, MD 20771 Phone 301/614-5712 Fax 301/614-5644 hakkinen@gsfc.nasa.gov

Alex Hall

Department of Atmospheric Sciences University of California Los Angeles 405 Hilgard Avenue, Box 951565 Los Angeles, CA 90095 Phone 310/206-5253 Fax 310/206-5219 alexhall@atmos.ucla.edu

David Halpern

Executive Office of the President Office of Science and Technology Policy Eisenhower Executive Office Building, Room 431 Washington, D.C. 20502 Phone 202/456-6038 Fax 202/456-6027 dhalpern@ostp.eop.gov

Lawrence C. Hamilton

Department of Sociology HSSC University of New Hampshire 20 College Road Durham, NH 03824-3509 Phone 603/862-1859 Fax 603/862-3558 lawrence.hamilton@unh.edu

Magda Hanna

Applied Technology Department National/Naval Ice Center 4251 Suitland Road - FB4, Room 2301 Washington, D.C. 20395 Phone 301/394-3120 Fax 301/394-3200 mhanna@natice.noaa.gov

Yoshinobu Harazono

International Arctic Research Center University of Alaska Fairbanks 930 Koyukuk Drive Fairbanks, AK 99775 Phone 907/474-5515 y.harazono@uaf.edu

Bent Hasholt

Institute of Geography University of Copenhagen Øster Voldgade 10 Copenhagen, DK-1350 Denmark Phone +45/3532-2500 Fax +45/3532-2501 bh@geogr.ku.dk

Robert L. Hawley

Earth and Space Sciences University of Washington 63 Johnson Hall Seattle, WA 98195 Phone 206/616-5393 Fax 206/543-0489 bo@u.washington.edu

Mads Peter Heide-Jørgensen

NMML - National Marine Fisheries Service National Oceanic and Atmospheric Administration 7600 Sand Point Way NE Seattle, WA 98115 Phone 206/526-6680 Fax 206/526-66615 madspeter.heide-joergensen@noaa.gov

Steve Heimel

Science and Environment Department Alaska Public Radio Network 810 E 9th Avenue Anchorage, AK 99501 Phone 907/263-7415 Fax 907/263-7425 steve@aprn.org

Greg Henry

Department of Geography University of British Columbia 1984 West Mall Vancouver, BC V6T 1Z2 Canada Phone 604/822-2985 Fax 604/822-6150 ghenry@geog.ubc.ca

Adelheid Herrmann

Native American Fish and Wildlife Society 131 W 6th Avenue #3 Anchorage, AK 99501 Phone 907/222-6005 Fax 907/222-6082 aknafws@alaska.net

Heather Heuser

Department of Forestry University of Washington College of Forest Resources Box 352100 Seattle, WA 98195 Phone 206/543-5777 Fax 206/543-3254 hdheuser@u.washington.edu

William Hibler

International Arctic Research Center University of Alaska Fairbanks PO Box 757320 Fairbanks , AK 99775-7320 Phone 907/474-7569 Fax 907/474-2643 billh@iarc.uaf.edu

Raymond C. Highsmith

School of Fisheries and Ocean Sciences University of Alaska Fairbanks PO Box 757220 Fairbanks, AK 99775-7220 Phone 907/474-7836 Fax 907/474-5804 highsmith@ims.uaf.edu

Bretwood Higman

Department of Earth and Space Sciences University of Washington 3133 NE 84th Street Seattle, WA 98115-4717 Phone 206/526 5389 hig314@U.washington.edu

Philip Higuera

Department of Ecosystem Science and Conservation University of Washington Box 352100 Seattle, WA 98195 Phone 206/543-5777 Fax 206/543-3254 phiguera@u.washington.edu

Sandra Hines

News and Information University of Washington Box 351207 Seattle, WA 98195 Phone 206/543-2580 Fax 206/685-0658 shines@u.washington.edu

Kenneth M. Hinkel

Department of Geography University of Cincinnati ML 131 Cincinnati, OH 45221-0131 Phone 513/556-3421 Fax 513/556-3370 kenneth.hinkel@uc.edu

Larry D. Hinzman

Water and Environmental Research Center University of Alaska Fairbanks PO Box 755860 Fairbanks, AK 99775-5860 Phone 907/474-7331 Fax 907/474-7979 ffldh@uaf.edu

Hans-Jürgen Hirche

Alfred Wegener Institute for Polar and Marine Research Columbusstrasse 1 Building D-2300 Bremerhaven, D-27568 Germany Phone +49-471-4831-1336 Fax +49-471-4831-1149 hhirche@awi-bremerhaven.de

Amy C. Hirons

Institute of Marine Science (IMS) University of Alaska Fairbanks PO Box 757220 Fairbanks, AK 99775-7220 Phone 907/474-5926 Fax 907/474-7204 ftach@uaf.edu

John E. Hobbie

The Ecosystems Center Marine Biological Laboratory 67 Water Street Woods Hole, MA 02543 Phone 508/289-7470 Fax 508/457-1548 jhobbie@mbl.edu

Marika Holland

Climate and Global Dynamics Division National Center for Atmospheric Research PO Box 3000 Boulder, CO 80307 Phone 303/497-1734 Fax 303/497-1700 mholland@ucar.edu

Greg Holloway

Institute of Ocean Sciences (Physics) Department of Fisheries and Oceans (Canada) 9860 West Saanich Road Sidney, BC V8L 4B2 Canada Phone 250/363-6564 Fax 250/363-6746 hollowayg@pac.dfo-mpo.gc.ca

Robert M. Holmes

The Ecosystems Center Marine Biological Laboratory 7 MBL Street Woods Hole, MA 02543 Phone 508/289-7772 Fax 508/457-1548 rholmes@mbl.edu

Benjamin Holt

Oceanography Element Jet Propulsion Laboratory - California Institute of Technology 4800 Oak Grove Drive MS 330-323 Pasadena, CA 91109 Phone 818/354-5473 Fax 818/393-6720 ben@pacific.jpl.nasa.gov

Jennifer L. Horwath

Department of Earth and Space Sciences University of Washington PO Box 351310 Seattle, WA 98195 Phone 206/940-1958 horwath@u.washington.edu

Feng Sheng Hu

Department of Plant Biology University of Illinois - Urbana 265 Morrill Hall 505 S Goodwin Avenue Urbana, IL 61801 Phone 217/244-2982 Fax 217/244-7246 fshu@life.uiuc.edu

Konrad Hughen

Marine Chemistry and Geochemistry Woods Hole Oceanographic Institution 360 Woods Hole Road, MS #25 Woods Hole, MA 02543 Phone 508/289-3353 Fax 508/457-2193 khughen@whoi.edu

Suzan Huney

Polar Science Center - Applied Physics Laboratory University of Washington 1013 NE 40th Street Seattle, WA 98105-6698 Phone 206/543-1261 Fax 206/616-3142 huney@apl.washington.edu

Elizabeth C. Hunke

T-3 Fluid Dynamics Group Los Alamos National Laboratory MS-B216 Los Alamos, NM 87545 Phone 505/665-9852 Fax 505/665-5926 eclare@lanl.gov

Ryan C. Hunt

Arctic Research Consortium of the United States 3535 College Road, Suite 101 Fairbanks, AK 99709 Phone 907/474-1600 Fax 907/474-1604 hunt@arcus.org

George L. Hunt, Jr.

Department of Ecology and Evolutionary Biology University of California 321 Steinhaus Hall Irvine, CA 92697-2525 Phone 949/497-1914 Fax 949/824-2181 glhunt@uci.edu

Orville H. Huntington

Department of Subsistence U.S. Fish and Wildlife Service - Alaska Native Science Commission PO Box 107 Huslia, AK 99746 Phone 907/829-2423 Fax 907/829-2224 orville_huntington@fws.gov

Jennifer Hutchings

International Arctic Research Center University of Alaska Fairbanks PO Box 757320 Fairbanks, AK 99775-7320 Phone 907/474-7569 Fax 907/474-2643 jenny@iarc.uaf.edu

Peter Huybers

Department of Earth, Atmosphere, and Planetary Sciences Massachusetts Institute of Technology 77 Massachusetts Avenue, Room 54-1724 Cambridge, MA 02139-4307 Phone 617/258-6910 phuybers@mit.edu

Motoyoshi Ikeda

Graduate School of Environmental Earth Science Hokkaido University Kita North 10 - West 5 Sapporo, 060-0810 Japan Phone +81/11706-2360 Fax +81/11706-4865 mikeda@ees.hokudai.ac.jp

Janet M. Intrieri

Optical Remote Sensing Division Environmental Technology Laboratory National Oceanic and Atmospheric Administration 325 South Broadway Boulder, CO 80305 Phone 303/497-6594 Fax 303/497-5518 janet.intrieri@noaa.gov

Jaime Jahncke

Department of Ecology and Evolutionary Biology University of California Irvine 321 Steinhaus Hall Irvine, CA 92697 Phone 949/824-4747 Fax 949/824-2181 jjahncke@uci.edu

Chadwick V. Jay

Alaska Science Center - Biological Resources Division U.S. Geological Survey 1011 East Tudor Road Anchorage, AK 99503-6199 Phone 907/786-3856 Fax 907/786-3636 chad_jay@usgs.gov

Anne M. Jensen

Real Estate Science Division Ukpeagvik Iñupiat Corporation PO Box 577 Barrow, AK 99723 Phone 907/852-3050 Fax 907/852-2632 anne.jensen@uicscience.org

Peter G. Johnson

Department of Geography University of Ottawa 60 University Street Ottawa, ON K1N 6N5 Canada Phone 613/562-5800 x1061 Fax 613/562-5145 peterj@aix1.uottawa.ca

Carol Z. Jolles

Department of Anthropology University of Washington PO Box 353100 Seattle, WA 98195-3100 Phone 206/543-7397 Fax 206/543-3285 cjolles@u.washington.edu

Janet C. Jorgenson

Arctic National Wildlife Refuge U.S. Fish and Wildlife Service 101 12th Avenue Room 236 Fairbanks, AK 99701 Phone 907/456-0216 Fax 907/456-0428 janet_jorgenson@fws.gov

Torre Jorgenson

ABR Inc. PO Box 80410 Fairbanks, AK 99708 Phone 907/455-6777 Fax 907/455-6781 tjorgenson@abrinc.com

Edward G. Josberger

Washington Water Scinece Center U.S. Geological Survey 1201 Pacific Avenue, Suite 600 Tacoma, WA 98402 Phone 253/428-3600 ext 2643 Fax 253/428-3614 ejosberg@usgs.gov

Glenn P. Juday

Department of Forest Sciences University of Alaska Fairbanks PO Box 757200 Fairbanks, AK 99775-7200 Phone 907/474-6717 Fax 907/474-7439 gjuday@lter.uaf.edu

Douglas L. Kane

Water and Environmental Research Center University of Alaska Fairbanks PO Box 755860 Fairbanks, AK 99775-5860 Phone 907/474-7808 Fax 907/474-7979 fidlk@uaf.edu

Sung-Ho Kang

Polar Sciences Laboratory Korea Ocean R&D Institute Ansan PO Box 29 Seoul, 425-600 Korea Phone +82-31-4006429 Fax +82-31-4085825 shkang@kordi.re.kr

Eugene Karabanov

Department of Geology University of South Carolina Columbia, SC 29208 Phone 803/777-7668 Fax 803/777-6610 ekarab@geol.sc.edu

Michael J. Karcher

Climate Systems Alfred Wegener Institute for Polar and Marine Research Postfach 120161 Bremerhaven, D-27515 Germany Phone +49/471-4831-1826 Fax +49/471-4831-1797 mkarcher@awi-bremerhaven.de

Anders Karlqvist

Swedish Polar Research Secretariat Box 50 003 Stockholm, SE-104 05 Sweden Phone +46 8673-9601 anders@polar.se

Darrell S. Kaufman

Departments of Geology and Environmental Sciences Northern Arizona University Frier Hall - Knoles Avenue Flagstaff, AZ 86011-4099 Phone 928/523-7192 Fax 928/523-9220 darrell.kaufman@nau.edu

Brendan P. Kelly

School of Fisheries and Ocean Sciences -Juneau Center University of Alaska Fairbanks 11120 Glacier Highway Juneau, AK 99801 Phone 907/465-6510 Fax 907/465-6447 ffbpk@uaf.edu

Anna M. Kerttula

Office of Polar Programs National Science Foundation 4201 Wilson Boulevard, Room 755 S Arlington, VA 22230 Phone 703/292-8029 Fax 703/292-9082 akerttul@nsf.gov

Takashi Kikuchi

Ocean Observation and Research Department Japan Marine Science and Technology Center 2-15, Natsushima-cho Yokosuka, 237-0061 Japan Phone +81-46-867-9486 Fax +81-46-867-9455 takashik@jamstec.go.jp

John S. Kimball

School of Forestry - Numerical Terradynamic Simulation Group (NTSG) University of Montana - Flathead Lake Biological Station 311 BioStation Lane Polson, MT 59860-9659 Phone 406/982-3301 Fax 406/982-3302 johnk@ntsg.umt.edu

Danielle Kitover

Water and Environmental Research Center University of Alaska Fairbanks PO Box 751042 Fairbanks, AK 99775 Phone 907/474-2715 ftdck@uaf.edu

Josh Klauder

Arctic Research Consortium of the United States 3535 College Road, Suite 101 Fairbanks, AK 99709-3710 Phone 907/746-5959 Fax 907/474-1604 josh@arcus.org

David R. Klein

Institute of Arctic Biology University of Alaska Fairbanks PO Box 757020 Fairbanks, AK 99775-7020 Phone 907/474-6674 Fax 907/474-6967 ffdrk@uaf.edu

Yuji Kodama

Institute of Low Temperature Science Hokkaido University Sapporo, 060-0819 Japan Phone +81/11-706-5509 Fax 81/11-706-7142 ffyk@uaf.edu

Gary Kofinas

Institute of Arctic Biology University of Alaska Fairbanks Rm 212 Arctic Health Building PO Box 757000 Fairbanks, AK 99775-7000 Phone 907/474-7078 Fax 907/474-6967 ffgpk@uaf.edu

Stefan Kooman

Water and Environmental Research Center University of Alaska Fairbanks PO Box 755860 Fairbanks, AK 99775-5860 Phone 907/474-2758 Fax 907/474-7979 fnsk1@uaf.edu

Lee Koss

BLM - Alaska State Office U.S. Department of the Interior 222 West 7th Avenue, #13 Anchorage, AK 99513 Phone 907/271-4411 Fax 907/271-5479 Ikoss@ak.blm.gov

Christopher Krembs

Polar Science Center - Applied Physics Laboratory University of Washington Box 355640 1013 NE 40th Street Seattle, WA 98105-6698 Phone 206/685-0272 ckrembs@apl.washington.edu

Richard Krishfield

Department of Geology and Geophysics Woods Hole Oceanographic Institution Clark 128 - MS 23 Woods Hole, MA 02543-1541 Phone 508/289-2849 Fax 508/457-2175 rkrishfield@whoi.edu

Kristján Kristjánsson

Science Division Icelandic Research Council Laugavegur 13 Reykjavik, IS-101 Iceland Phone 354/515-5816 Fax 354/552-9814 kristjank@rannis.is

Igor Krupnik

Arctic Studies Center - Department of Anthropology, MRC 112 Smithsonian Institution 10th and Constitution Avenue NW Washington, D.C. 20560 Phone 202/357-4742 Fax 202/357-2684 krupnik.igor@nmnh.si.edu

Jack Kruse

Department of Geosciences University of Massachusetts 117 N Leverett Road Leverett, MA 01054 Phone 413/367-2240 Fax 413/367-0092 afjak@uaa.alaska.edu

Ronald Kwok

Radar Science and Engineering Jet Propulsion Laboratory (JPL) California Institute of Technology 4800 Oak Grove Drive MS 300-235 Pasadena, CA 91109 Phone 818/354-5614 Fax 818/393-3077 ronald.kwok@jpl.nasa.gov

Carol Ladd

Joint Institute for Study of Atmosphere and Oceans University of Washington 7600 Sand Point Way, Bldg 3 Seattle, WA 98115-6349 Phone 206/526-6024 Fax 206/526-6485 carol.ladd@noaa.gov

Kristin Laidre

National Marine Mammal Laboratory National Oceanic and Atmospheric Administration 7600 Sand Point Way NE Seattle, WA 98115 Phone 206/526-6866 Fax 206/526-6615 kristin.laidre@noaa.gov

Catherine Lalande

Department of Ecology and Evolutionary Biology University of Tennessee 10515 Research Drive, Suite 100, Bldg A Knoxville, TN 37932 Phone 865/974-6160 Fax 865/974-7896 clalande@utk.edu

Richard Lammers

Water Systems Analysis Group University of New Hampshire 39 College Road - Morse Hall Durham, NH 03824 Phone 603/862-4699 Fax 603/862-0587 richard.lammers@unh.edu

Diane Lavoie

School of Earth and Ocean Sciences University of Victoria PO Box 3055 Victoria, BC V8W 3P6 Canada Phone 250/472-4014 Fax 250/472-4004 lavoied@uvic.ca

Seymour Laxon

Centre For Polar Observation and Modelling University College London Pearson Building, Gower St London, WC1E 6BT UK Phone +44/20-7679-3932 Fax +44/20-7679-7883 swl@cpom.ucl.ac.uk

Dawn Laybolt

Department of Anthropology University of Alaska Fairbanks PO Box 757720 Fairbanks, AK 99775-7720 Phone 907/474-7567 Fax 907/474-7009 dawnlaybolt@hotmail.com

Gad Levy

NorthWest Research Associates 14508 NE 20th Street Bellevue, WA 98007 Phone 425/644-9660 ext 324 Fax 425/644-8422 gad@nwra.com

Jianping Li

LASG Chinese Academy of Sciences PO Box 9804 Beijing, 100029 China Phone +86-10-6203-5479 Fax +86-10-6204-3526

Bonnie Light

Polar Science Center - Applied Physics Laboratory University of Washington Box 355640 Seattle, WA 98105 Phone 206/543-9824 Fax 206/616-3142 bonnie@apl.washington.edu

Ronald W. Lindsay

Polar Science Center - Applied Physics Laboratory University of Washington 1013 NE 40th Street Seattle, WA 98105-6698 Phone 206/543-5409 Fax 206/616-3142 lindsay@apl.washington.edu

Glen E. Liston

Department of Atmospheric Science Colorado State University Fort Collins, CO 80523-1371 Phone 970/491-8220 Fax 970/491-8293 liston@iceberg.atmos.colostate.edu

Jiping Liu

School of Earth and Atmospheric Sciences Georgia Institute of Technology Atlanta, GA 30332-0340 Phone 404/385-4414 Fax 404-894-5638 jliu@eas.gatech.edu

Harald Loeng

Department of Marine Environment Institute of Marine Research PO Box 1870 Nordnes Bergen, N-5817 Norway Phone +47/5523-8466 Fax +47/5523-8584 harald.loeng@imr.no

Stefan B. Lopatka

Department of Lands and Resources Nunavut Tunngavik Incorporated PO Box 2229 Cambridge Bay, NU X0B 0C0 Canada Phone 867/983-2517 Fax 867/983-2723 slopatka@polarnet.ca

James R. Lovvorn

Department of Zoology University of Wyoming Laranie, WY 82071 Phone 307/766-6100 Fax 307/766-5625 Iovvorn@uwyo.edu

Glen M. MacDonald

Departments of Geography and Organismic Biology, Ecology, and Evolution University of California Los Angeles 405 Hilgard Avenue Los Angeles, CA 90095-1524 Phone 310/825-2568 Fax 310/206-5976 macdonal@geog.ucla.edu

Diana Magens

Department of Geography University of Kiel Bremerstrasse 30/12 Kiel, 24118 Germany Phone +49-174-7841765 d.magens@gmx.de

James R. Mahoney

United States Climate Change Science Program National Oceanic and Atmospheric Administration 14th Street and Constitution Avenue NW Washington, D.C. 20230 Phone 202/482-6367 Fax 202/482-6318 James.R.Mahoney@noaa.gov

Elizabeth Mahrt

Department of Earth and Space Science University of Washington 721 North 61st Street, #1 Seattle, WA 98103 Phone 206/534-6686 bethpitts@yahoo.com

William F. Manley

Institute of Arctic and Alpine Research University of Colorado Campus Box 450 Boulder, CO 80309-0450 Phone 303/735-1300 Fax 303/492-6388 william.manley@colorado.edu

Suzanne K.M. Marcy

Office of Research and Development U.S. Environmental Protection Agency 222 West 7th Avenue, #19, Room 522 Anchorage, AK 99513 Phone 907/271-2895 Fax 907/271-3424 marcy.suzanne@epa.gov

Elizabeth Marino

Department of Anthropology University of Alaska Fairbanks 255 Gunflint Court Fairbanks, AK 99709 Phone 907/451-6796 ftekm@uaf.edu

Carl J. Markon

EROS Alaska Field Office U.S. Geological Survey 4230 University Drive, Suite 230 Anchorage, AK 99508-4664 Phone 907/786 7023 Fax 907/786 7036 markon@vector.wr.usgs.gov

Philip Marsh

National Water Research Institute Environment Canada 11 Innovation Boulevard Saskatoon, SK S7N 3H5 Canada Phone 306/975-5752 Fax 306/975-5143 philip.marsh@ec.gc.ca

Seelye Martin

School of Oceanography University of Washington Box 357940 Seattle, WA 98195-7940 Phone 206/543-6438 Fax 206/543-6073 seelye@ocean.washington.edu

Herbert D.G. Maschner

Department of Anthropology Idaho State University Campus Box 8005 Pocatello, ID 83209 Phone 208/282-2745 Fax 208/282-4944 maschner@isu.edu

James A. Maslanik

Aerospace Engineering Sciences University of Colorado Campus Box 431 CCAR Boulder, CO 80309-0449 Phone 303/492-8974 Fax 303/492-2825 james.maslanik@colorado.edu

Wieslaw Maslowski

Department of Oceanography Code OC/Ma Naval Postgraduate School 833 Dyer Road, Room 331 Monterey, CA 93943-5122 Phone 831/656-3162 Fax 831/656-2712 maslowsk@ncar.ucar.edu

Jens Matthiessen

Department of Geosystems Alfred Wegener Institute for Polar and Marine Research PO Box 120161 Bremerhaven, D-27515 Germany Phone +49 471-4831-1568 Fax +49 471-4831-1580 jmatthiessen@awi-bremerhaven.de

Nancy G. Maynard

Department of Environment and Health NASA Goddard Space Flight Center Mail Code 900 Greenbelt, MD 20771 Phone 301/614-6572 Fax 301/614-5620 nancy.g.maynard@nasa.gov

Bruce McArthur

Environment Canada Meteorological Service of Canada 4905 Dufferin Street Downsview, ON M3H 5T4 Canada Phone 416/739-4464 Fax 416/739-4281 bruce.mcarthur@ec.gc.ca

Molly McCammon

Alaska Ocean Observing System 1007 West Third Avenue, Suite 100 Anchorage, AK 99501-2340 Phone 907/248-9468 Fax 907/278-6773 mccammon@aoos.org

Julia McCarthy

Arctic Research Consortium of the United States 3535 College Road. Suite 101 Fairbanks, AK 99709 Phone 907/474-1600 Fax 907/474-1604 julia@arcus.org

Joseph R. McConnell

Division of Hydrologic Sciences Desert Research Institute 2215 Raggio Parkway Reno, NV 89512 Phone 775/673-7348 Fax 775/673-7363 jmcconn@dri.edu

Kyle C. McDonald

Terrestrial Science Research Element Jet Propulsion Laboratory California Institute of Technology Mail Stop 300-233 4800 Oak Grove Drive Pasadena, CA 91001 Phone 818/354-3263 Fax 818/354-9476 kyle.mcdonald@jpl.nasa.gov

A. David McGuire

Institute of Arctic Biology University of Alaska Fairbanks 214 Irving I Building Fairbanks, AK 99775 Phone 907/474-6242 Fax 907/474-6716 ffadm@uaf.edu

Fiona McLaughlin

Institute of Ocean Sciences Department of Fisheries and Oceans (Canada) 9860 West Saanich Road Sidney, BC V8L 3R9 Canada Phone 250/363-6527 Fax 250/363-6807 mclaughlinf@pac.dfo-mpo.gc.ca

Shannon McNeeley

Environmental and Societal Impacts Group National Center for Atmospheric Research PO Box 3000 Boulder, CO 80307 Phone 303/497-8122 Fax 303/497-8125 shannon@atd.ucar.edu

Lyn McNutt

Geophysical Institute University of Alaska Fairbanks PO Box 757320 Fairbanks, AK 99775-7320 Phone 907/474-6077 Fax 907/474-7290 Iyn@gi.alaska.edu

Miles McPhee

McPhee Research Company 450 Clover Springs Road Naches, WA 98937 Phone 509/658-2575 Fax 509/658-2575 mmcphee@starband.net

C. Peter McRoy

Institute of Marine Science University of Alaska Fairbanks PO Box 757220 Fairbanks, AK 99775-7220 Phone 907/474-7783 Fax 907/479-2707 ffcpm@uaf.edu

Alison Meadow

Department of Anthropology / IGERT University of Alaska Fairbanks Box 757720 Fairbanks, AK 99775-7720 Phone 907 / 474-7568 ffamm1@uaf.edu

Chanda Meek

Institute of Arctic Biology University of Alaska Fairbanks PO Box 751121 Fairbanks, AK 99775 Phone 907/455-3706 chanda.meek@uaf.edu

Fridtjof Mehlum

KlimaProg / KlimaEffekter Norges Forskningsråd PO Box 2700 - St Hanshaugen Oslo, 0131 Norway Phone +22 03 74 15 Fax +22 03 72 78 fridtjof.mehlum@nhm.uio.no

Humfrey Melling

Institute of Ocean Sciences Department of Fisheries and Oceans Canada PO Box 6000 Sidney, BC V8L 4B2 Canada Phone 250/363-6552 Fax 250/363-6746 mellingh@pac.dfo-mpo.gc.ca

Igor A. Melnikov

Institute of Oceanology Russian Academy of Sciences Nakhimovsky pr 36 Moscow, 117997 Russia Phone +7-095/124-5996 Fax +7-095/124-5983 migor@online.ru

Beverly Melovidov

University of Alaska Fairbanks PO Box 750652 Fairbanks, AK 99775 Phone 907/347-1582 fsbam@uaf.edu

Altie H. Metcalf

Office of Polar Programs National Science Foundation 4605 Winding Brooke Lane Lothian, MD 20711 Phone 703/292-8030 Fax 703/292-9081 ametcalf@nsf.gov

Peter Mikhalevsky

Ocean Sciences Division Science Applications International Corporation 1710 SAIC Drive, MS T1-11-15 McLean, VA 22102 Phone 703/676-4784 Fax 703/893-8753 peter@osg.saic.com

Naja Mikkelsen

Department of Paleoclimate and Glaciology Geological Survey of Denmark and Greenland Yster Voldgade 10 Copenhagen, DK-2400 Denmark Phone +45/3814-2000 Fax +45/3814-2050 nm@geus.dk

Martin W. Miles

2002 Columbine Avenue Boulder, CO 80302 Phone 303/449-7884 Fax 303/494-1141 martin.miles@esaresearch.org

Gifford H. Miller

Institute of Arctic and Alpine Research University of Colorado Campus Box 450 Boulder, CO 80309-0450 Phone 303/492-6962 Fax 303/492-6388 gmiller@colorado.edu

Sue Mitchell

Arctic Research Consortium of the United States 3535 College Road, Suite 101 Fairbanks, AK 99709-3710 Phone 907/474-1600 Fax 907/474-1604 sue@arcus.org

Kyohiko Mitsuzawa

JAMSTEC 810 Third Avenue, Suite 632 Seattle, WA 98104 Phone 206/957-0543 Fax 206/957-0543 kyom@jamstecseattle.org

James Moore

Joint Office for Science Support University Corporation for Atmospheric Research PO Box 3000 Boulder, CO 80307-3000 Phone 303/497-8635 Fax 303/497-8158 jmoore@ucar.edu

Sue Moore

National Marine Mammal Laboratory National Oceanic and Atmospheric Administration 7600 Sand Point Way NE Seattle, WA 98115 Phone 206/526-4047 Fax 206/526-6615 sue.moore@noaa.gov

Barbara J. Morehouse

Institute for the Study of Planet Earth University of Arizona 715 North Park Avenue, 2nd Floor Tucson, AZ 85721 Phone 520/622-9018 Fax 520/792-8795 morehoub@u.arizona.edu

James H. Morison

Polar Science Center - Applied Physics Laboratory University of Washington 1013 NE 40th Street Seattle, WA 98105-6698 Phone 206/543-1394 Fax 206/616-3142 morison@apl.washington.edu

Richard E. Moritz

Polar Science Center - Applied Physics Laboratory University of Washington 1013 NE 40th Street Seattle, WA 98105-6698 Phone 206/543-8023 Fax 206/616-3142 dickm@apl.washington.edu

Robin D. Muench

Earth and Space Research 1910 Fairview East, Suite 102 Seattle, WA 98102-3620 Phone 206/726-0522 ext 17 Fax 206/726-0524 rmuench@esr.org

Andreas Muenchow

Graduate College of Marine Studies University of Delaware 112 Robinson Hall Newark, DE 19716 Phone 302/831-0742 Fax 302/831-6838 muenchow@udel.edu

Jerry Mullison

RD Instruments 9855 Businesspark Avenue San Diego, CA 92131 Phone 868/693-1178 ext 3105 Fax 858/695-1459 jmullison@rdinstruments.com

Maribeth Murray

Department of Anthropology University of Alaska Fairbanks PO Box 757720 Fairbanks, AK 99775-7720 Phone 907/474-6751 Fax 907/474-7453 ffmsm@uaf.edu

Charles E. Myers

Office of Polar Programs National Science Foundation 4201 Wilson Boulevard Arlington, VA 22230 Phone 703/292-8029 Fax 703/292-9082 cmyers@nsf.gov

A. Sathy Naidu

Institute of Marine Science University of Alaska Fairbanks PO Box 757220 Fairbanks, AK 99775-7220 Phone 907/474-7032 Fax 907/474-7204 ffsan@uaf.edu

Don Neff

Climate Monitoring and Diagnostics Laboratory National Oceanic and Atmospheric Administration 325 Broadway, R/CMDL Boulder, CO 80305 Phone 303/497-4271 Fax 303/497-6975 Don.Neff@noaa.gov

Juniper Neill

Office of Global Programs National Oceanic and Atmospheric Administration 1100 Wayne Avenue, Suite 1225 Silver Spring, MD 20910 Phone 301/427-2089 ext 176 Fax 301/427-2082 juniper.neill@noaa.gov

Dora Nelson

Teachers Experiencing Antarctica and the Arctic 17 Colonial Place Asheville, NC 28804 Phone 828/274-1244 Fax 828/274-1252 nelson@tea.rice.edu

Robert Newton

Lamont-Doherty Earth Observatory Columbia University PO Box 1000 61 Route 9 W Palisades, NY 10964-8000 Phone 845/365-8686 Fax 845/365-8155 bnewton@rosie.ldgo.columbia.edu

Son V. Nghiem

Polar Remote Sensing Group Jet Propulsion Laboratory California Institute of Technology Mail Stop 300-235 4800 Oak Grove Drive Pasadena, CA 91109 Phone 818/354-2982 Fax 818/393-3077 nghiem@solar.jpl.nasa.gov

Craig Nicolson

Department of Natural Resources Conservation University of Massachusetts 160 Holdsworth Way Amherst, MA 01003-4210 Phone 413/545-3154 Fax 413/545-4358 craign@forwild.umass.edu

Jennifer Nielsen

U.S. Geological Survey 1011 E Tudor Road Anchorage, AK 99503 Phone 907/786-3670 Fax 907/786-3636 jennifer_nielsen@usgs.gov

Matt Nolan

Institute of Northern Engineering University of Alaska Fairbanks 455 Duckering Bldg PO Box 755910 Fairbanks, AK 99775-5910 Phone 907/474-2467 Fax 907/474-7979 matt.nolan@uaf.edu

David W. Norton

Arctic Rim Research 1749 Red Fox Drive Fairbanks, AK 99709 Phone 907/479-5313 Fax 907/474-7204 arcrim@ptialaska.net

Mark Nuttall

Department of Anthropology University of Alberta 13-15 HM Tory Building Edmonton, AB T6G 2H4 Canada Phone 780/492-0129 Fax 780/492-5273 mnuttall@ualberta.ca

Steven F. Oberbauer

Department of Biological Sciences Florida International University University Campus Park Miami, FL 33199 Phone 305/348-2580 Fax 305/348-1986 oberbaue@fiu.edu

Walter C. Oechel

Biology Department - GCRG San Diego State University 5500 Campanile Drive San Diego, CA 92182-4614 Phone 619/594-4818 Fax 619/594-7831 oechel@sunstroke.sdsu.edu

Christoph Oelke

NSIDC/CIRES University of Colorado Campus Box 449 Boulder, CO 80303 Phone 303/735-0213 Fax 303/492-2468 coelke@kryos.colorado.edu

Aynslie Ogden

Northern Climate Exchange c/o Northern Research Institute Yukon College 500 College Drive PO Box 2799 Whitehorse, YT Y1A 5K4 Canada Phone 867/668-8735 Fax 867/668-8734 aogden@yukoncollege.yk.ca

Darrell Ogg

Vision Net Inc. 1211 NW Bypass Great Falls, MT 59404 Phone 406/590-4753 Fax 406/727-6067 dogg@vnet-inc.com

Tom Okey

Fisheries Centre - NW Marine Drive Research Station University of British Columbia 6660 NW Marine Drive, Building 022 Vancouver, BC V6T 1Z4 Canada Phone 604/822-1639 Fax 604/822-8934 t.okey@fisheries.ubc.ca

Christopher L. Osburn

Marine Biogeochemistry Section Code 6114 U.S. Naval Research Laboratory 4555 Overlook Avenue SW Washington, D.C. 20375 Phone 202/767-1700 Fax 202/404-8515 cosburn@ccs.nrl.navy.mil

Svein Østerhus Geophysical Institute

Biprknes Centre for Climate Research University of Bergen Allégaten 70 Bergen, N-5007 Norway Phone +47 555 82607 Fax +47 555 89883 ngfso@uib.no

James E. Overland

Pacific Marine Environmental Laboratory National Oceanic and Atmospheric Administration 7600 Sand Point Way NE Seattle, WA 98115 Phone 206/526-6795 Fax 206/526-6485 James.E.Overland@noaa.gov

Jonathan T. Overpeck

Institute for the Study of Planet Earth University of Arizona 715 North Park Avenue, 2nd Floor Tucson, AZ 85721 Phone 520/622-9065 Fax 520/792-8795 ito@u.arizona.edu

Beverly A. Pelto

Applied Physics Laboratory - Polar Science Center University of Washington Box 355640 Seattle, WA 98105-6698 Phone 206/685-8290 Fax 206/616-3142 pelto@apl.washington.edu

Donald K. Perovich

Cold Regions Research and Engineering Laboratory 72 Lyme Road Hanover, NH 03755-1290 Phone 603/646-4255 Fax 603/646-4644 perovich@crrel.usace.army.mil

Ola Persson

Cooperative Institute for Research in Environmental Sciences University of Colorado PO Box 216 Boulder, CO 80303 Phone 303/497-5078 Fax 303/497-6101 ola.persson@noaa.gov

Aaron Peters

Alaska Native Science Commission 429 L Street Anchorage, AK 99501 Phone 907/258-2672 Fax 907/258-2652 yukonstinky@hotmail.com

Hanne Petersen

Danish Polar Center Strandgade 100 H Copenhagen K, DK-1401 Denmark Phone +45 3288-0100 Fax +45 3288-0101 hkp@dpc.dk

Brian Petrie

Ocean Sciences Division Fisheries and Oceans Canada PO Box 1006 Dartmouth, NS B2Y 4A2 Canada Phone 902/426-3809 Fax 902/426-6927 petrieb@mar.dfo-mpo.gc.ca

Kristy Phlegar

Institute of Arctic Biology - INDS University of Alaska Fairbanks 2166 Yellowleaf Court Fairbanks, AK 99709 Phone 907/474-7568 kristy.phlegar@uaf.edu

Rebecca Pirtle-Levy

Department of Ecology and Evolutionary Biology University of Tennessee 10515 Research Drive, Suite 100 Knoxville, TN 37932 Phone 865/974-6160 Fax 865/974-7896 rpirtlel@utk.edu

Sergey V. Pisarev

P.P. Shirshov Institute of Oceanology Russian Academy of Sciences 36 Nachimovsky Avenue Moscow, 117851 Russia Phone 7-095-1246158 Fax 7-095-1246342 sergey@pisarev.msk.ru

Vladimir V. Pitulko

Institute for the History of Material Culture Russian Academy of Sciences 18 Dvortsovaya nab St. Petersburg, 191186 Russia Phone +7/812-233-6802 Fax +7/812-311-6271 archeo@archeo.ru

Jordan Plotsky

Firelight Films PO Box 379 Moss Landing, CA 95039 Phone 831/402-0813 jordan@firelightfilms.net

B. Zeb Polly

Arctic Research Consortium of the United States 3535 College Road, Suite 101 Fairbanks, AK 99709-3710 Phone 907/474-1600 Fax 907/474-1604 zeb@arcus.org

Joed Polly

Arctic Research Consortium of the United States 3535 College Road, Suite 101 Fairbanks, AK 99709-3710 Phone 617/794-5192 Fax 907/474-1604 joed@arcus.org

Jacqueline Poston

Region 10 - Alaska Operations Office Environmental Protection Agency 222 W 7th Avenue, #19 Anchorage, AK 99513 Phone 907/271-3541 Fax 907/271-3424 poston.jacqueline@epa.gov

Simon J. Prinsenberg

Department of Fisheries and Oceans Bedford Institute of Oceanography PO Box 1006 Dartmouth, NS B2Y 4A2 Canada Phone 902/426-5928 Fax 902/426-6927 prinsenbergs@dfo-mpo.gc.ca

Andrey Proshutinsky

Department of Physical Oceanography Woods Hole Oceanographic Institution Mail Stop 29, 360 Woods Hole Road Woods Hole, MA 02543 Phone 508/289-2796 Fax 508/457-2181 aproshutinsky@whoi.edu

Terry D. Prowse

Department of Geography - NWRI University of Victoria PO Box 3050 Victoria, BC V8W 3P5 Canada Phone 250/472-5169 Fax 250/472-5167 terry.prowse@ec.gc.ca

Matthew Pruis

NorthWest Research Associates 14508 NE 20th Street Bellevue, WA 98007 Phone 425/644-9660 exy 311 Fax 425/644-8422 matt@nwra.com

Jonathan Pundsack

Water Systems Analysis Group Complex Systems Research Center University of New Hampshire 39 College Road Morse Hall Durham, NH 03824-3525 Phone 603/ 862-0552 Fax 603/ 862-0587 jonathan.pundsack@unh.edu

Caleb Pungowiyi

Robert Aqqaluk Newlin Sr. Memorial Trust PO Box 509 Kotzebue, AK 99752 Phone 907/442-1611 Fax 907/442-2289 caleb.pungowiyi@nana-reg.com

Jennifer Purcell

Shannon Point Marine Center Western Washington University 218 Sea Pines Road Bellingham, WA 98229 Phone 360/650-7400 purcel@cc.wwu.edu

Jaakko Putkonen

Department of Earth and Space Sciences University of Washington MS 351310 Seattle, WA 98195 Phone 206/543-0689 Fax 206/543-3836 putkonen@u.washington.edu

Weijia Qin

Chinese Arctic and Antarctic Administration State Oceanic Administration No 1 Fuxingmenwai Avenue Beijing, 100860 China Phone +86-10-6801-1632 Fax +86-10-6801-2776 qinweijia@263.net.cn

Lori Quakenbush

Arctic Marine Mammal Program Alaska Department of Fish and Game 1300 College Road Fairbanks, AK 99701-1599 Phone 907/459-7214 Fax 907/452-6410 lori_quakenbush@fishgame.state.ak.us

Tom Quinn

VECO Polar Resources 7175 West Jefferson Avenue Suite 1200 Lakewood, CO 80235 Phone 303/984-1450 Fax 720/344-6514 tom@polarfield.com

Volker Rachold

Alfred Wegener Institute for Polar and Marine Research, Research Unit Potsdam Telegrafenberg A43 Potsdam, 14473 Germany Phone +49-331-288-2174 Fax +49-331-288-2137 vrachold@awi-potsdam.de

Nirvana Ramos

Alaska Native Science Commission 2411 E 20th Avenue Anchorage, AK Phone 907/272-2475 Fax 907/258-2652 asner1@uaa.alaska.edu

Michael A. Rawlins

Complex Systems Research Center University of New Hampshire Morse Hall Durham, NH 03824-0188 Phone 603/862-4734 Fax 603/862-0188 rawlins@eos.sr.unh.edu

Shelly Rayback

Department of Geography University of British Columbia 1321 Queen Anne Avenue North, #315 Seattle, WA 98109 Phone 206/352-3849 rayback@unixg.ubc.ca

Martha K. Raynolds

Institute of Arctic Biology University of Alaska Fairbanks PO Box 757000 Fairbanks, AK 99775-7000 Phone 907/474-2459 Fax 907/474-6967 fmkr@uaf.edu

Kevin Rennert

Department of Atmospheric Science University of Washington 1325 NE 63rd Street Seattle, WA 98115 Phone 206/543-9144 rennert@atmos.washington.edu

Andrew Revkin

Science Department The New York Times 229 W 43d Street New York, NY 10036 Phone 212/556-7326 anrevk@nytimes.com

Peter Rhines

School of Oceanography University of Washington PO Box 357940 Seattle, WA 98195-7940 Phone 206/543-0593 Fax 206/543-6073 rhines@ocean.washington.edu

Andreas Richter

Department of Ecology and Nature Conservation University of Vienna Althanstrasse 14 Wien, A-1091 Austria Phone +43 1 4277-54252 Fax +43 1 4277-9542 arichter@pflaphy.pph.univie.ac.at

Jacqueline A. Richter-Menge

Cold Regions Research and Engineering Laboratory 72 Lyme Road Hanover, NH 03755-1290 Phone 603/646-4266 Fax 603/646-4644 jrichtermenge@crrel.usace.army.mil

Ignatius G. Rigor

Polar Science Center - Applied Physics Laboratory University of Washington 1013 NE 40th Street Seattle, WA 98105 Phone 206/685-2571 Fax 206/616-3142 igr@apl.washington.edu

Charlotte Rill

Arctic Research Consortium of the United States (ARCUS) 3535 College Road Suite 101 Fairbanks, AK 99709 Phone 907/474-1600 Fax 907/474-1604 charlotte@arcus.org

Annette Rinke

Department of Atmospheric Physics Alfred Wegener Institute for Polar and Marine Research Telegrafenberg A43 Potsdam, D-14473 Germany Phone +49 331-2882130 Fax +49 331-2882178 arinke@awi-potsdam.de

Odd Rogne

International Arctic Science Committee PO Box 5156 Majorstua Oslo, N-0302 Norway Phone +47 2295-9902 Fax +47 2295-9901 iasc@iasc.no

Nikolai N. Romanovskii

Department of Geocryology Moscow State University Vorobyovy Gory Moscow, 119899 Russia Phone +7 095 939-1937 Fax +7 095 932-8889 nromanovsky@glas.apc.org

Vladimir E. Romanovsky

Geophysical Institute University of Alaska Fairbanks PO Box 757320 Fairbanks, AK 99775-7320 Phone 907/474-7459 Fax 907/474-7290 ffver@uaf.edu

D. Andrew Rothrock

Polar Science Center - Applied Physics Laboratory University of Washington 1013 NE 40th Street Seattle, WA 98105-6698 Phone 206/685-2262 Fax 206/616-3142 rothrock@apl.washington.edu

Bert Rudels

Finnish Institute of Marine Research Lyypekinkuja 3A PO PL33 Helsinki, FIN-00931 Finland Phone +358 96139-4428 Fax +358 9323-1025 rudels@fimr.fi

T. Scott Rupp

Department of Forest Sciences - Forest Soils Laboratory University of Alaska Fairbanks PO Box 757200 Fairbanks, AK 99775 Phone 907/474-7535 Fax 907/474-6184 srupp@lter.uaf.edu

Dessislav Sabev

Department of CELAT Ethnology Laval University Pavillon De-Koninck, Room 0450 Quebec, QC G1K 7P4 Canada Phone 418/656-2131 ext 12519 Fax 418/656-5727 abd893@agora.ulaval.ca

Murry L. Salby

Program in Atmospheric and Oceanic Sciences University of Colorado UCB 311 Boulder, CO 80309 Phone 303/492-6487 mls@icarus.colorado.edu

Raymond Sambrotto

Lamont-Doherty Earth Observatory Columbia University 61 Route 9 W Palisades, NY 10964-8000 Phone 845/365-8402 Fax 845/365-8150 sambrott@ldeo.columbia.edu

Diane M. Sanzone

ARCN National Park Service 201 First Avenue Fairbanks, AK 99701 Phone 907/455-0601 Fax 907/455-0601 Diane_Sanzone@nps.gov

Ursula Schauer

Alfred Wegener Institute for Polar and Marine Research PO Box 120161 Columbusstrasse Bremerhaven, D-27515 Germany Phone +49 471-4831-1817 Fax +49 471-4831-1425 uschauer@awi-bremerhaven.de

Joshua Schimel

Department of Ecology, Evolution, and Marine Biology University of California Santa Barbara 507 Mesa Road Santa Barbara, CA 93106 Phone 805/893-7688 Fax 805/893-4724 Schimel@lifesci.lscf.ucsb.edu

Peter Schlosser

Lamont-Doherty Earth Observatory Columbia University PO Box 1000, 61 Route 9W Palisades, NY 10964-8000 Phone 845/365-8707 Fax 845/365-8155 peters@ldeo.columbia.edu

Gavin A. Schmidt

Center for Climate Systems Research Columbia University 2880 Broadway New York, NV 10025 Phone 212/678-5627 Fax 212/678-5552 gschmidt@giss.nasa.gov

Erland M. Schulson

Thayer School of Engineering Dartmouth College 8000 Cummings Hall Hanover, NH 03755 Phone 603/646-2888 Fax 603/646-3856 erland.m.schulson@dartmouth.edu

Axel Schweiger

Polar Science Center - Applied Physics Laboratory University of Washington 1013 NE 40th Street Seattle, WA 98105-6698 Phone 206/543-1312 Fax 206/616-3142 axel@apl.washington.edu

Peter P. Schweitzer

Department of Anthropology University of Alaska Fairbanks PO Box 757720 Fairbanks, AK 99775-7720 Phone 907/474-5015 Fax 907/474-7453 ffpps@uaf.edu

Igor P. Semiletov

International Arctic Research Center University of Alaska Fairbanks PO Box 757335 Fairbanks, AK 99775 Phone 907/474-6286 Fax 907/474-2643 arctic@online.marine.su

Mark C. Serreze

Cooperative Institute for Research in Environmental Sciences - NSIDC University of Colorado Campus Box 449 Boulder, CO 80309-0449 Phone 303/492-2963 Fax 303/492-2468 serreze@kryos.colorado.edu

Buck Sharpton

Geophysical Institute University of Alaska Fairbanks PO Box 757320 903 Koyukuk Drive Fairbanks, AK 99775 Phone 907/474-6663 Fax 907/474-7290 buck.sharpton@gi.alaska.edu

Gaius Shaver

The Ecosystems Center Marine Biological Laboratory 7 Water Street Woods Hole, MA 02543 Phone 508/289-7492 Fax 508/457-1548 gshaver@mbl.edu

Paul B. Shepson

Departments of Chemistry, Earth, and Atmospheric Sciences Purdue University 1393 Brown Building West Lafayette, IN 47907-1393 Phone 765/494-7441 Fax 765/494-0239 pshepson@purdue.edu

Nikolay I. Shiklomanov

Department of Geography University of Delaware 216 Pearson Hall Newark, DE 19716 Phone 302/831-1314 Fax 302/831-2294 shiklom@udel.edu

Jamal Shirley

Nunavut Research Institute Box 1720 Iqaluit, NU X0A-0H0 Canada Phone 867/979-7290 Fax 867/979-4681 jshirley@nac.nu.ca

Yuri Shur

Department of Civil and Environmental Engineering University of Alaska Fairbanks PO Box 755900 Fairbanks, AK 99775 Phone 907/474-7067 Fax 907/474-6087 ffys@uaf.edu

Ronald S. Sletten

Quaternary Research Center University of Washington Box 351360 Seattle, WA 98195-1360 Phone 206/543-0571 Fax 206/543-3836 sletten@u.washington.edu

Kelly Smolinski

Earth and Atmospheric Sciences Georgia Institute of Technology 311 Ferst Drive Atlanta, GA 30332 Phone 404/894-3893 Fax 404/894-5638 kelly.smolinski@eas.gatech.edu

Igor Smolyar

NODC- E/OC5 National Oceanic and Atmospheric Administration 1315 East West Highway, Room 4314 Silver Spring, MD 20910-3282 Phone 301/713-3290 ext 188 Fax 301/713-3303 ismolyar@nodc.noaa.gov

Steven Solomon

Geological Survey of Canada (Atlantic) Natural Resources Canada PO Box 1006 Dartmouth, NS B2Y 4A2 Canada Phone 902/426-8911 Fax 902/426-4104 ssolomon@nrcan.gc.ca

Asgeir Sorteberg

Bjerknes Centre for Climate Reseach University of Bergen Allegaten 70 Bergen, N-5007 Norway Phone +47 5558-2693 Fax +47 5558-9883 asgeir.sorteberg@gfi.uib.no

Phyllis J. Stabeno

National Oceanic and Atmospheric Administration 7600 Sand Point Way NE Seattle, WA 98115 Phone 206/526-6453 Fax 206/526-6815 Phyllis.Stabeno@noaa.gov

Stacey Stasenko

Department of Rural Development University of Alaska Fairbanks PO Box 751064 Fairbanks, 99775 Phone 907/455-3849 fssjs2@uaf.edu

Michael Steele

Polar Science Center - Applied Physics Laboratory University of Washington 1013 NE 40th Street Box 355640 Henderson Hall Seattle, WA 98105-6698 Phone 206/543-6586 Fax 206/616-3142 mas@apl.washington.edu

Heidi Steltzer

Natural Resource Ecology Laboratory Colorado State University Fort Collins, CO 80523-1499 Phone 970/491-5724 steltzer@lamar.colostate.edu

Simon N. Stephenson

Office of Polar Programs National Science Foundation 4201 Wilson Boulevard, Room 755 S Arlington, VA 22230 Phone 703/292-7435 Fax 703/292-9080 sstephen@nsf.gov

Harry L. Stern

Polar Science Center - Applied Physics Laboratory University of Washington 1013 NE 40th Street Seattle, WA 98105-6698 Phone 206/543-7253 Fax 206/616-3142 harry@apl.washington.edu

Vladimir Stolbovoi

Department of Forestry International Institute for Applied Systems Analysis Schlossplatz 1 Laxenburg, A-2361 Austria Phone +43 223 680 7534 Fax +43 223 680 7599 stolbov@iiasa ac at

Matthew Sturm

Cold Regions Research and Engineering Laboratory PO Box 35170 Fort Wainwright, AK 99703-0170 Phone 907/353-5183 Fax 907/353-5142 msturm@crrel.usace.army.mil

Fengge Su

Department of Civil and Environmental Engineering University of Washington PO Box 352700 Seattle, WA 98195-2700 Phone 206/685-1796 fgsu@hydro.washington.edu

Patrick Sullivan

Natural Resource Ecology Laboratory -NESB Colorado State University B218 NESB Fort Collins, CO 80523 Phone 970/491-5630 Fax 970/491-1965 paddy@nrel.colostate.edu

Kayt Sunwood

Arctic Research Consortium of the United States 3535 College Road, Suite 101 Fairbanks, AK 99709 Phone 907/474-1600 Fax 907/474-1604 sunwood@arcus.org

Neil R. Swanberg

Office of Polar Programs National Science Foundation 4201 Wilson Boulevard, Room 755 S Arlington, VA 22230 Phone 703/292-8029 Fax 703/292-9081 nswanber@nsf.gov

Yuri Sychev

Polar Foundation 11A Seleznevskaya Street Moscow, 103030 Russia Phone +7-095-259-9989 Fax +7-095-292-7650 sychev@polarf.ru

Nori Tanaka

International Arctic Research Center University of Alaska Fairbanks PO Box 757340 Fairbanks, 99775-7340 Phone 907/474-2687 noorit@iarc.uaf.edu

Ken Tape

Geophysical Institute University of Alaska Fairbanks Box 80425 Fairbanks, AK 99708 Phone 907/353-5171 Fax 907/353-5142 fnkdt@uaf.edu

Jörn Thiede

Research Center for Marine Geosciences Alfred Wegener Institute for Polar and Marine Research Columbusstrasse Bremerhaven, D-27568 Germany Phone +49/471-4831-1100 Fax +49/471-4831-1102 jthiede@awi-bremerhaven.de

Ryan Thomas

PO Box 70082 Fairbanks, AK 99707 Phone 907/452-6038 ryanjaythomas@hotmail.com

Jeffrey S. Tilley

Regional Weather Information Center University of North Dakota PO Box 9007 Grand Forks, ND 58202-9007 Phone 701/777-4303 Fax 701/777-5032 tilley@rwic.und.edu

Michael Tjernström

Department of Meteorology Stockholm University Arrheniuslaboratory Stockholm, SE-106 91 Sweden Phone +46 / 816-3110 Fax +46/ 815-7185 michaelt@misu.su.se

Daniela Tommasini

North Atlantic Regional Studies Roskilde University via Missiano 28 San Paolo-BZ, I-39050 Italy Phone +39/348-451-1208 Fax +39/47125-7822 dtommasini@iol.it

C. Sean Topkok

Alaska Native Knowledge Network Arctic Research Consortium of the United States 3535 College Road, Suite 101 Fairbanks, AK 99709-3710 Phone 907/474-5897 Fax 907/474-5615 fncst@uaf.edu

Dennis C. Trabant

Water Resources Disc U.S. Geological Survey (USGS) 3400 Shell St Fairbanks, AK 99701-7245 Phone 907/479-5645 ext 239 Fax 907-479-5455 dtrabant@usgs.gov

Bruno Tremblay

Ocean and Climate Group Lamont-Doherty Earth Observatory Columbia University PO Box 1000 61 Route 9 W Palisades, NV 10964-8000 Phone 845/365-8767 Fax 845/365-8767 tremblay@ldeo.columbia.edu

Ahsha N. Tribble

Office of Assistant Secretary of Commerce For Oceans and Atmosphere National Oceanic and Atmospheric Administration 14th & Constitution Avenue NW HCHB Room 5804 Washington, D.C. 20230 Phone 202/482-5920 Fax 202/482-6318 Ahsha.Tribble@noaa.gov

Martin Truffer

Geophysical Institute University of Alaska Fairbanks PO Box 757320 903 Koyukuk Drive Fairbanks, AK 99775 Phone 907/474-5359 Fax 907/474-7290 truffer@gi.alaska.edu

Luis M. Tupas

Office of Polar Programs - ARCSS Program National Science Foundation 4201 Wilson Boulevard, Room 740 S Arlington, VA 22230 Phone 703/292-7425 Fax 703/292-9082 Itupas@nsf.gov

Craig E. Tweedie

Department of Botany and Plant Pathology Arctic Ecology Laboratory Michigan State University 224 North Kedzie Hall East Lansing, MI 48824 Phone 517/355-1285 Fax 517/432-2150 tweedie@msu.edu

Taneil Uttal

Environmental Research Laboratory National Oceanic and Atmospheric Administration 325 South Broadway, R/E/ET6 Boulder, CO 80303 Phone 303/497-6409 Fax 303/497-6181 taneil.uttal@noaa.gov

Michael L. Van Woert

National Ice Center Federal Office Building #4, Room 1609 5200 Auth Road Camp Springs, MD 20746 Phone 301/394-3105 Fax 301/394-3200 mvanwoert@natice.noaa.gov

Stephen J. Vavrus

Center for Climatic Research University of Wisconsin - Madison 1225 West Dayton Street Madison, WI 53706-1695 Phone 608/265-5279 Fax 608/263-4190 sjvavrus@wisc.edu

Johannes Verlinde

Department of Meteorology Pennsylvania State University 502 Walker Building University Park, PA 16802-5013 Phone 814/863-9711 Fax 814/865-3663 verlinde@essc.psu.edu

Marianna V. Voevodskaya

CRDF - Science Liaison Office Moscow Cooperative Programs Office 32a Leninsky Prospekt Moscow, 117334 Russia Phone +7 095/938-5151 Fax +7 095/938-1838 voevodsk@ras.ru

Alexey Voinov

Gund Institute for Ecological Economics University of Vermont 590 Main Street Burlington, VT 05405-0088 Phone 802/656-2985 Fax 802/656-8683 avoinov@zoo.uvm.edu

Hans von Storch

Institute of Coastal Research GKSS Research Centre Max-Planck-Str 1 Geesthacht, D-21502 Germany Phone +49415287-1831 Fax +49415287-2832 storch@gkss.de

Charles Vörösmarty

Water Systems Analysis Group University of New Hampshire 39 College Road - Morse Hall Durham, NH 03824-3525 Phone 603/862-0850 Fax 603/862-0587 charles.vorosmarty@unh.edu

Benjamin P. Wade

Arctic Research Consortium of the United States 3535 College Road, Suite 101 Fairbanks, AK 99709-3710 Phone 907/474-1600 Fax 907/474-1604 ben@arcus.org

Donald (Skip) A. Walker

Institute of Arctic Biology University of Alaska Fairbanks PO Box 757000 Fairbanks, AK 99775-7000 Phone 907/474-2460 Fax 907/474-2459 ffdaw@uaf.edu

John E. Walsh

International Arctic Research Center University of Alaska Fairbanks PO Box 757340 Fairbanks, AK 99775-7340 Phone 907/474-2677 Fax 217/474-2643 walsh@atmos.uiuc.edu

Bernard Walter

NorthWest Research Associates PO Box 3027 Bellevue, WA 98009 Phone 425/644-9660 ext 320 Fax 425/644-8422 walter@nwra.com

Jia Wang

Frontier Research System for Global Change - IARC University of Alaska Fairbanks PO Box 757335 Fairbanks, AK 99775-7335 Phone 907/474-2685 Fax 907/474-2643 jwang@iarc.uaf.edu

Julian X.L. Wang

Air Resources Laboratory National Oceanic and Atmospheric Administration 1315 East West Highway, R/ARL Silver Spring, MD 20910 Phone 301/713-0295 ext 124 Fax 301/713-0119 julian.wang@noaa.gov

Muyin Wang

Pacific Marine Environmental Laboratory National Oceanic and Atmospheric Administration 7600 Sand Point Way NE Seattle, WA 98115 Phone 206/526-4532 Fax 206/526-6485 muyin.wang@noaa.gov

Yueling Wang

Address Not Available

Janet Warburton

Arctic Research Consortium of the United States 3535 College Road, Suite 101 Fairbanks, AK 99709-3710 Phone 907/474-1600 Fax 907/474-1604 janet@arcus.org

Wendy K. Warnick

Arctic Research Consortium of the United States 3535 College Road, Suite 101 Fairbanks, AK 99709-3710 Phone 907/474-1600 Fax 907/474-1604 warnick@arcus.org

Okitsugu Watanabe

National Institute of Polar Research 1 - 9 - 10 Kaga - Itabashi Tokyo, Japan watanabe@nipr.ac.jp

Annette Watson

Department of Geography University of Minnesota 3539 15th Ave S Minneapolis, MN 55407 Phone 612/889-7542 wats0148@umn.edu

Sheila Watt-Cloutier

Silarjualiriniq Inuit Circumpolar Conference 170 Laurier Avenue West, Suite 504 Ottawa, ON K1P 5V5 Canada Phone 867/979-4661 Fax 867/979-4662 icccan@baffin.ca

John Weatherly

Snow and Ice Division Cold Regions Research and Engineering Laboratory 72 Lyme Road Hanover, NH 03755-1290 Phone 603/646-4741 Fax 603/646-4644 weather@crrel.usace.army.mil

Patrick J. Webber

Department of Botany and Plant Pathology Michigan State University 100 North Kedzie Hall East Lansing, MI 48824-1031 Phone 517/355-1284 Fax 517/432-2150 webber@msu.edu

Jeffrey M. Welker

Natural Resource Ecology Lab Colorado State University Fort Collins, CO 80523 Phone 970/491-1796 Fax 970/491-1965 jwelker@nrel.colostate.edu

Robert A. Wharton, Jr.

Office of Polar Programs National Science Foundation 4201 Wilson Boulevard, Room 755 S Arlington, VA 22230 Phone 703/292-8030 Fax 703/292-9081 rwharton@nsf.gov

Daniel M. White

Water and Environmental Research Center University of Alaska Fairbanks Box 5860 Fairbanks, AK 99775 Phone 907/474-6222 Fax 907/474-7979 ffdmw@uaf.edu

Terry E. Whitledge

School of Fisheries and Ocean Sciences University of Alaska Fairbanks PO Box 757220 - 234 Irving II Fairbanks, AK 99775-7220 Phone 907/474-7229 Fax 907/474-7204 terry@ims.uaf.edu

Helen V. Wiggins

Arctic Research Consortium of the United States 3535 College Road, Suite 101 Fairbanks, AK 99709 Phone 907-474-1600 Fax 907-474-1604 helen@arcus.org

William J. Wiseman

Office of Polar Programs National Science Foundation 4201 Wilson Blvd, Suite 755 Arlington, VA 22230 Phone 703/292-4750 Fax 703/292-9082 wwiseman@nsf.gov

Kevin Wood

Arctic Research Office National Oceanic and Atmospheric Administration 1315 East West Highway Silver Spring, MD 20910 Phone 301/713-2518 Fax 301/713-2519 kevin.r.wood@noaa.gov

Rebecca A. Woodgate

Polar Science Center - Applied Physics Laboratory University of Washington Department of Oceanography 1013 NE 40th Street Seattle, WA 98105-6698 Phone 206/221-3268 Fax 206/616-3142 woodgate@apl.washington.edu

Thom DePace Wylie Gruenig™

Arctic Research Consortium of the United States 3535 College Road, Suite 101 Fairbanks, AK 99709-3710 Phone 907/474-1600 Fax 907-474-1604 thom@arcus.org

Yongfu Xu

LAPC Chinese Academy of Sciences PO Box 9804 Beijing, 100029 China Phone +86-10-6237-7281 Fax +86-10-6204-1393 xyf@mail.iap.ac.cn

Yasuhiro Yamanaka

Hokkaido University N10W5 Sapporo, 060-0810 Japan Phone +81-11-706-2363 Fax +81-11-706-4865 galapen@ees.hokudai.ac.jp

Daqing Yang

Water and Environmental Research Center University of Alaska Fairbanks 457 Duckering Building Fairbanks, AK 99775 Phone 907/474-2468 Fax 907/474-7979 ffdy@uaf.edu

Jiayan Yang

Department of Physical Oceanography Woods Hole Oceanographic Institution Mail Stop 21 Woods Hole, MA 02543 Phone 508/289-3297 Fax 508/457-2181 jyang@whoi.edu

Alison D. York

Arctic Research Consortium of the United States 3535 College Road, Suite 101 Fairbanks, AK 99709-3710 Phone 907/474-1600 Fax 907/474-1604 york@arcus.org

Yanling Yu

Polar Science Center - Applied Physics Laboratory University of Washington 1013 NE 40th Street Seattle, WA 98105 Phone 206/543-1254 Fax 206/616-3142 yanling@apl.washington.edu

Bernard D. Zak

Environmental Characterization and Monitoring Systems Department Sandia National Laboratories Mail Stop 0755, PO Box 5800 Albuquerque, NM 87185-0755 Phone 505/845-8631 Fax 505/844-0116 bdzak@sandia.gov

Jinlun Zhang

Polar Science Center - Applied Physics Laboratory University of Washington 1013 NE 40th Street Seattle, WA 98105-6698 Phone 206/543-5569 Fax 206/616-3142 zhang@apl.washington.edu

Tingjun Zhang

National Snow and Ice Data Center Cooperative Institute for Research in Environmental Sciences University of Colorado Campus Box 449 Boulder, CO 80303-0449 Phone 303/492-2236 Fax 303/492-2468 tzhang@nsidc.org

Zhanhai Zhang

State Oceanic Administration Chinese Arctic and Antarctic Administration 1 Fuxingmenwai Ave Beijing, 100860 China Phone +86-10-6804-7754 Fax +86-10-6801-2776 zhangzhanhai@263.net.cn

Jinping Zhao

State Oceanic Administration 6 Xianxialing Road Qingdao, 266061 China Phone +86-532-889-9390 Fax +86-532-889-9390 jpzhao9@yahoo.com

Matthias Zielke

Department of Biology University of Tromsø Dramsveien 201 Tromsø, N-9037 Norway Phone +47/7764-6607 Fax +47/7764-6333 matthias.zielke@ib.uit.no

Han Zou

Institute of Atmospheric Physics (IAP) Chinese Academy of Sciences PO Box 9804 Beijing, 100029 China Phone +86-10-6237-8271 Fax +86-10-6202-5883

Rommel C. Zulueta

Department of Biology - Global Change Research Group San Diego State University 5500 Campanile Drive, PS-240 San Diego, CA 92182 Phone 619/594-4462 Fax 619/594-7831 zulueta@mail.sdsu.edu

Melissa Zweng

Department of Physical Ocean Science and Engineering - College of Marine Studies University of Delaware 210 Robinson Hall Newark, DE 19716 Phone 302/367-4148 mzweng@udel.edu

Appendix C

SEARCH Open Science Meeting Agenda

Sunday, 26 October 2003

6:30 pm - 9:30 pm Icebreaker Reception and Registration (International Promenade)

Day 1 - Monday, 27 October 2003

Theme: Changes and Impacts (Plenary Sessions in Bay Auditorium)

7:30 am - 8:30 am **Registration** (Entry Lobby)

8:00 am **Continental breakfast** (Kiosks)

8:30 am

Welcome and Introductions

James Overland Session Chair; Chair, Open Science Meeting Organizing Committee, National Oceanic and Atmospheric Administration

8:50 am

Findings of the Recent Arctic Climate Impact Assessment *Robert Corell Senior Fellow, Harvard University and American*

Senior Fellow, Harvard University and American Meteorological Society

9:20 am

Regional View: Perceptions and Concerns About Change Caleb Pungowiyi

President, Robert Aqqaluk Newlin, Sr. Memorial Trust

9:50 am

Inuit and Climate Change: Influencing the Global Agenda Sheila Watt-Cloutier

Chair, Inuit Circumpolar Conference

10:20 am

Break

10:50 am

Introduction to Parallel Science Sessions *Craig Nicolson*

University of Massachusetts

11:10 am

Plenary Discussion

11:30 am

(Harbor Dining Room)

1:00 pm

Parallel Science Sessions: Changes and Impacts SEARCH has been motivated by observations, in recent years, of a complex of seemingly interrelated, decadal scale, pan-arctic changes. These have been seen on land, in the sea, and in the atmosphere, and appear connected to changes at lower latitudes. Each parallel session will begin with a set of contributed papers and then will open for discussion aimed toward updating our understanding of previously observed changes, exploring new changes, and evaluating their consequences.

I. Changes on Land

(Bay Auditorium) *See detailed agenda on page 303.* Topics such as, but not limited to, snow cover; permafrost; glaciers; hydrology; species composition, distribution, and abundance; subsistence harvesting; carbon (CO₂ and methane)

Co-chairs: Matthew Sturm, Cold Regions Research and Engineering Laboratory Bruce Forbes, University of Lapland

II. Changes in the Sea

(Sound Room) *See detailed agenda on page 308.* Topics such as, but not limited to, salinity, temperature, currents, nutrients, sea ice, marine ecosystems (including people, marine mammals, and fisheries)

Co-chairs: George Hunt, University of California Irvine Motoyoshi Ikeda, Hokkaido University

III. Changes in the Atmosphere

(Cove Room) See detailed agenda on page 313. Topics such as, but not limited to, atmospheric pressure and circulation, temperature, cloudiness, precipitation, and evaporation Co-chairs: Hans von Storch, GKSS Research Centre Richard Moritz, University of Washington

IV. Coastal Processes

(Marina Room) *See detailed agenda on page 316.* Topics such as, but not limited to, fate and transport of materials, erosion, effects on human communities *Co-chairs: Volker Rachold, Alfred Wegener Institute Steven Solomon, Natural Resources Canada*

4:30 pm

Poster Session/Reception with cash bar (International Promenade)

6:30 pm

Buffet Dinner and Sea Level Rise Beach Party (Odyssey Maritime Discovery Center)

Day 2 - Tuesday, 28 October 2003

Theme: Feedbacks (Plenary Sessions in Bay Auditorium)

8:00 am

Continental Breakfast

(Kiosks)

8:30 am

SEARCH Vision and Core Hypotheses

James Morison Session Chair; Chair, SEARCH Science Steering Committee, University of Washington

9:00 am

The Nature, Measurement, and Modeling of Feedbacks *Judith Curry Georgia Institute of Technology*

9:30 am

Arctic (

Arctic Climate Simulations by Coupled Models Annette Rinke Alfred Wegener Institute for Polar and Marine Research

9:50 am

Terrestrial Feedbacks: Vegetation, Carbon, and Heat

F. Stuart Chapin University of Alaska Fairbanks

10:10 am

Break

10:40 am

The Freshwater Cycle and its Role in the Pan-Arctic System *Charles Vörösmarty University of New Hampshire*

11:00 am

Sea Ice: Two Perspectives Was Sea Ice Quite Thin in the 1990s? Yes D. Andrew Rothrock University of Washington

Inter-Annual Variability in Arctic Sea Ice Thickness from Space Seymour Laxon University College London

11:40 am

Human-Environment Relations: Responding to the Challenges and Opportunities of Arctic Environmental Change Mark Nuttall University of Alberta

12:00 pm Lunch (Harbor Dining Room)

1:30 pm

Parallel Science Sessions: Feedbacks An important working hypothesis of SEARCH is that the complex of pan-arctic changes is driven by a change in the atmospheric circulation of the Northern Hemisphere. To put this in perspective, it is also hypothesized that feedbacks within the arctic system are important in the complex of change, and that some of these feedbacks, along with other linkages to lower latitudes, are important to changes on a global scale. Each parallel session will begin with a set of contributed papers and then will open for discussion of feedbacks and linkages such as, but not limited to, ice-albedo feedback, vegetation-carbon feedback, effect of the freshwater cycle on global thermohaline circulation, and the nonlinear combined effects of environmental change and human activity on the ecosystem.

I. Social Feedbacks

(Marina Room) See detailed agenda on page 319. Co-chairs: Stewart Cohen, University of British Columbia and Environment Canada Matthew Berman, University of Alaska Anchorage

II. Biological Feedbacks

(Sound Room) See detailed agenda on page 323. Co-chairs: Sue Moore, National Oceanic and Atmospheric Administration Joshua Schimel, University of California Santa Barbara

III. Physical Feedbacks

(Bay Auditorium) See detailed agenda on page 326. Co-chairs: Michael Steele, University of Washington Stephen Vavrus, University of Wisconsin

IV. Drivers and Causes

This session relates to Day 3 plenary (Cove Room) See detailed agenda on page 329. Co-chairs: James Overland, National Oceanic and Atmospheric Administration Mark Serreze, University of Colorado

4:30 pm

Break

5:00 pm

Panel Discussion: Connections and Key Scientific Issues

(Bay Auditorium) *Moderator:* Ron Clarke, Marine Conservation Alliance *Panelists:* Mark Dyurgerov, University of Colorado Jennifer Francis, Rutgers University Jack Kruse, University of Massachusetts Glen MacDonald, University of California Los Angeles Peter Schlosser, Columbia University Gaius Shaver, Marine Biological Laboratory

6:30 pm

Poster Session/Reception *with hors d'oeuvres and cash bar* (International Promenade)

8:00 pm

Bering Ecosystem Study (BEST) Open Meeting (Sound Room) *George Hunt, Chair*

Day 3 - Wednesday, 29 October 2003

Morning Theme: Drivers/Causes (Plenary Sessions in Bay Auditorium)

8:00 am

Continental breakfast (Kiosks)

8:30 am

Drivers and Causes of Arctic Environmental Change *Mark Serreze Session Chair, University of Colorado*

8:50 am

Natural and Anthropogenic Drivers of Arctic Climate Change Gavin Schmidt NASA Goddard Institute for Space Studies

9:20 am

Interannual Variations of Polar Climate: Relationship to Annual Modes *Murry Salby University of Colorado*

9:50 am

Break

10:20 am

Spatial and Temporal Modes of Arctic Climate Variability Over the Past 600 Years *Konrad Hughen Woods Hole Oceanographic Institution*

10:50 am

The Early 20th Century Warming in the Arctic: A Possible Mechanism Lennart Bengtsson Max Planck Institute for Meteorology

11:20 am

Arctic System Synthesis: Is the Arctic Headed Toward a New State? Jonathan Overpeck University of Arizona

11:50 am

Student Presentation

12:15 pm

Lunch (Harbor Dining Room)

Afternoon Theme: Understanding and Predicting Change (Bay Auditorium)

1:45 pm

How Does SEARCH Fit into the Larger Scheme of U.S. Climate Change Science? James Mahoney

Director, U.S. Climate Change Science Program National Oceanic and Atmospheric Administration

2:15 pm

How Do the Arctic and Sub-arctic Processes Interconnect? What Have We Learned? Robert Dickson

The Centre for Environment, Fisheries, and Aquaculture Science

3:05 pm

Break

3:30 pm

Panel Discussion: Understanding and Predicting Change in the Arctic System Moderator: Andrew Revkin, New York Times Panelists: Lawson Brigham, U.S. Arctic Research Commission F. Stuart Chapin, University of Alaska Fairbanks Robert Dickson, The Centre for Environment, Fisheries and Aquaculture Science Jonathon Overpeck, Institute for the Study of Planet Earth, University of Arizona Elaine Abraham, Alaska Native Science Commission

5:10 pm

SEARCH Implementation: What is Being Done and Where Are the Gaps? *James Morison Chair, SEARCH Science Steering Committee University of Washington*

5:30 pm Adjournment

Day 4 - Thursday, 30 October 2003

9:00 am - 12:00 pm:

SEARCH International Implementation Forum (International Promenade) An open forum to provide the international arctic research community an opportunity to exchange ideas on participation in SEARCH implementation.

Monday, 27 October 2003

Parallel Science Session— Changes on Land

(Bay Auditorium)

Topics such as, but not limited to, snow cover; permafrost; glaciers; hydrology; species composition, distribution, and abundance; subsistence harvesting; and carbon (CO₂ and methane).

Co-chairs: Matthew Sturm, Cold Regions Research and Engineering Laboratory Bruce Forbes, University of Lapland

1:00 pm

Terrestrial Changes in Polar Regions, Evidence, Attribution, and Implications *Larry D. Hinzman*

1:15 pm

GTN-P Monitoring Network: Detection of a 3 K Permafrost Warming In Northern Alaska During the 1990s

Gary D. Clow, Frank E. Urban

1:30 pm Effects of Climate Change on Tundra Ecosystems Greg Henry

1:45 pm

The Contribution of Alaska's Glaciers to Global Sea Level Rise

Keith Echelmeyer, William Harrison, Craig Lingle, Martin Truffer (Presenting Author), Anthony Arendt, Virginia Valentine, Sandy Zirnheld

2:00 pm Hydrological Changes in NW Canada Philip Marsh

2:15 pm Arctic Change: Humans as Passengers and Drivers Bruce Forbes

2:30 pm Break

2:45 pm

Historical Changes in Seasonal Freeze and Thaw Depths in Russia

Oliver W. Frauenfeld, Tingjun Zhang, Roger G. Barry, David Gilichinsky

2:50 pm

Degradation of Ice Wedges in Northern Alaska in Response to Recent Warmer Temperatures

Torre Jorgenson, Erik Pullman, Yuri Shur (Presenting Author)

2:55 pm

Modeling Evidence for Recent Warming of the Arctic Soil Thermal Regime as Derived with a Finite-Difference Heat-Conduction Model

Christoph Oelke, Tingjun Zhang, Mark C. Serreze

3:00 pm

Measured Climate-Induced Volume Changes of Three Glaciers, and Current Glacier-Climate Response Prediction

Dennis C. Trabant, Rod S. March, Leif H. Cox, Will D. Harrison, Edward G. Josberger

3:05 pm

Pan-Arctic Observations of Inter-annual Snowmelt Change and Application to Flood Forecast

Son V. Nghiem, Gregory Neumann, Matthew Sturm, Donald K. Perovich

3:10 pm

Potential Factors Contributing to Long-Term Increases in Discharge from Large Eurasian Drainage Basins: A Preliminary Analysis

Charles J. Vörösmarty, Richard Lammers, Mark Fahnestock, Steve Frolking, Michael Rawlins, Alexander I. Shiklomanov, Mark Serreze, Richard Armstrong, Christoph Oelke, Tingjun Zhang, Bruce J. Peterson, Robert M. Holmes, James W. McClelland

3:15 pm

Streamflow Changes over the Large Siberian Watersheds: Natural Variation vs. Human Impact *Daging Yang, Douglas L. Kane, Baisheng Ye*

3:20 pm

Permafrost Thawing and Hydrologic Response Over the Russian Arctic Drainage Basin

Tingjun Zhang, Roger G. Barry, Mark Serreze, Daqing Yang, Andrew J. Etringer, David Gilichinsky, Oliver Frauenfeld, Hengchun Ye, Christoph Oelke, Feng Ling, Sveta Chudinova

3:25 pm

Changes in the Environment and Ecology at Toolik Lake, Alaska *John E. Hobbie*

3:30 pm

Eighteen Years of Vegetation Monitoring in the Arctic National Wildlife Refuge, Alaska *Janet C. Jorgenson*

3:35 pm

Detecting Arctic Climate Change Using Köppen Climate Classification Muyin Wang, James E. Overland

3:40 pm **The Response of the Alaskan Boreal Forest to a Warming Climate** *Valerie A. Barber, Glenn P. Juday, Martin Wilmking*

3:45 pm Atmosphere-Ocean Teleconnections and Alaskan Forest Fires

Paul A. Duffy, John E. Walsh, Daniel H. Mann, Scott Rupp 3:50 pm

Global Boreal Forest Responses to Climate Warming *Glenn P. Juday, Valerie A. Barber, Eugene A. Vaganov, Edward Berg*

3:55 pm Discussion

4:30 pm

Adjourn to Poster Session

Monday, 27 October 2003

Posters—Changes on Land

Simulated Water and Energy Fluxes of the Pan-Arctic Land Region

Jennifer C. Adam, Fengge Su, Dennis P. Lettenmaier

Late-Holocene Lake-Level Variation in West Greenland Frank A. Aebly, Sherilyn C. Fritz

Rapid Wastage of Alaska Glaciers: The Search for Climatic Causes

Anthony Arendt, Keith Echelmeyer, William Harrison, Craig Lingle, Virginia Valentine, Sandra Zirnheld

The Response of the Alaskan Boreal Forest to a Warming Climate

Valerie A. Barber, Glenn P. Juday, Martin Wilmking

Changes in River Runoff over the East-Siberian Sea Basin

Sveta Berezovskaya

The Development of Long-term and Spatially Representative Permafrost Databases *Jerry Brown, Vladimir Romanovsky, Frederick Nelson, Kenneth Hinkel, Gary Clow, Roger Barry, Sharon Smith*

The Chemical Composition of Snow Across Northwestern Alaska and the Potential Ramifications of a Warming Arctic Thomas A. Douglas, Matthew Sturm

Atmosphere-Ocean Teleconnections and Alaskan Forest Fires Paul A. Duffy, John E. Walsh, Daniel H. Mann, Scott Rupp

International Polar Year 2007–2008 *Chris Elfring, Sheldon Drobot*

Observation of Snowmelt Progression in Northern Alaska with Spaceborne Active Microwave *Richard R. Forster, Lynne Baumgras*

Historical Changes in Seasonal Freeze and Thaw Depths in Russia Oliver W. Frauenfeld, Tingjun Zhang, Roger G. Barry, David Gilichinsky

Direct Observation of Winter Sublimation and Its Effects on the Arctic Climate

Yoshinobu Harazono, Walter C. Oechel, Akira Miyata

Lightweight Shallow Ice Coring and Borehole Logging Can Provide Decadal- to Millenial-Scale Indicators of Climate Change Around the Arctic Basin

Robert L. Hawley, Edwin D. Waddington, Joseph R. McConnell, Dale P. Winebrenner

In Search of the Younger Dryas at Elikchan Lake, Northeast Siberia

Heather D. Heuser, Patricia M. Anderson, Linda B. Brubaker, Ron S. Sletten, Thomas A. Brown

Consideration of Permafrost Thaw as a Significant Contributor to Increasing Eurasian Arctic River Discharge

Robert M. Holmes, James W. McClelland, Bruce J. Peterson

Carbon Storage and the Role of Cryoturbation in the High Arctic: Thule, Greenland *Jennifer L. Horwath, Ronald S. Sletten*

Global Boreal Forest Responses to Climate Warming *Glenn P. Juday, Valerie A. Barber, Eugene A. Vaganov, Edward Berg*

Extreme Runoff Events in Arctic Alaska

Douglas L. Kane, Larry D. Hinzman, James P. McNamara, Daqing Yang

Arctic Ungulates in a Changing Climate David R. Klein

R-ArcticNet v3.0 - A New and Improved River Discharge Database to Meet the Needs of High-Latitude Geoscientific Research

Richard B. Lammers, Alexander Shiklomanov, Charles Vörösmarty

The Spatio-Temporal Pattern of Peatland Development in the Western Siberian Lowlands and the Potential Impact of Northern Peatlands on the Global Carbon Cycle

Glen M. MacDonald, Lawerence Smith, Konstantine Kremenetski, Yongwei Sheng, David Beilman, Karen Frey, Andrei Velichko

High-Resolution Imagery and Terrain Model for Collaborative Research of Environmental Change at Barrow, Alaska

William F. Manley, Leanne R. Lestak, Craig E. Tweedie, James A. Maslanik

Trends and Variability in Pan-Arctic Springtime Thaw Monitored with Spaceborne Microwave Remote Sensing

Kyle C. McDonald, John S. Kimball, Eni Njoku, Steven W. Running

Warm Times/Cold Times in Iceland: Are the Last 500 Years Representative of Holocene Climate Variability?

Gifford H. Miller, Aslaug Geirsdottir, Jessica Black

Pan-Arctic Observations of Inter-annual Snowmelt Change and Application to Flood Forecast

Son V. Nghiem, Gregory Neumann, Matthew Sturm, Donald K. Perovich

The SEARCH for New DEMs in the Arctic *Matt Nolan*

Modeling Evidence for Recent Warming of the Arctic Soil Thermal Regime as Derived with a Finite-Difference Heat-Conduction Model Christoph Oelke, Tingjun Zhang, Mark C. Serreze

Rain-On-Snow Events Impact Soil Temperatures and Affect Ungulate Survival Jaakko Putkonen

Linking Cassiope tetragona Growth and Reproduction to High-Arctic Cimate and the Arctic Oscillation Shelly A. Rayback, Greg H. Henry

Spatial Variability of the Active-Layer Thickness: Observations, Analysis, and Modeling *Nikolay I. Shiklomanov, Frederick E. Nelson*

Toward Assessment of the Role of Physical/Chemical Processes in Soil Carbon Cycling in the High Arctic: Thule, Greenland

Ronald S. Sletten, Birgit Hagedorn, Jennifer L. Horwath, Bernard Hallet

In Situ Warming Chambers Stimulate Early-Season Production of Eriophorum Vaginatum Leaves and Roots Patrick Sullinger, Joffrey Walker

Patrick Sullivan, Jeffrey Welker

Photography-Based Measurements of the Expansion of Shrubs in Northern Alaska *Kenneth D. Tape, Charles Racine, Matthew Sturm*

Measured Climate-Induced Volume Changes of Three Glaciers and Current Glacier-Climate Response Prediction Dennis C. Trabant, Rod S. March, Leif H. Cox, Will D.

Harrison, Edward G. Josberger

Biocomplexity of Frost Boil Ecosystems: Models for Analyzing Self-Organization Across the Arctic Bioclimate Gradient *Donald (Skip) Walker*

The Circumpolar Arctic Vegetation Map: A Tool for Analysis of Change in the Arctic *Donald (Skip) Walker, Martha Raynolds, Hilmar Maier*

Detecting Arctic Climate Change Using Köppen Climate Classification *Muyin Wang, James E. Overland*

Coupling of Carbon and Water in High-Arctic Ecosystems

Jeffrey M. Welker, Ronald Sletten, Bernard Hallet, Josh Schimel, Birgit Hagadorn, Heidi Steltzer, Paddy Sullivan, Jennifer Horwath

Streamflow Changes over the Large Siberian Watersheds: Natural Variation vs. Human Impact *Daqing Yang, Douglas L. Kane, Baisheng Ye*

Groundwater Discharge and Periglacial Processes in the Foothills of the Brooks Range, North Slope, Alaska

Kenji Yoshikawa, Larry Hinzman, Douglas Kane

Monday, 27 October 2003

Parallel Science Session— Changes in the Sea

(Sound Room)

Topics such as, but not limited to, salinity, temperature, currents, nutrients, sea ice, marine ecosystems (including people, marine mammals, and fisheries).

Co-chairs: George Hunt, University of California Irvine Motoyoshi Ikeda, Hokkaido University

1:00 pm Biological Implications of Arctic Change Jacqueline M. Grebmeier

1:15 pm

Toward the Next Generation of 3-D Marine Ecosystem Models

Yasuhiro Yamanaka, Taketo Hashioka, Maki N. Aita, Michio J. Kishi

1:30 pm Polar Marine Mammal Habitat Use May Reflect Climate Change John L. Bengtson

1:45 pm The Impact of Climate Patterns on the Bering Sea Ecosystem

Phyllis J. Stabeno, Nicholas A. Bond, George L. Hunt, Carol Ladd, C. W. Mordy

2:00 pm

Distribution, Growth, and Reproduction of Zooplankton in the Northern Barents Sea in Spring: Consequences for Global Change Scenarios Hans-Jürgen Hirche, Ksenia Kosobokova

2:15 Break

2:30 pm Climate Impact on the Barents Sea Ecosystem Harald Loeng, Geir Ottersen

2:45 pm Spatial and Temporal Variability of Oceanic Heat Flux in the Arctic Richard A. Krishfield

3:00 pm Variability in the Arctic Ocean: 1948–1993 Knut Aagaard, James H. Swift, Leonid Timokhov, Yvgeny G. Nikiforov

3:15 pm Sea Level Change in the Russian Sector of the Arctic Ocean

Andrey Proshutinsky

3:30 pm Variability of Ice and Ocean Fluxes in the Arctic/Sub-Arctic Domain Michael J. Karcher, Rüdiger Gerdes, Frank Kauker, Cornelia

Koeberle, Ursula Schauer

3:45 pm Abrupt Change in Deep Water Formation in the Greenland Sea: Results from Hydrographic and Tracer Time Series Peter Schlosser, Johannes Karstensen, Douglas Wallace, John Bullister, Johan Blindheim

4:00 pm **Discussion**

4:30 pm Adjourn to Poster Session

Monday, 27 October 2003

Posters—Changes in the Sea

Transport and Exchange Across the Fram Strait in 1997–2003: Preliminary Results from the Mooring Arrays

Agnieszka Beszczynska-Moeller, Eberhard Fahrbach, Gerd Rohardt, Ursula Schauer

Using Airborne Remote Sensing, Coupled with Satellite and Shipboard Data, to Map Changes in Coupled Physical and Biological Processes in the Ocean

Evelyn D. Brown, Martin A. Montes Hugo, James M. Churnside, Richard L. Collins

Airborne Thermal Remote Sensing Surveys of Pacific Walrus (*Odobenus rosmarus divergens*) in the Bering Sea

Douglas M. Burn, Marc A. Webber

North Atlantic Oscillation-Driven Changes to Wave Climate in the Northeast Atlantic, and Their Implications for Ferry Services to the Western Isles of Scotland John Coll, David K. Woolf, Stuart W. Gibb, Peter G.

Challenor, Michael Tsimplis

Changes in Sea Ice Microbial Community Composition During an Arctic Winter Eric Collins, Jody Deming

Progress Towards Understanding Shelf-basin Interactions: Seasonal Variability in the Oxygen Isotope Composition of Arctic Waters in Conjunction with Other Tracers

Lee W. Cooper, Ron Benner, Louis A. Codispoti, Vincent Kelly, James McClelland, Bruce J. Peterson, Robert Holmes, Jacqueline M. Grebmeier

Change in Freshwater Inflow from Glaciers and Rivers to the Arctic Ocean *Mark B. Dyurgerov, Yelena L. Pichugina*

Hydrochemical Findings from the North Pole Environmental Observatory Program *Kelly K. Falkner*

Highlights of the HLY031 Expedition Hydrographic Program

Kelly K. Falkner, Humfrey Melling, Robie Macdonald, Andreas Muenchow

Recent Arctic Ice Extent Minima Observed with the Sea Ice Index

Florence Fetterer, Ken Knowles, Julienne Stroeve, Mark Serreze, Jim Maslanik, Ted Scambos, Christoph Oelke

An Energy-Conserving Moored Oceanographic Profiler for Marginal Ice Zone Regions, ICYCLER

George Fowler, Simon J. Prinsenberg

Seasonal, Inter-annual and Decadal Variability of the Arctic's Perennial Sea Ice Jean-Claude Gascard

Achievements and a Potential Role of Underwater Acoustics in Studying Large-Scale Changes in the Arctic Ocean

Alexander N. Gavrilov, Peter N. Mikhalevsky, Valerii V. Goncharov, Yuri A. Chepurin

From the Shoreline Across the Arctic Shelves: Biological Properties of Sea Ice Ecosystems *Rolf R. Gradinger, Bodil A. Bluhm*

Overview of the Western Arctic Shelf-Basin Interactions (SBI) Project *Jackie M. Grebmeier*

Reconstructing Marine Resource Usage and Trophic Dynamics at Mink Island Site (XMK-030)

Amy C. Hirons, Maribeth S. Murray, Jeanne M. Schaaf

Sea Ice Thickness Measurements by a Low-Frequency Wideband Penetrating Radar

Benjamin Holt, Prasad Gogineni, Vijay Ramasami, Pannir Kanagaratnam, Andy Mahoney, Kyle McDonald

A New Look at Arctic Polynyas with Multi- Sensor Satellite Data

Benjamin Holt, Seelye Martin, Ron Kwok, Robert Drucker

Bering Ecosystem Study Program (BEST) *George L. Hunt, Phyllis Stabeno, Jeffery Napp, Raymond Sambrotto*

Sub-Diurnal Mesoscale Sea Ice Deformation in the Spring Beaufort Sea Seasonal Ice Zone and Its Influence on the Sea Ice Mass Balance Jennifer K. Hutchings, Joe Lovick, William D. Hibler

Spatial Variations in Sea Ice Habitats, Marine Mammals, and Food Resources *Chadwick V. Jay*

Distribution of the Convective Lower Halocline Water in the Eastern Arctic Ocean *Takashi Kikuchi, Koji Shimada, Kiyoshi Hatakeyama, James H. Morison*

Annual Cycles of Multiyear Sea Ice Coverage of the Arctic Ocean: 1999–2003 Ron Kwok

Sub-daily Sea Ice Motion and Deformation from RADARSAT Observations Ron Kwok

Narwhal Pack-ice Habitat: Increasing Threats? *Kristin L. Laidre, Mads Peter Heide-Joergensen*

Vertical Export of Particulate Organic Carbon and Calibration of Sediment Traps Using 234Th in the Barents Sea

Catherine Lalande, Jackie M. Grebmeier, Paul Wassmann, S. B. Moran, Lee W. Cooper

Arctic Sea Ice Variations and Relations to Atmospheric Forcing

Jouko Launiainen, Pekka Alenius, Milla Johansson, Nick Rayner, Petteri Uotila

Modelling Ice Algae Growth and Decay in Seasonally Ice-covered Regions of the Arctic Ocean Diane Lavoie, Ken Denman

Variability of Sea Ice Thickness and Thickness Changes in the Arctic Ron Lindsay, Jinlun Zhang

Palynological Evidence for Holocene Climate Variability in the Laptev and Kara Seas (Eurasian Arctic)

Jens Matthiessen, Martina Kunz-Pirrung, Matthias Kraus

Observations from the Canada Basin: 1997–2003 *Fiona A. McLaughlin, Eddy C. Carmack, Koji Shimada, Motoyo Itoh, Shigeto Nishino*

Changes in Arctic Productivity: Is it Ice? *Peter McRoy, Rolf Gradinger, Alan Springer, Bodil Bluhm, Sara Iverson, Suzanne Budge*

Late Holocene Environmental Change in SW Greenland and the Fate of the Norse Naja Mikkelsen, Antoon Kuijpers

Submarine Melting at Temperate Tidewater Glacier Termini: How Significant Is It? Roman J. Motyka, Martin Truffer

Basin-Scale Arctic Ocean Transient Tracer Data Sets *Robert Newton, Peter Schlosser, Bill Smethie, Brenda Ekwurzel, Samar Khatiwala*

Arctic Changes Observed with Scatterometer Products Son V. Nghiem, Donald K. Perovich, David G. Barber

Sunlight Removal of CDOM from the Mackenzie River: Implications for Ocean Color in the Beaufort Sea

Christopher Osburn, Warwick F. Vincent

Changes in the Overflow Through the Faroe Bank Channel

Svein Østerhus

Sea Ice Velocity in the Fram Strait Monitored by Moored Instruments

Svein Østerhus, Karolina Widell, Tor Gammelsrød

Sea Ice Mass Balance Measurements: Insights and Inferences

Don Perovich, Jacqueline Richter-Menge, Ignatius Rigor, James Overland, Bruce Elder, Thomas Grenfell, Hajo Eicken

Quantitative Importance of Macrofauna: A Test of Sieve Mesh Size Biases on Sampling in a High Benthic Biomass Area

Rebecca Pirtle-Levy, Jackie M. Grebmeier, Lee W. Cooper

Inter-annual Variability of the Distribution of the Types of Halocline Within the Central Arctic Basin *Sergey V. Pisarev, David S. Darbinian*

Observing Ocean Fluxes Through Lancaster Sound of the Canadian Arctic Archipelago *Simon J. Prinsenberg*

Ice Seals as an Indicator of Change in the Arctic Marine Environment *Lori T. Quakenbush, Gay Sheffield*

Arctic Warming Through the Fram Strait in the Late 1990s Ursula Schauer, Michael Karcher, Svein Osterhus

Recent Sedimentation Processes and Transport Pathways of Terrigenous Material in the Kara Sea and the Adjacent Arctic Ocean

Frank Schoster, Masha V. Bourtman, Klaus Dittmers, Mikhail A. Levitan, Tatjana Steinke, Ruediger Stein

Multi-Disciplinary Investigations at an Arctic Deep-Sea Long-Term Station

Thomas Soltwedel, Karen von Juterzenka, Michael Klages, Jens Matthiessen, Eva-Maria Noethig, Eberhard Sauter, Ingo Schewe

The Circulation of Summer Pacific Water in the Arctic Ocean

Michael Steele, James Morison, Wendy Ermold, Ignatius Rigor, Mark Ortmeyer, Koji Shimada

Short-term Variability of River Discharge in the Kara Sea (Arctic Ocean) and Environmental Significance

Ruediger Stein, Klaus Dittmers, Frank Niessen, Jens Matthiessen

Effects of Variability in Hydrographic Structures on Biological Activity in Bering Strait Over Four Years, 2000–2003

Terry E. Whitledge, Sang H. Lee

Arctic Oscillation and Inter-annual Variations of Heat Flux Associated with Oceanic Upwelling Jiayan Yang

Hydrographic Changes in Baffin Bay, 1916–1999 *Melissa Zweng*

Monday, 27 October 2003

Parallel Science Session—Changes in the Atmosphere

(Cove Room)

Topics such as, but not limited to, atmospheric pressure and circulation; temperature; cloudiness; precipitation and evaporation.

Co-chairs: Hans von Storch, GKSS Research Centre Richard Moritz, University of Washington

1:00 pm **Pan-Arctic Change Over the Instrumental Record** *James E. Overland, Muyin Wang, Michael C. Spillane*

1:20 pm New Satellite Observations of Recent Change in the

Arctic Climate Jennifer Francis

1:40 pm

Variability of Arctic Cloudiness from Satellite and Surface Data Sets

Axel J. Schweiger, Jeff Key, Xuanji Wang, Jinlun Zhang, Ron Lindsay

2:00 pm

Pan-Arctic Contaminant Landscapes: Status and Change

Jesse Ford, Derek Muir, Hans Borg, Maria Dam, Frank Riget, Natalia Ukraintseva

2:20 pm **Open Discussion**

2:40 pm **Break**

3:00 pm Governing Large-Scale Control in Arctic Modelling Hans von Storch

3:20 pm

Variability and Trends in the Arctic Climate as Simulated with the Bergen Climate Model Tore Furevik, Asgeir Sorteberg, Mats Bentsen, Helge Drange, Nils Gunnar Kvamstø

3:40 pm

Polar Optimized WRF for Arctic System Reanalysis of Arctic Meteorology over Recent Decades *David H. Bromwich, Keith M. Hines*

4:00 pm **Open Discussion**

4:30 pm Adjourn to Poster Session

Monday, 27 October 2003

Posters—Changes in the Atmosphere

Modeling Atmospheric Transport of Trace Pollutants to the Arctic: Source-to-Receptor Air Transfer Coefficient Maps: A Tool to Show How Changes in Weather, Climate and Emissions Can Change Contaminant Source Pathways and Deposition Patterns

Paul W. Bartlett, Kimberly Couchot

Core Atmospheric Measurements at the Summit, Greenland Environmental Observatory: GEOSummit John F. Burkhart, Roger C. Bales, Joseph R. McConnell

The National Oceanic and Atmospheric Administration (NOAA) SEARCH Initiative *John Calder, Jackie Richter-Menge, Taneil Uttal, Jim Overland*

FIRE.ACE Cloud Microphysical Observations and Their Parameterization: Emphases on Cloud Cover and Integration of Observations Ismail Gultepe, George A. Isaac

The Urban Heat Island in Winter at Barrow, Alaska *Kenneth M. Hinkel, Frederick E. Nelson, Anna E. Klene, Julianne H. Bell*

Arctic Modes of Temperature Variability During the Past 500 Years: Relating Summer to Winter. Peter J. Huybers, Konrad A. Hughen, PARCS High-Resolution Working Group

Structure of Surface Level Pressure (SLP) Variability Over the Arctic for 1948–2001 and Future Climate Change Oleg Y. Korneev

A Novel Analytical Approach Greatly Expands Ice Core Records of Climate Change and Industrial Pollution

Joseph R. McConnell, P. Ross Edwards, J. Ryan Banta, Diana Solter-Goss

The Ocean-Atmosphere-Sea Ice-Snowpack (OASIS) Project

Paul B. Shepson, Paty Matrai, Leonard A. Barrie, Jan W. Bottenheim

The Sensitivity of Arctic Climate Projections to the Initial State and Fate of the Theromhaline Circulation Asgeir Sorteberg, Tore Furevik, Nils Gunnar Kvamsto,

Helge Drange

Preliminary Studies of Regional Variability in Arctic Cloud Properties *Taneil Uttal*

Using AVHRR Satellite Data to Investigate the Possible Effects of Dimethylsulfide Fluxes from a Coccolithophore Bloom on Regional Cloud Characteristics Over the SE Bering Sea Bernard A. Walter

Development of Bias-Corrected Precipitation Database and Climatology for the Arctic Regions *Daqing Yang, Douglas Kane, David Legates, Barry Goodison*

Monday, 27 October 2003

Parallel Science Session-**Coastal Processes**

(Marina Room)

Topics such as, but not limited to, fate and transport of materials, erosion, and effects on human communities.

Co-chairs: Volker Rachold, Alfred Wegener Institute Steven Solomon, Natural Resources Canada

1:00 pm

Land-Shelf Interactions: An Update on Science Planning for Arctic Near-shore and Coastal Zone Research Lee W. Cooper

1:10 pm Arctic Coastal Dynamics (ACD) - Status Report Volker Rachold

1:20 pm International Polar Year 2007–2008: The Coastal Component Sheldon Drobot, Chris Elfring

1:30 pm **Discussion:** Programs and Overviews

1:45 pm The Role of Sea Ice in Arctic Coastal Dynamics and **Nearshore Processes**

Hajo Eicken, Jerry Brown, Lee W. Cooper, Thomas C. Grenfell, Kenneth M. Hinkel, Andrew Mahoney, James A. Maslanik, Don K. Perovich, Craig Tweedie

1:55 pm

Storm Patterns in the Circumpolar Coastal Regime Derived from Observational Data, 1950–2000 David E. Atkinson, Steven M. Solomon

2:05 pm **Coastal Processes and Climate Change Along the Canadian Beaufort Sea** Steven Solomon, Gavin Manson

2:15 pm **Discussion:** Physical Processes

2:30 pm Break

3:00 pm Missing Organic Carbon in the Coastal Kara Sea: Is **Coastal Erosion a Significant Source?** Rainer M.W. Amon, Benedikt Meon

3:10 pm **Coastal Erosion and Nutrient Balance of the Arctic** Vladimir S. Stolbovoi

3:20 pm Stable Carbon Isotopes in Sediments of The East-Siberian Sea: Connection with the Long-Term Water Mass Transport Igor P. Semiletov, Oleg V. Dudarev, Kyung-Hoon Shin, Nori Tanaka

3:30 pm Coastal Erosion Along the Alaskan Beaufort Sea Coast and Regional Estimates of Carbon Yields Torre Jorgenson, Jerry Brown

3:40 pm Discussion: Biogeochemical Processes

3:55 pm General Discussion

4:30 pm Adjourn to Poster Session

Monday, 27 October 2003

Posters—Coastal Processes

Contributions to Quaternary and Recent History of the Bering Sea Coast of Kamchatka, Russian Far East *Joanne Bourgeois, Tatiana Pinegina, Vera Ponomareva, Veronika Dirksen, Natalia Zaretskaia, Kevin Pedoja*

Toward a Holocene Sediment Budget of the Central Kara Sea Shelf *Klaus Dittmers, Frank Niessen, Rüdiger Stein*

Advection of Carbon on the Western Arctic Shelf: Implications for Benthic-Pelagic Coupling Kenneth H. Dunton

Barrow Alaska: A Focal Point for Ice-Albedo-Transmission Feedback Studies of Arctic Sea Ice Thomas C. Grenfell, Donald K. Perovich, Hajo Eicken

Geological and Geophysical Research into the Impact of Earthquakes on Prehistoric Coastal Occupation: The Mid-Holocene Occupation and Abandonment of the Tanginak Spring Site Elizabeth Mahrt, Bretwood Higman, Joseph MacGregor, Joanne Bourgeois, Ben Fitzhugh

Long-Term Changes in Landfast Ice and Its Contribution to Shelf Freshwater Yanling Yu, Harry L. Stern, Mark Ortmeyer

318

Tuesday, 28 October 2003

Parallel Science Session— Social Feedbacks

(Marina Room)

Co-chairs: Stewart Cohen, University of British Columbia and Environment Canada Matthew Berman, University of Alaska Anchorage 1:30 pm **Introductory Remarks** Stewart Cohen, Matthew Berman

Part One: Projects Researching Adaptations to Climate Variations

1:40 pm Understanding Human and Ecosystem Dynamics in the Arctic: The Imandra Watershed Project (Kola, Russia)

Alexey A. Voinov, Lars Bromley, Tatiana Moiseenko, Vladimir Selin

2:00 pm

The Influence of Environmental Conditions on the Success of Hunting Bowhead Whales Off Barrow, Alaska

Craig R. Nicolson, Craig George, Steve Braund, Harry Brower Jr.

2:20 pm Climate System - Social System Interactions in the Northern Atlantic Lawrence C. Hamilton

2:40 pm Open Discussion: Status of Research on Social Feedbacks

2:50 pm **Break**

Part Two: Panel on Programs Supporting Research on Social Feedbacks

3:00 pm

Detecting Change Through Community-Based Ecological Monitoring: Successful Examples of Systematic Local Knowledge Observation Systems Gary P. Kofinas, Joan Eamer

3:15 pm

Shared Knowledge for Decision-Making on Environment and Health Issues in the Arctic Nancy G. Maynard, Boris S. Yurchak

3:30 pm

Community-Defined Climate Change Impacts and Adaptation Research Needs in the Canadian North *Aynslie E. Ogden, Claire Eamer, Jamal Shirley, Steve Baryluk, Peter Johnson*

3:45 pm ArcticNet: The Integrated Natural/Health/Social Study of the Changing Coastal Canadian Arctic Louis Fortier, Martin Fortier

4:00 pm **Panelist Discussion** *Chair: Stewart Cohen Panellists: Aynslie Ogden, Gary Kofinas, Nancy Maynard, Louis Fortier, Jamal Shirley*

4:15 pm **Open Discussion: Research Programs**

4:30 pm Adjourn to Break

5:00 pm **Return to Plenary**

Tuesday, 28 October 2003

Posters—Social Feedbacks

Adaptation and Sustainability in a Small Arctic Community: Results of an Agent-Based Simulation Model Matthew Berman, Craig Nicolson, Gary Kofinas, Stephanie

Martin Increased Fall Storminess, Threats to Public Infrastructure, and the Effects on Fall Whaling in

Barrow, Alaska Anne M. Jensen, Eugene Brower, J. Craighead George, Robert Suydam

Late Holocene Environmental Change in SW Greenland and the Fate of the Norse Naja Mikkelsen, Antoon Kuijpers

The Continuation of "Contemporary Ideas of Nature and Civilization's Prospects for Countermeasures" Vladimir F. Sevostianov

Arctic Climate Research and Traditional Ecological Knowledge: The Quantitative Aspect of TEK Raphaela Stimmelmayr

Adjustment to Reality - Cases of Detached, Dependent, and Sustained Community Development in Greenland Daniela Tommasini, Rasmus O. Rasmussen

Tuesday, 28 October 2003

Posters—Human/ Environment Interactions Modeling Impacts of Hydrologic and Climatic Change on Humans in the Arctic Lilian Alessa, Daniel White, Larry Hinzman, Peter Schweitzer

The Common Raven (*Corvus corax***) on the North Slope of Alaska: Wildlife Management and the Human Dimension** *Stacia A. Backensto*

Shaking Up the Neighborhood: Historic Perspective on Resilience and Vulnerability in the Gulf of Alaska Jennie N. Deo, Catherine W. Foster, Margaret R. Berger, Ben Fitzhugh

Human Impacts to Fire Regime in Interior Alaska La'ona DeWilde

The Archeology of Glaciers and Snow Patches: A New Research Frontier *E. James Dixon, William F. Manley, Craig M. Lee*

Analyzing the Implications of Climate Change Risks for Human Communities in the Arctic: A Vulnerability-Based Approach James D. Ford, Barry Smit

Tuesday, 28 October 2003

Parallel Science Session— Biological Feedbacks

(Sound Room)

Co-chairs: Joshua Schimel, University of California Santa Barbara Sue Moore, National Oceanic and Atmospheric Administration

1:30 pm Session Introduction: Terrestrial Feedbacks vs. Marine Case Studies Ioshua Schimel

1:40 pm

Potential Arctic Terrestrial Ecosystem Feedbacks to Climate Change: A Consideration of Component Carbon Pool Dynamics

Paul Grogan, Sven Jonasson

2:00 pm

Modeling Modes of Variability in Carbon Exchange Between High Latitude Terrestrial Ecosystems and the Atmosphere: A Synthesis of Progress and Identification of Challenges Anthony D. McGuire, Joy S. Clein, Qianlai Zhuang

2:20 pm Question and Answer / Discussion Period

2:30 pm

A Critical Review of the "Regime Shift/Junk Food" Hypothesis for the Steller Sea Lion Decline Lowell W. Fritz, Sarah Hinckley

2:45 pm Linkages Among Climate, Growth, Competition at Sea, and Production of Sockeye Salmon Populations in Bristol Bay, Alaska, 1955–2000 Jennifer L. Nielsen, Gregory T. Ruggerone

3:00 pm **Break**

3:15 pm Ringed Seals and Changing Snow Cover on Arctic Sea Ice

Brendan P. Kelly, Oriana R. Harding, Mervi Kunnasranta

3:30 pm Increasing Sea Ice in Baffin Bay and Adjacent Waters Threatens Top Marine Predators

Mads Peter Heide-Jørgensen, Kristin L. Laidre

3:45 pm Multi-Decadal Response of a Seabird to the Arctic Oscillation George Divoky

4:00 pm Discussion and Poster Review Sue Moore

5:00 pm **Return to Plenary**

Tuesday, 28 October 2003

Posters—Biological Feedbacks

Climate, Snow, and Hydrology in Tundra Ecystems: Patterns, Processes, Feedbacks, and Scaling Issues *Bob Baxter, Brian Huntley, Richard Harding, Terry V. Callaghan*

Plant and Soil Responses to Neighbor Removal and Fertilization in Acidic Tussock Tundra

Syndonia Bret-Harte, Erica A. Garcia, Vinciane M. Sacré, Joshua R. Whorley, Joanna L Wagner, Suzanne C. Lippert, Terry Chapin

Effects of Canopy Representation on Carbon Balance Simulations at Treeline David M. Cairns

The Effects of Soil Moisture on Carbon Processes in Upland and Lowland Tundra Ecosystems *Faith A. Heinsch, John S. Kimball, Sinkyu Kang, Hyojung Kwon, Walter C. Oechel*

Paleo-Investigations of Climate and Ecosystem Archives (PICEA): Holocene Fire and Vegetation History from Ruppert Lake, Brooks Range, Alaska Philip Higuera, Linda B. Brubaker, Patricia M. Anderson, Feng Sheng Hu, Ben Clegg, Tom Brown, Scott Rupp

Feeding on the Bottom at the Top of the World Katrin B. Iken, Bodil A. Bluhm, Rolf R. Gradinger

Non-invasive, Highly Resolved Observations of Sea Ice Biomass Dynamics: A Link Between Biogeochemistry and Climate Christopher Krembs, Klaus Meiners, Dale Winebrenner

Using Gray Whales to Track Climate Change in the Alaskan Arctic Sue E. Moore, Jacqueline M. Grebmeier

Commander Islands as the Significant Point for Monitoring Some Dangerous Changes in Beringia Ecosystem Vladimir F. Sevostianov

Seasonal and Non-linear Effects of Experimental Climate Change on High-Arctic Ecosystem Carbon Exchange

Heidi Steltzer, Jeff Welker, Paddy Sullivan

The Impact of Snow-up Timing on Arctic Winter Soil Temperatures *Matthew Sturm, Glen E. Liston, Charles Racine*

The Effect of Temperature, Water Content, and Light Intensity and Quality on Nitrogen Fixation in High Arctic Tundra Vegetation Matthias Zielke, Rolf A. Olsen, Bjørn Solheim

Tuesday, 28 October 2003

Parallel Science Session— Physical Feedbacks

(Bay Auditorium)

Co-chairs: Michael Steele, University of Washington Stephen Vavrus, University of Wisconsin 1:30 pm Introduction

1:40 pm The Influence of Cloud Feedbacks on Arctic Climate Change Steve Vavrus

1:50 pm Atmospheric Heat Transport as a Feedback on the Arctic Climate Cecilia M Bitz, Stephen J. Vavrus

2:10 pm **The Role of Surface Albedo Feedback in Climate** *Alex Hall*

2:30 pm

The Ice-Albedo Feedback in a Changing Climate: Albedos from Today and Reflections on Tomorrow Don Perovich

2:50 pm The Ice/Ocean Interface During Summer: Implications for Ice-Albedo Feedback Miles G. McPhee

3:10 pm A Data-Model Comparison Study of the Arctic Ocean's Response to Annular Atmospheric Modes Bruno Tremblay, Robert Newton, Peter Schlosser

3:30 pm **Open Discussion**

4:30 pm Adjourn to Break

5:00 pm **Return to Plenary**

Tuesday, 28 October 2003

Posters—Physical Feedbacks

Using a Spatially Distributed Model to Characterize the Influence of Permafrost on Hydrological Processes

William R. Bolton, Larry D. Hinzman, Scott Peckham, Douglas L. Kane, Kenji Yoshikawa

Observed and Modeled Relationships Among Arctic Climate Variables

Yonghua Chen, James R. Miller, Jennifer A. Francis, Gary L. Russell, Filipe Aires

Fram: A New Basin-Scale Model of Sea Ice Dynamics *Max Coon*

Evaluation of the True Ice Mass in the Arctic Ocean *Nikolay Doronin*

The Role of Sea Ice Mechanics and Deformation in Arctic Climate Change *William D. Hibler III, Erland M. Schulson*

Variability in Simulated Arctic Freshwater Budgets *Marika M. Holland, Joel Finnis*

An Eddy-admitting Global Ice-ocean Simulation *Elizabeth C. Hunke, Mathew Maltrud, Rainer Bleck*

Field Studies on Basin Scale Water Balance on North Slope, Alaska *Danielle C. Kitover, Doug Kane, Rob Gieck, Larry Hinzman*

The Physical and Hydrological Impacts of a Wildfire on an Arctic Tundra Ecosystem, Seward Peninsula, Alaska

Stefan Kooman, Larry D. Hinzman

Laboratory-Based Studies of the Physical and Biological Properties of Sea Ice: A Tool for Understanding Physical Processes and Feedback Mechanisms in the Arctic Bonnie Light, Christopher Krembs

Improving Arctic Snow-Related Features Within Regional Climate Models *Glen E. Liston, Matthew Sturm*

Assimilation of Satellite Ice Concentration Data in a Coupled Ice-Ocean Model for the Arctic Ocean, Using the Ensemble Kalman Filter Julia B. Rosanova

The Ocean-Atmosphere-Sea Ice-Snowpack (OASIS) Project

Paul B. Shepson, Paty Matrai, Leonard A. Barrie, Jan W. Bottenheim

Possible Feedbacks on Arctic Cloud Formation: Can the Arctic Biosphere Affect the Melting of the Ice? *Michael Tjernström, Caroline Leck*

DOE-ARM Science at the North Slope of Alaska Site

Johannes Verlinde, Jerry Harrington, Eugene Clothiaux, Scott Richardson, Chad Bahrmann, Bernie Zak

The Expanded Regional Integrated Monitoring System (E-RIMS) for Pan-Arctic Water System Studies: Project Overview

Charles J. Vörösmarty, Mark Serreze, Michael Steele, Richard B. Lammers, Mark Fahnestock, Steve Frolking, Ernst Linder, Michael Rawlins, Alexander I. Shiklomanov, Richard Armstrong, Christoph Oelke, Tingjun Zhang, Jinlun Zhang, Robie McDonald, Igor A. Shiklomanov, Cort J. Willmott

Exchanges Between the Arctic and Atlantic Oceans in a Global Ice-Ocean Model

Jinlun Zhang, D. Andrew A. Rothrock, Mike Steele

Tuesday, 28 October 2003

Parallel Science Session— Drivers and Causes

(Cove Room)

Co-chairs: James Overland, National Oceanic and Atmospheric Administration Mark Serreze, University of Colorado

1:00 pm

Relationships Between Understanding Unaami and Predicting the Arctic System *Richard E. Moritz*

1:20 pm

Solar-Induced Cyclic Variations of Holocene Climate and Ecosystems in a High-Latitude Region of the North Pacific

Feng Sheng Hu, Darrell Kaufman, Sumiko Yoneji, David Nelson, Aldo Shemesh, Yongsong Huang, Jian Tian, Gerard Bond, Benjamin Clegg, Thomas Brown, Jason Lynch, Andrea Hui

1:40 pm

Stratosphere/Troposphere Coupling and Effects on High-Latitude Climate Mark P. Baldwin

2:00 pm

Arctic Ocean Change: What Changes and What Doesn't (Almost) Greg Holloway

2:20 pm

Break

2:40 pm **Toward a Regional Arctic Climate Model for SEARCH** *Wieslaw Maslowski*

3:00 pm

Arctic Ocean and Sea Ice Changes, Greenhouse Forcing, and the Arctic Oscillation John W. Weatherly

3:20 pm

The Ecology and Paleoecology of Human-Landscape Interactions on the North Pacific and Southern Bering Sea: Investigating the Role of the Aleut as Ecosystem

Engineers

Herbert D.G. Maschner, James W. Jordan, Nancy Huntly, Bruce P. Finney, Katherine L. Reedy-Maschner

3:40 pm Searching for Bellwethers in Changing Arctic Environments: Some Cautionary Notes David W. Norton

4:00 pm Discussion

5:00 pm Return to Plenary

Tuesday, 28 October 2003

Posters—Drivers and Causes

Fresh Water Content Variability in the Arctic Ocean *Sirpa Hakkinen, Andrey Y. Proshutinsky*

Holocene Thermal Maximum in the Western Arctic Darrell Kaufman, PARCS Holocene Thermal Maximum

Preliminary Volume Transports through Nares Strait, Summer 2003 Andreas Muenchow

Changes in the Presence of Mussels (*Mytilus spp.*) and Macroalgae in Arctic Alaska: Re-evaluating Evidence Used to Relate Bivalve Presence to Climate Change. David W. Norton

Velocity Estimates for Ice Drifting in Alaska's Northern Chukchi Sea Flaw Zone During Spring Subsistence Whaling Seasons of 2000 and 2001: Climate Change Implications? David W. Norton, Allison M. Graves

Surface Energy Budget Requirements for Pack Ice Change Attribution During SEARCH Ola P. Persson

A New Sea Ice Model for the Marginal Ice Zone Matthew J. Pruis, Max Coon, Leif Toudal, Ted Maksym, Gad Levy

Monitoring Pan-Arctic Snowmelt Hydrology Using Active Radar

Michael A. Rawlins, Kyle C. McDonald, Richard B. Lammers, Steve Frolking, Mark Fanhstock, Charles J. Vörösmarty

Response of the Pan-Arctic Ice-Ocean Climate to Atmospheric Circulation Regimes

Jia Wang, Bingyi Wu, Meibing Jin, John Walsh, Motoyoshi Ikeda

SEARCH Science Steering Committee (2004/2005)

Peter Schlosser (Chair) Columbia University schlosser@ldeo.columbia.edu

Jennifer Francis Rutgers University francis@imcs.rutgers.edu

Jackie Grebmeier University of Tennessee jgrebmei@utk.edu

Larry Hamilton University of New Hampshire lawrence.hamilton@unh.edu

Konrad A. Hughen Woods Hole Oceanographic Institution khughen@whoi.edu

George Hunt University of California–Irvine glhunt@uci.edu

Dennis Lettenmaier University of Washington dennisl@u.washington.edu

Jim Maslanik University of Colorado james.maslanik@colorado.edu

Dave McGuire University of Alaska Fairbanks ffadm@uaf.edu

James Morison (Past Chair) University of Washington morison@apl.washington.edu

Peter Rhines University of Washington rhines@ocean.washington.edu

Gus Shaver Marine Biological Laboratory gshaver@mbl.edu

Konrad Steffen University of Colorado konrad.steffen@colorado.edu

International Study of Arctic Change (ISAC) Interim Science Planning Group

Leif Anderson Göteborg University, Sweden

Oleg Anisimov State Hydrological Institute, Russia

Terry Callaghan University of Sheffield, U.K.

Torben Christensen Lund University, Sweden

Klaus Dethloff Alfred Wegener Institute, Germany

Louis Fortier Université Laval, Canada

Bjorn Gunnarsson University of Iceland

Seymour Laxon Centre for Polar Observation and Modeling, U.K.

Yuansheng Li Polar Research Institute of China

Rasmus Ole Rasmussen Roskilde University, Denmark

Ursula Schauer Alfred Wegener Institute, Germany

Peter Schlosser Columbia University, U.S.

Michael Tjernström Stockholm University, Sweden

Paul Wassman University of Tromsø, Norway

A

Aagaard, Knut 73 Adam, Jennifer C. 41 Aebly, Frank A. 42 Aires, Filipe 224 Aita, Maki N. 83 Alenius, Pekka 109 Alessa, Lilian 179, 187 Amon, Rainer M.W. 153 Anderson, Pat M. 52, 204 Appleby, Peter G. 66 Arendt, Anthony 22, 43 Armstrong, Richard 35, 237 Atkinson, David E. 154 Auerbach, Nancy 261

B

Babich, Dmitry 165 Backensto, Stacia A. 188 Baer, Lori 264 Bahrmann, Chad 236 Baldwin, Mark P. 241 Bales, Roger C. 140 Balser, Andrew W. 257 Balsom, Arianne 85 Balzter, Heiko 205 Banta, J. Ryan 146 Barber, David G. 117 Barber, Valerie A. 19, 30 Barbour, Phil 147 Barnsley, Mike 205 Barrie, Leonard A. 234 Barry, Roger G. 24, 38, 45, 263 Bartlett, Paul W. 139 Baryluk, Steve 177 Baumgras, Lynne 49 Baxter, Robert 199, 205 Behar, Alberto E. 260 Beilman, David 57 Beilman, David W. 213 Bell, Julianne H. 143 Bengtson, John L. 74 Bengtsson, Lennart 1 Benner, Ron 92 Bentsen, Mats 136 Berezovskaya, Sveta 44 Berg, Edward 30 Berger, Margaret R. 189 Berger, Victor 127

Berman, Matthew xxiv, 180 Beszczynska-Moeller, Agnieszka 86 Bienhoff, Paul 258 Birks, John B. 66 Bitz, Cecilia M. 217 Björk, Göran 233 Black, Jessica 60 Bleck, Rainer 228 Blindheim, Johan 81 Bluhm, Bodil A. 98, 114, 209 Bolton, William R. 223 Bond, Gerard 242 Bond, Nicholas A. 82 Borg, Hans 134 Bottenheim, Jan W. 234 Bourgeois, Joanne 166, 169 Bourtman, Masha V. 126 Braund, Steve 176 Bret-Harte, Syndonia 201 Brock, Terry 267 Bromley, Lars 178 Bromwich, David H. 133 Brooks, Steve 66 Brower, Eugene 183 Brower Jr., Harry 176 Brown, Evelyn D. 87 Brown, Jerry 45, 156, 158 Brown, Thomas A. 52, 242 Brown, Tom 204 Brubaker, Linda B. 52, 204 Buchholtz, Colette A. 28 Budge, Suzanne 114 Bullister, John 81 Burian, J.C. 64 Burkhart, John F. 140 Burn, Douglas M. 88

C

Cairns, David M. 202 Calder, John 141 Callaghan, Terry V. 199 Carmack, Eddy C. 113, 268 Carroll, Michael L. 89 Carsey, Frank D. 260 Challenor, Peter G. 90 Chapin, F. Stuart III 2, 201 Chen, Yonghua 224 Chepurin, Yuri A. 97 Chudinova, Sveta 38 Churnside, James M. 87 Clegg, Benjamin 204, 242 Clein, Joy S. 197 Cline, Donald 266 Clothiaux, Eugene 236 Clow, Gary D. 20, 45 Codispoti, Louis A. 92 Cohen, Stewart xxiv Coll, John 90 Collins, Eric 91 Collins, Richard L. 87 Coon, Max 252 Cooper, Lee W. 85, 92, 108, 121, 154, 156, 181 Corell, Robert W. 3 Couchot, Kimberly 139 Cox, Leif H. 34 Cox, Peter 205 Curry, Judith A. 4, 265

D

Dam, Maria 134 Darbinian, David S. 122 Davis, Robert E. 266 Deming, Jody 91 Denman, Ken 110 Deo, Jennie N. 189 Dethloff, Klaus 14 DeWilde, La'ona 190 Dichtl, Rudolph J. 261 Dickson, Robert 5 DiNardo, Tom 264 Dirksen, Veronika 166 Dittmers, Klaus 126, 130, 167 Divoky, George 193 Dixon, E. James 190 Doronin, Nikolay 226 Douglas, Thomas A. 46 Drange, Helge 136, 148 Drobot, Sheldon 48, 155 Drucker, Robert 102 Dudarev, Oleg V. 160 Duffy, Paul A. 21, 47 Dunton, Kenneth H. 168 Duvall, Mathieu 262 Dyurgerov, Mark B. 93

E

Eamer, Claire 177 Eamer, Joan 174

Echelmeyer, Keith 22, 43 Edwards, P. Ross 146 Eicken, Hajo 120, 156, 168 Ekwurzel, Brenda 116 Elder, Bruce 120 Elfring, Chris 48, 155 Elmore, Elizabeth 62 Eriksson, Patrick 124 Ermold, Wendy 129 Etringer, Andrew J. 38

F

Fahnestock, Jace T. 62 Fahnestock, Mark 35, 237, 253, 263 Fahrbach, Eberhard 86, 268 Falk-Petersen, Stig 89 Falkner, Kelly K. 94 Fetterer, Florence M. 95 Finney, Bruce P. 243 Finnis, Joel 228 Fitzhugh, Ben 169, 189 Fleming, Michael 267 Forbes, Bruce xiii, 23 Ford, James D. 192 Ford, Jesse 134 Forster, Richard R. 49 Fortier, Louis 173 Fortier, Martin 173 Foster, Catherine W. 189 Fowler, Daniel 265 Fowler, George 96 Francis, Jennifer A. 135, 224 Frauenfeld, Oliver W. 24, 38 Frey, Karen 57 Frey, Karen E. 213 Fritz, Lowell W. 194 Fritz, Sherilyn C. 42 Frolking, Steve 35, 237, 253 Furevik, Tore 136, 148 Furgal, Christopher 182

G

Gammelsrød, Tor 120 Garcia, Erica A. 201 Gascard, Jean-Claude 97, 268 Gavrilov, Alexander N. 97 Geirsdottir, Aslaug 60 George, Craig 176, 183 Gerdes, Rüdiger 77 Gibb, Stuart W. 90 Gieck, Rob 229 Gilichinsky, David 24, 38 Gogineni, Prasad 101 Goncharov, Valerii V. 97 Goodison, Barry 151 Gradinger, Rolf R. 98, 114, 209 Graves, Allison M. 250, 270 Grebmeier, Jacqueline M. 75, 85, 92, 99, 108, 121, 211 Grenfell, Thomas C. 120, 156, 168 Grogan, Paul 195 Gultepe, Ismail 142

Η

Hagedorn, Birgit 65, 71 Hakkinen, Sirpa 247 Hall, Alex 218 Hallet, Bernard 65, 71 Hamilton, Lawrence C. 174 Harazono, Yoshinobu 50 Harding, Oriana R. 196 Harding, Richard 199, 205 Harrington, Jerry 236 Harrison, William 22, 34, 43 Hashioka, Taketo 83 Hatakeyama, Kiyoshi 105 Hawley, Robert L. 51 Hegseth, Else Nøst 89 Heide-Jørgensen, Mads Peter 107, 195 Heinsch, Faith A. 203 Henry, Greg H. 25, 62, 63 Heuser, Heather D. 52 Hibler, William D. III 103, 227 Higman, Bretwood 169 Higuera, Philip 204 Hinckley, Sarah 194 Hines, Keith M. 133 Hinkel, Kenneth M. 45, 143, 156 Hinzman, Larry 72, 187, 229, 263 Hinzman, Larry D. 26, 55, 223, 230 Hirche, Hans-Jürgen 76 Hirons, Amy C. 100 Hobbie, John E. 27 Holland, Greg 265 Holland, Marika M. 228 Holloway, Greg 242 Holmes, Robert M. 35, 53, 92 Holt, Benjamin 101, 102

Hop, Haakon 89 Horwath, Jennifer L. 54, 65, 71 Hu, Feng Sheng 204, 242 Huang, Yongsong 242 Hughen, Konrad A. 6, 144 Hugo, Martin A. Montes 87 Hui, Andrea 242 Hunke, Elizabeth C. 228 Hunt, George L. xvii, 82, 103 Huntington, Henry P. 263 Huntley, Brian 199, 205 Huntly, Nancy 243 Hutchings, Jennifer K. 103 Huybers, Peter J. 144

I

Ikeda, Motoyoshi xvii, 254 Iken, Katrin B. 209 Inbau, Cliff 264 Isaac, George A. 142 Itoh, Motoyo 113 Iverson, Sara 114

J

Jay, Chadwick V. 104 Jensen, Anne M. 183 Jin, Meibing 238, 254 Johansson, Milla 109 Johnson, Peter 177 Jonasson, Sven 195 Jones, Vivienne J. 66 Jordan, James W. 243 Jorgenson, Janet C. 28 Jorgenson, Torre 29, 158, 267 Josberger, Edward G. 34 Juday, Glenn P. 19, 30 Juterzenka, Karen von 128

Κ

Kanagaratnam, Pannir 101 Kane, Douglas L. 37, 55, 72, 151, 223, 229 Kang, Sinkyu 203 Karcher, Michael J. 77, 125 Karstensen, Johannes 81 Kaufman, Darrell 242, 248 Kauker, Frank 77 Kelly, Brendan P. 196

Kelly, Vincent 92 Key, Jeff 137 Khatiwala, Samar 116 Kikuchi, Takashi 105 Kimball, John S. 59, 203 Kishi, Michio J. 83 Kitover, Danielle C. 229 Klages, Michael 128 Klein, David R. 56 Klene, Anna E. 143 Kliskey, Andrew 179 Knowles, Ken 95 Koeberle, Cornelia 77 Kofinas, Gary P. 174, 180 Kooman, Stefan 230 Korneev, Oleg Y. 144 Korotaev, Vladislav 165 Kosobokova, Ksenia 76 Kosovich, John 264 Kraus, Matthias 111 Krembs, Christopher 210, 231 Kremenetski, Konstantine V. 57, 213 Krishfield, Richard A. 78 Kuchy, Andrea 62 Kuijpers, Antoon 184 Kunnasranta, Mervi 196 Kunz-Pirrung, Martina 111 Kvamstø, Nils Gunnar 136, 148 Kwok, Ron 102, 106, 107 Kwon, Hyojung 203

L

Ladd, Carol 82 Laidre, Kristin L. 107, 195 Lake, Irene 233 Lalande, Catherine 108 Lammers, Richard B. 35, 56, 237, 253 Launiainen, Jouko 109 Lavoie, Diane 110 Laxon, Seymour 7 Leck, Caroline 235, 269 Lee, Craig M. 190 Lee, Mary 213 Lee, Sang H. 131 Legates, David 151 Lestak, Leanne R. 58 Lettenmaier, Dennis P. 41 Levitan, Mikhail A. 126 Levitus, Sydney 127 Levy, Gad 252

Light, Bonnie 231 Lin, Johnny Wei-Bing 12 Lindeman, David H. 272 Linder, E. 237 Lindsay, Ron 111, 137 Ling, Feng 38 Lingle, Craig 22, 43 Lippert, Suzanne C. 201 List, John 264 Liston, Glen E. 215, 231 Loeng, Harald 79 Los, Sietse 205 Lovick, Joe 103 Lozhkin, Anatoly V. 52 Luckman, Adrian 205 Lynch, Jason 242

Μ

MacDonald, Glen M. 57, 213 Macdonald, Robie 94, 263 MacGregor, Joseph 169 Mahoney, Andrew 101, 156 Mahoney, James R. 7 Mahrt, Elizabeth 169 Maier, Hilmar 64, 70 Maistrova, Valentina V. 145 Makshtas, Alexander P. 145 Maksym, Ted 252 Maltrud, Mathew 228 Manley, William F. 58, 190 Mann, Daniel H. 21, 47 Mano, Masayoshi 50 Manson, Gavin 161 March, Rod S. 34 Markhaseva, Elena 127 Marnela, Marika 124 Marsh, Philip 31 Martin, Seelye 102 Martin, Stephanie 180 Maschner, Herbert D. G. 243 Maslanik, James A. 58, 95, 156, 265 Maslowski, Wieslaw 244 Matishov, Gennady G. 127 Matrai, Paty 234 Matthiessen, Jens 111, 128, 130 Mauritzen, Cecilie 268 Maynard, Nancy G. 175 McCammon, Molly 112 McClelland, James W. 35, 53, 92 McConnell, Joseph R. 51, 140, 146

McDonald, Kyle C. 59, 101, 253, 263, 266 McDonald, Robie 237 McFadden, Joe 12 McGuire, A. David 263 McGuire, Anthony D. 197 McLaughlin, Fiona A. 113 McNamara, James P. 55 McNeave, Chris 261 McPhee, Miles G. 219 McRoy, Peter 114 Meincke, Jens 5 Meiners, Klaus 210 Melling, Humfrey 94 Meon, Benedikt 153 Mikhalevsky, Peter N. 97 Mikkelsen, Naja 184 Miller, Gifford H. 60 Miller, James R. 224 Miyata, Akira 50 Moiseenko, Tatiana 178 Moore, Sue xxvi, 211 Moran, S. B. 108 Mordy, C. W. 82 Morison, James 8, 9, 105, 129 Moritz, Richard E. xix, 245 Motyka, Roman J. 115 Muenchow, Andreas 94, 249 Muir, Derek 134 Murray, Maribeth S. 100

Ν

Napp, Jeffery 103 Nazarova, Larisa E. 66 Nelson, David 242 Nelson, E. 65 Nelson, Frederick E. 45, 143 Neumann, Gregory 32 Newton, Robert 116, 221 Nghiem, Son V. 32, 117 Nickels, Scot 182 Nicolson, Craig R. 176, 180 Nielsen, Jennifer L. 198 Niessen, Frank 130, 167 Nikiforov, Yvgeny G. 73 Nilsson, Johan 233 Nishino, Shigeto 113 Njoku, Eni 59 Noethig, Eva-Maria 128 Nohr, Christian 233

Nolan, Matt 61 Noone, David 13 North, Peter 205 Norton, David W. 245, 249, 250 Nowacki, Gregory 267 Nuttall, Mark 11

0

Oberbauer, Steven F. 62 Oechel, Walter C. 50, 203 Oelke, C. 35 Oelke, Christoph 33, 38, 95, 237 Ogden, Aynslie E. 177 Okey, Thomas A. 118 Olsen, Rolf A. 215 Ortmeyer, Mark 129, 170 Osburn, Christopher 118 Østerhus, Svein 119, 120, 125 Ottersen, Geir 79 Overland, James E. xxxii, 37, 120, 137, 141 Overpeck, Jonathan 11

P

Peckham, Scott 223 Pedoja, Kevin 166 Perovich, Donald K. 32, 117, 120, 156, 168, 220, 263 Persson, Ola P. 251 Peterson, Bruce J. 35, 53, 92, 263 Pichugina, Yelena L. 93 Pinegina, Tatiana 166 Pirtle-Levy, Rebecca 121 Pisarev, Sergey V. 122 Ponomareva, Vera 166 Priamikov, Sergei 268 Prinsenberg, Simon J. 96, 123 Proshutinsky, Andrey 80, 247, 268 Pruis, Matthew J. 252 Pullman, Erik 29 Pundsack, Jonathan 263 Pungowiyi, Caleb 13 Putkonen, Jaakko 63

Q

Quakenbush, Lori T. 124

R

Rachold, Volker xxi, 159 Racine, Charles 68, 215 Ramasami, Vijay 101 Rasmussen, Rasmus O. 185 Rawlins, Michael A. 35, 237, 253 Rayback, Shelly A. 63 Rayner, Nick 109 Raynolds, Martha 64, 70 Reedy-Maschner, Katherine L. 243 Richardson, Scott 236 Richter-Menge, Jacqueline 120, 141 Riget, Frank 134 Rigor, Ignatius 120, 129 Rinke, Annette 14 Robards, Martin D. 179 Rohardt, Gerd 86 Romanovsky, Vladimir 45 Rosanova, Julia B. 232 Rothrock, D. Andrew 14, 239 Rudels, Bert 124, 233 Ruggerone, T. 198 Running, Steven W. 59 Rupp, Scott 21, 47, 204 Russell, Gary L. 224

S

Sacré, Vinciane M. 201 Salby, Murry 15 Sambrotto, Raymond 103 Samelson, Roger M. 147 Sauter, Eberhard 128 Scambos, Ted 95 Schaaf, Jeanne M. 100 Schauer, Ursula 77, 86, 124, 125 Schewe, Ingo 128 Schimel, Joshua xxvi, 71 Schlosser, Peter 81, 116, 221 Schmidt, Gavin A. 15 Schoster, Frank 126 Schulson, Erland M. 227 Schweiger, Axel J. 137 Schweitzer, Peter 187 Selin, Vladimir 178 Semiletov, Igor P. 160 Serbin, Shawn 270 Serreze, Mark C. xxxii, 16, 33, 35, 38, 95, 237 Sevostianov, Vladimir F. 212

Sheffield, Gay 124, 181 Shemesh, Aldo 242 Sheng, Yongwei 57, 213 Shepson, Paul B. 234 Shiklomanov, Alexander I. 35, 56, 237 Shiklomanov, Nikolay I. 65 Shimada, Koji 105, 113, 129 Shin, Kyung-Hoon 160 Shirley, Jamal 177 Shur, Yuri 29 Sletten, Ronald S. 52, 54, 65, 71 Smart, Jeff 258 Smethie, Bill 116 Smit, Barry 192 Smith, Laurence C. 213 Smith, Lawerence 57 Smith, Sharon 45 Smolyar, Igor 127 Solheim, Bjørn 215 Solomon, Steven M. xxi, 154, 161 Solovieva, Nadia 66 Solter-Goss, Diana 146 Soltwedel, Thomas 128 Sorteberg, Asgeir 136, 148 Spencer, Page 267 Spillane, Michael C. 137 Springer, Alan 114 Stabeno, Phyllis J. 82, 103 Starr, Gregory 62 Steele, Michael xxix, 129, 237, 239, 263 Stein, Rüdiger 126, 130, 167 Steinke, Tatjana 126 Steltzer, Heidi 71, 214 Stern, Harry L. 170 Stimmelmayr, Raphaela 185 Stolbovoi, Vladimir S. 162 Storch, Hans von xix, 138 Stroeve, Julienne 95 Sturm, Matthew xiii, 32, 46, 68, 215, 231, 263 Su, Fengge 41 Sullivan, Patrick 67, 71, 214 Suydam, Robert 183 Swift, James H. 73

Т

Tanaka, Nori 160 Tape, Kenneth D. 68

Tatusko, Renee 127 Taylor, Chris 205 Thomas, Chris 205 Tian, Jian 242 Timokhov, Leonid 73 Tjernström, Michael 235, 269 Tommasini, Daniela 185 Toudal, Leif 252 Trabant, Dennis C. 34 Tremblay, Bruno 221 Truffer, Martin 22, 115 Tsimplis, Michael 90 Tweedie, Craig E. 58, 62, 156, 270, 271

U

Ukraintseva, Natalia 134 Uotila, Petteri 109 Urban, Frank E. 20 Uttal, Taneil 141, 149

V

Vaganov, Eugene A. 30 Valentine, Virginia 22, 43 Vavrus, Stephen xxix, 217, 221 Vavrus, Steve 221 Velichko, Andrei A. 57, 213 Verlinde, Johannes 236 Vincent, Warwick F. 118 Voevodskaya, Marianna 272 Voinov, Alexey A. 178 Vörösmarty, Charles J. 17, 35, 56, 237, 253, 263

W

Waddington, Edwin D. 51 Wagner, Joanna L. 201 Walker, Donald (Skip) 64, 69, 70 Walker, Marilyn 62 Wallace, Douglas 81 Walsh, John 47, 254, 263 Walsh, John E. 21 Walter, Bernard A. 150 Wang, Jia 238, 254 Wang, Muyin 37, 137 Wang, Xuanji 137 Wassmann, Paul 108 Watt-Cloutier, Sheila 18

Weatherly, John W. 246 Webb, Robert 263 Webber, Marc A. 88 Webber, Patrick J. 62, 271 Welding, Stacy 264 Welker, Jeffrey M. 62, 67, 71, 214 Wheeler, Shawn 272 White, Daniel 187 Whitledge, Terry E. 131 Whorley, Joshua R. 201 Widell, Karolina 120 Willmott, Cort J. 237 Wilmking, Martin 19 Windsor, Peter 233 Winebrenner, Dale P. 51, 210 Wookey, Philip A. 25 Woolf, David K. 90 Wu, Bingyi 238, 254 Wyatt, Barry 205

Y

Yamanaka, Yasuhiro 83 Yang, Daqing 37, 38, 55, 151 Yang, Jiayan 132 Ye, Baisheng 37 Ye, Hengchun 38 Yoneji, Sumiko 242 Yoshikawa, Kenji 72, 223 Yu, Yanling 170 Yueh, Simon 266 Yurchak, Boris S. 175

Ζ

Zak, Bernie 236 Zaks, David 270 Zaretskaia, Natalia 166 Zhang, Jinlun 111, 137, 237, 239 Zhang, Tingjun 24, 33, 35, 38, 237 Zhuang, Qianlai 197 Zielke, Matthias 215 Zirnheld, Sandra 22, 43 Zuyev, Aleksey 127 Zweng, Melissa 132